

Local Traffic Committee Business Paper

Committee Meeting 4 May 2021

Microsoft Teams



LOCAL TRAFFIC COMMITTEE 04 May 2021

Dear Sir/Madam

You are advised that the next Local Traffic Committee is scheduled for 4 May 2021, commencing at 9:30am at Microsoft Teams.

Local Traffic Committee members are issued with a full set of business papers of proposed items with supportive information where required. Site inspections are recommended to help minimize the Committee's business and improve member's understanding of the issues reported in this Agenda.

Should you require and further information prior to the meeting please contact Council's Traffic Team on 4654 7777.

Your sincerely

Sandra Kubecka DIRECTOR COMMUNITY ASSETS

Background

Transport for NSW (TfNSW) is legislated as the Authority responsible for the control of traffic on all NSW Roads. In order to deal with the large number and range of traffic related matters, TfNSW has delegated certain aspects of the control of traffic on local roads to Council (under the Transport Administration Act 1988). To exercise this delegation, Councils must establish a Local Traffic Committee (LTC) and obtain the advice of the TfNSW and NSW Police.

Role of the Committee

The LTC is primarily a technical review and advisory committee which considers the technical merits of proposals and ensures that current technical guidelines are considered. It provides recommendations to Council on traffic and parking control matters and the provision of traffic control facilities and prescribed traffic control devices for which Council has delegated authority. The Committee also advises on traffic matters arising from development applications (regulatory signage and line marking only), special events and road safety issues.

Committee Delegations

The LTC has no decision-making powers. Council must refer all traffic related matters to the Local Traffic Committee prior to exercising its delegated functions. Matters related to State Roads or functions that have not been delegated to Council must be referred directly to the TfNSW or relevant organisation.

The Committee provides recommendations to Council. Council is not bound by the advice of its LTC. Council can choose not to proceed with a recommendation of the Local Traffic Committee by not endorsing it at a Council Meeting where the minutes are presented.

Should Council wish to act contrary to the advice of the Committee or if that advice is not supported unanimously by the Committee members, Council must write to both the TfNSW and NSW Police, who may then choose to appeal to the Regional Traffic Committee within 14 days.

Committee Membership

The LTC is made up of four formal voting members. The members are as follows:

- one representative of Council as nominated by Council;
- one representative of the NSW Police from each Local Area Command (LAC) within the LGA;
- one representative from the TfNSW; and
- the local State Member(s) of Parliament (MP) or their nominee.

Where the Council area is represented by more than one MP or covered by more than one Police LAC, representatives are only permitted to vote on matters within their electorate or LAC.

The role of the four voting members is to:

- review the information provided to the committee.
- advise whether or not the technical justification of facilities meet the relevant guidelines and standards (facilities include lines, signs and devices).
- ensure that the recommendations conform to the matters being referred to and should be recommended for Council to endorse.

In relation to this:

- I. The council representatives and Local Members of Parliament (or representative) typically consider the interests of Council and its constituents. Both representatives on the Committee provide valued local knowledge.
- II. The Transport for NSW (TfNSW) representative provides advice on compliance of the matters with regards to various standards and guidelines.
- III. The NSW Police representative provides input on implications for the road network, particularly where a proposal may affect road safety.

The Committee may also have additional informal (non-voting) advisors. These may include:

- Council Officers
- Chamber of Commerce representatives
- Bus Operator representatives
- Other representatives as determined from time to time.

The informal advisors are not required to attend every LTC meeting. Their attendance is only necessary when items appear on the Agenda which affect their area of expertise or responsibility. The informal advisors are not entitled to a vote.

Please note there is no public gallery for these meetings.

LTC Business Paper

Council is responsible for preparing an LTC agenda and circulates to all formal members and informal advisors of the committee approximately one week prior to the meeting. This will allow members to fully consider the issues and determine their response on each item.

Council encourages each member of the LTC to undertake a site visit prior to considering any proposal. Site visits may be undertaken individually or organised with Council's Traffic Engineer(s).

COMMON ABBREVIATIONS

BCA	Building Code of Australia
CC	Construction Certificate
CLEP	Camden Local Environmental Plan
CP	Contributions Plan
CRSO	Community and Road Safety Officer
DA	Development Application
DCP	Development Control Plan
DPIE	Department of Planning, Industry & Environment
EEP	Enhanced Enforcement Programs
EIS	Environmental Impact Statement
EP&A Act	Environmental Planning & Assessment Act
GLS	Graduated Licensing Scheme
LEP	Local Environmental Plan
LAP	Local Approvals Policy
LBR	Log Book Run
LGA	Local Government Area
LTC	Local Traffic Committee
PAMP	Pedestrian Access and Mobility Plan
SEPP	State Environmental Planning Policy
SETMP	Special Event Transport Management Plan
SRA	State Rail Authority "Rail Corp"
SREP	Sydney Regional Environmental Plan
SSP	School Safety Program
TCP	Traffic Control Plan
TIA	Traffic Impact Assessment
TMP	Traffic Management Plan
TfNSW	Transport for New South Wales, also commonly referred to as the
	NSW Department of Transport
VPA	Voluntary Planning Agreement



ORDER OF BUSINESS - LOCAL TRAFFIC COMMITTEE

Acknowledgement of Country

I would like to acknowledge the traditional custodians of this land on which we meet and pay our respects to elders both past and present.

Present Apologies

Confirm and adopt Minutes of the Local Traffic Committee Meeting held 6 April 2021

Local Traffic Committee Tuesday 4 May 2021

SIGNS, LINES & DEVICES

LTC02	Spring Hill Circle, Currans Hill - Speed Cushions	6		
LTC03	Astley Road, Catherine Field - Give Way Treatment At The Intersection With Gibbs Crescent10	0		
LTC04	Heath Road, Leppington - Give Way Treatment At Eastwood Road13	3		
LTC05	Lillywhite Circuit / Statton Road, Oran Park - Centrelines	6		
LTC06	Raby Road, Gledswood Hills - No U-Turn At Lakeside Golf Club Access Road	9		
LTC07	Cobbitty Road, Cobbitty - Timed Bus Zones	1		
LTC08	Jane Court, Narellan Vale - Parking Restrictions In Turning Head	4		
LTC09	Jamboree Avenue, Leppington - Give Way Controls At Intersections With Palavar Street, Konara Street And Mindara Street27	7		
LTC10	Smeaton Grange Road, Smeaton Grange - Parking Restrictions At Orielton Road	1		
LTC11	River Road And Purcell Street, Elderslie - Double Centreline	4		
LTC12	Holborn Circuit, Gregory Hills - No Stopping Restrictions	7		
OTHER MATTERS				
LTC13	Local Behavioural Programs40	C		
PERMANENT ITEMS				
LTC14	Permanent Items	4		
ELECTRONIC MEETING ITEMS				
LTC15	Mitchell Street & Cawdor Road Closure - Anzac Day 2021 - Special Event Transport Management Plan46	6		



LTC16	421C The Northern Road, Cobbitty - Oxley Ridge - Signage, Linemarking And Devices	.77
LTC17	13 Lady Josephine Grange, Gledswood Hills - Display Village - Signage, Linemarking And Devices	. 85
LTC18	50D & 50E Raby Road, Gledswood Hills - Signage, Linemarking And Devices	. 97
LTC19	Bangor Terrace, Cobbitty - Arcadian Hills, Stage 8 - Signage, Linemarking And Devices	103
LTC20	Civic Way, Oran Park - Signage, Linemarking And Devices	105
LTC21	Porrende Street, Narellan - Temporary No Stopping Restrictions	111

BUSINESS WITHOUT NOTICE

DATE OF NEXT LOCAL TRAFFIC COMMITTEE MEETING - TUESDAY 1 JUNE 2021



LTC01

SUBJECT:BUSINESS ARISING FROM THE COMMITTEE'S LAST REPORTFROM:Director Community AssetsTRIM #:21/132726

The Local Traffic Committee report dated 2 February 2021 was presented to the Council meeting on 13 April 2021. Council adopted the Local Traffic Committee's recommendations without amendment.

RECOMMENDED

That the adoption by Council of the Committee's recommendations dated 2 February 2021 be noted.



LTC02

SUBJECT:SPRING HILL CIRCLE, CURRANS HILL - SPEED CUSHIONSFROM:Director Community AssetsTRIM #:21/89315

PURPOSE OF REPORT

To seek Local Traffic Committee concurrence for the installation of speed cushions along Spring Hill Circle, Currans Hill, between Glenfield Drive and Farmhouse Place.

BACKGROUND

To address resident concerns related to speeding on Spring Hill Circle, speed cushions are proposed to reduce speeds in the vicinity of the existing bridge.

MAIN REPORT

Spring Hill Circle, Currans Hill, has a humpback bridge situated between Glenfield Drive and Farmhouse Place. There is a footpath along the northern side and pedestrian kerb ramps 15 metres west of the bridge near the intersection with Glenfield Drive which are not clearly visible from the east side of the bridge. Advisory 25km/h and 'slowpoint' signage is in place due to the pronounced changes in grades.

A traffic survey was undertaken in November 2020 showing the 85th percentile speed to be 46km/h.

Speed cushions are considered an appropriate solution to encourage motorists to slow down and travel at the advisory speed limit. This section of Spring Hill Circle is not a current bus route however wider vehicles would be able to straddle the cushions. Speed hump warning signage and advanced warning signage would be installed together with hump markings in accordance with Australian Standard AS 1742.13. A similar treatment has been installed elsewhere on Spring Hill Circle.

Consultation has been undertaken with affected owners and occupiers in the vicinity, also advising of the potential noise implications. One response was received in support and requested additional humps be considered on other roads within Currans Hill.

FINANCIAL AND ASSET MANAGEMENT IMPLICATIONS

It is proposed that the installation cost be funded from Council's Minor Traffic Facilities budget for the 2021/22 financial year.

CONCLUSION

It is considered that the speed cushions would cater for improved pedestrian and motorist safety at the bridge in Spring Hill Circle and it is recommended that the committee support these facilities.




The Local Traffic Committee recommends that Council approve in Spring Hill Circle, Currans Hill, between Glenfield Drive and Farmhouse Place, two sets of speed cushions with associated signage (w3-4 and w5-10).

ATTACHMENTS

- 1. Attachment 1 Location
- 2. Attachment 2 Plan

LTC02



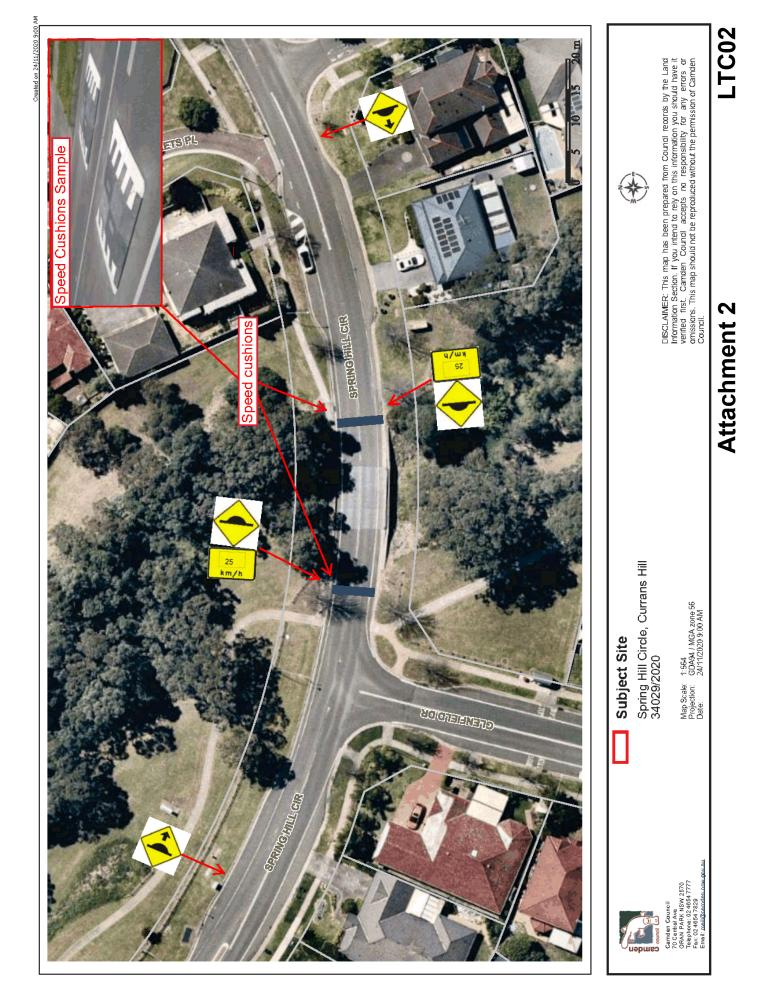


ORAN PARK NSW 2570 ORAN PARK NSW 2570 Telephone: 02 4654 7777 Fax: 02 4654 7829 Email: mail@camden.nsw.pov.au Subject Site Spring Hill Circle, Currans Hill

Map Scale: 1:2257 Projection: GDA94 / MGA zone 56 Date: 18/03/2021 11:46 AM

DISCLAIMER: This map has been prepared from Council records by the Land Information Section. If you intend to rely on this information you should have it verified first, Camden Council accepts no responsibility for any errors or omissions. This map should not be reproduced without the permission of Camden Council.







LTC03

SUBJECT: ASTLEY ROAD, CATHERINE FIELD - GIVE WAY TREATMENT AT THE INTERSECTION WITH GIBBS CRESCENT

FROM:Director Community AssetsTRIM #:21/97526

PURPOSE OF REPORT

To seek Local Traffic Committee concurrence for the installation of a Give Way treatment at Astley Road, Catherine Field, at the intersection with Gibbs Crescent / Wilhelm Parade.

BACKGROUND

Concern has been raised regarding traffic safety at a four-way intersection on Astley Road that does not have priority treatment. To address this, Give Way signage and linemarking is proposed.

MAIN REPORT

Astley Road, Gibbs Crescent and Wilhelm Parade are all 7.2 metre-wide local roads with a default speed limit of 50km/h. Gibbs Crescent and Wilhelm Parade narrow at the four-way intersection with Astley Road indicating Astley Road as the primary access. Give Way lines and signage are therefore proposed for Gibbs Crescent and Wilhelm Parade (**See Attachment 1**).

FINANCIAL AND ASSET MANAGEMENT IMPLICATIONS

The estimated cost of the recommended signage and line marking is \$1,000. It is proposed that the cost be funded from the TfNSW Block Grant (Traffic Facilities Component) for the 2021/22 financial year.

CONCLUSION

An assessment has indicated that priority controls are needed at the intersection of Astley Road with Gibbs Crescent and Wilhelm Parade, Catherine Field. Give Way signage and markings are recommended.


RECOMMENDED

The Local Traffic Committee recommends that Council approves in Astley Road, Catherine Field, Give Way signs (R1-2) and associated line marking (TB & TB1) at the intersection with Gibbs Crescent and Wilhelm Parade.



ATTACHMENTS

1. Attachment 1 - Astley Road Give Way





LTC04

SUBJECT:HEATH ROAD, LEPPINGTON - GIVE WAY TREATMENT AT
EASTWOOD ROADFROM:Director Community Assets

TRIM #: 21/97868

PURPOSE OF REPORT

To seek Local Traffic Committee concurrence for the installation of a Give Way sign and line marking at Heath Road, Leppington, at the intersection with Eastwood Road.

BACKGROUND

Concern has been raised regarding traffic safety at the intersection of Heath Road at the intersection with Eastwood Road. To address this, Give Way signage and line marking is proposed.

MAIN REPORT

Heath Road and Eastwood Road are rural roads in Leppington with 70km/h speeds limits, recently reduced from 80km/h. There is a slight rise on Heath Road on the approach which partially obscures the intersection. The area on the north side of Heath Road has be rezoned for residential development as Leppington Precinct Stage 1. Subdivision is already occurring leading to additional traffic in the area. Heath Road is identified in the development contribution plan for future urban upgrade.

There have been two relatively recent recorded crashes where people have failed to give way. Barrier boards are in place opposite the intersection. Council is installing a warning sign on the approach to the intersection. In addition, on the advice of Police, Give Way signage and line marking is proposed to further advise drivers (see **Attachment 1**).

There are no residences in the immediate vicinity of the intersection.

FINANCIAL AND ASSET MANAGEMENT IMPLICATIONS

The estimated cost of the recommended signage and line marking is \$500. It is proposed that the cost be funded from the TfNSW Block Grant (Traffic Facilities Component) for the 2021/22 financial year.

CONCLUSION

Following concerns raised regarding traffic safety at the intersection of Heath Road with Eastwood Road, it is recommended that a Give Way sign age and line marking be installed.




RECOMMENDED

The Local Traffic Committee recommends that Council approves in Heath Road, Leppington, a Give Way sign (R1-2) and associated line marking (TB & TB1) at the intersection with Eastwood Road.

ATTACHMENTS

1. Attachment 1 - Heath Road Give Way





LTC05

SUBJECT:LILLYWHITECIRCUIT/STATTONROAD,ORANPARK-CENTRELINESFROM:Director Community AssetsTRIM #:21/98058

PURPOSE OF REPORT

To seek Local Traffic Committee concurrence for the installation of double barrier lines around bends on Lillywhite Circuit and Stratton Road, Oran Park.

BACKGROUND

Concerns have been raised regarding speeding around curves in Lillywhite Circuit and Stratton Road creating road safety hazard. To address this issue, Centreline marking is proposed.

MAIN REPORT

Lillywhite Circuit and Stratton Road are local roads with sections running in parallel with Oran Park Drive, at 7.6 metres in width. Due to the narrow nature of the roads, double barrier lines 20 metres in length are recommended around the 90-degree bends in the roads. This is to assist in managing traffic and ensure lines of sight are maintained (**See Attachment 1**). The double barrier lines will legally restrict parking along the adjacent kerb line due to the width of the roadway.

There are currently no adjacent properties at these locations.

FINANCIAL AND ASSET MANAGEMENT IMPLICATIONS

It is proposed that the cost of the installation be funded from the TfNSW Block Grant (Local Traffic Facilities component) for the 2021/22 financial year at an approximate cost of \$500.

CONCLUSION

Concern has been raised regarding motorists speeding on curves in Lillywhite Circuit and Stratton Road, creating road safety concerns, and it is recommended that the Committee supports double barrier lines to address the issue.

RECOMMENDED


The Local Traffic Committee recommends that Council approves in Lillywhite Circuit and Stratton Road, Oran Park, 20 metres of double barrier (BB) lines around the curves at the southern and northern ends, respectively.

ATTACHMENTS



1. Attachment 1 - Lillywhite Circuit Stratton Road Centrelines

LTC05







Camden Council 70 Central Ave ORAN PARK NSW 2570 Telephone: 02 4654 7777 Fax: 02 4654 7829 Emsil: <u>mail@camden.nsw.dov.au</u> Subject Site

Lillywhite Circuit / Stratton Road - Centrelines

 Map Scale:
 1:1000

 Projection:
 GDA94 / MGA zone 56

 Date:
 21/04/2021 2:43 PM

DISCLAIMER: This map has been prepared from Council records by the Land Information Section. If you intend to rely on this information you should have it verified first. Camden Council accepts no responsibility for any errors or omissions. This map should not be reproduced without the permission of Camden Council.



LTC06

SUBJECT: RABY ROAD, GLEDSWOOD HILLS - NO U-TURN AT LAKESIDE GOLF CLUB ACCESS ROAD

FROM:Director Community AssetsTRIM #:21/100482

PURPOSE OF REPORT

To seek Local Traffic Committee Concurrence for a No U-turn sign on Raby Road at Lakeside Golf Club.

BACKGROUND

U-turning is occurring on Raby Road at the Lakeside Golf Club access which is causing a safety concern. A No U-turn sign is proposed.

MAIN REPORT

Raby Road is a dual-carriageway sub-arterial road. Vehicles have been observed exiting the Emerald Hills commercial precinct and u-turning at the Lakeside Golf Club access. A No U-turn sign is proposed to deter this activity (see **Attachment 1**).

FINANCIAL AND ASSET MANAGEMENT IMPLICATIONS

It is proposed that the cost of the installation be funded from the TfNSW Block Grant (Traffic Facilities Component) for the 2020/21 financial year at an approximate cost of \$300.

CONCLUSION

Concern has been raised about u-turning in Raby Road and a No U-turn sign is recommended to address the issue.


RECOMMENDED

The Local Traffic Committee recommends that Council approves in Raby Road, Gledswood Hills, a No U-turn sign (R2-5n) at the intersection with the Lakeside Golf Club access road.

ATTACHMENTS

1. Attachment 1 - Raby Road

Attachment 1





LTC07

SUBJECT:COBBITTY ROAD, COBBITTY - TIMED BUS ZONESFROM:Director Community AssetsTRIM #:21/118292

PURPOSE OF REPORT

To seek Local Traffic Committee concurrence for implementing timed bus zones along Cobbitty Road in the vicinity of Cobbitty Public School.

BACKGROUND

Cobbitty Public School has expressed concern regarding compromised safety associated with the existing off-street bus facility and has concurred that buses be accommodated on-street to alleviate the potential of conflict on the school site.

MAIN REPORT

Cobbitty Public School is located along Cobbitty Road. The school currently accommodates school buses in an off street turning area that is also utilised by cars. Due to safety concerns about the conflict between buses, cars and pedestrians, the school in consultation with Council has concurred to an alternative arrangement with on-street Bus Zones. In November 2020 the Local Traffic Committee supported an upgrade the existing the pedestrian crossing, along the school frontage, to a hybrid crossing.

Timed Bus Zones (8am-9:30am, 2:30pm-4pm School Days) are therefore proposed on both sides of Cobbitty Road, at the school frontage, on the departure sides of the crossing.

On the school (southern) side, the school has requested for the Bus Zone to be on the approach to the crossing rather than the departure to better align with their internal arrangements. However, this would impede visibility of the crossing. Council is therefore progressing a separate project to indent the kerb and relocate the Bus Zone, minimising the impact on the crossing. A design will be undertaken and the plan presented to the Committee at a future meeting.

Consultation was also undertaken with residents impacted by the timed bus zone on the northern side of Cobbitty Road. No responses were received.

FINANCIAL AND ASSET MANAGEMENT IMPLICATIONS

It is proposed that the cost of the signage installation be funded from the TfNSW Block Grant (Traffic Facilities Component) for the 2021/22 financial year at an approximate cost of \$1,200.



CONCLUSION

Concern has been raised regarding the existing off-street bus facility resulting in compromised student safety, it is proposed to implement on-street bus zones to alleviate the concerns.

RECOMMENDED

The Local Traffic Committee recommends that Council approves in Cobbitty Road, Cobbitty, adjacent to Cobbitty Public School:

- i. A timed Bus Zone (8am-9:30am, 2:30pm-4pm school days) on the northern side, for 15 metres east of the hybrid crossing; and
- ii. A timed Bus Zone (8am-9:30am, 2:30pm-4pm school days) on the southern side, for 19 metres west of the hybrid crossing.

ATTACHMENTS

1. Attachment 1 - Plan





LTC08

SUBJECT: JANE COURT, NARELLAN VALE - PARKING RESTRICTIONS IN TURNING HEAD

FROM:Director Community AssetsTRIM #:21/118913

PURPOSE OF REPORT

To seek Local Traffic Committee concurrence for the installation of No Parking restrictions on the turning head within Jane Court, Narellan Vale.

BACKGROUND

Resident has raised concern regarding the inability to exit the residential driveway when vehicles are parked within the turning head.

MAIN REPORT

Jane Court is a cul-de-sac road in Narellan Vale which provides access to the local residences. The western section of Jane Court has two turning heads, one on the northern end and one on the southern end. Council has installed advisory signs requesting motorists not to park within the turning head. Council has received correspondence requesting regulatory signs be implemented particularly at the northern end due to parked vehicles impacting on the ability of vehicles to manoeuvre from the adjacent property.

It is proposed that No parking restrictions (R5-40 signage) are implemented as shown in **Attachment 1**.

The adjacent residents have been consulted. One response was received opposing the restriction noting that they felt the measures to be excessive.

FINANCIAL AND ASSET MANAGEMENT IMPLICATIONS

The proposed signage is estimated to cost \$600. It is proposed that the cost be funded from the TfNSW Block Grant (Traffic Facilities Component) for the 2021/22 financial year.

CONCLUSION

Concerns have been raised regarding the inability of a resident to manoeuvre from the driveway when a vehicle is parked in the turning head and it is proposed that regulatory No Parking restrictions are implemented.




RECOMMENDED

The Local Traffic Committee recommends that Council approves in Jane Court, Narellan Vale, No Parking restrictions (R5-40 signage) at the northern turning head.

ATTACHMENTS

1. Attachment 1

Attachment 1





Camden Council 70 Central Ave ORAN PARK NSW 2570 Telephone: 02 4654 7777 Fax: 02 4654 7829 Emsil: <u>mail@camden.nsw.gov.at</u> Subject Site Jane Court, Narellan Vale 6409/2021

Map Scale: 1:282 Projection: GDA94 / MGA zone 56 Date: 5/03/2021 2:03 PM

DISCLAIMER: This map has been prepared from Council records by the Land Information Section. If you intend to rely on this information you should have it verified first. Camden Council accepts no responsibility for any errors or omissions. This map should not be reproduced without the permission of Camden Council.



LTC09

SUBJECT: JAMBOREE AVENUE, LEPPINGTON - GIVE WAY CONTROLS AT INTERSECTIONS WITH PALAVAR STREET, KONARA STREET AND MINDARA STREET

FROM:Director Community AssetsTRIM #:21/119131

PURPOSE OF REPORT

To seek Local Traffic Committee concurrence for the installation of Give Way treatments at Palavar Street, Konara Street and Mindara Street, Leppington at the intersections with Jamboree Avenue.

BACKGROUND

Concern has been raised regarding safety at the intersections of Palavar Street, Konara Street and Mindara Street with Jamboree Avenue.

MAIN REPORT

Palavar Street, Konara Street and Mindara Street are local roads with default speed limits of 50km/h.

Kinara Street forms a leg in a 4-leg intersection whilst Palavar Street and Mindara Street form a T-intersection with Jamboree Avenue. Council received correspondence advising that safety at these intersections is compromised particularly in evenings when kerbside parking is occupied. Inspections identified that motorists were not approaching the intersection close enough to have a clear view of oncoming vehicles but rather standing back away from the intersection. It is therefore proposed to implement Give Way treatments in order to provide motorists with a guide on where to wait at the intersection.

Owners and occupiers in the vicinity of the proposal have been consulted. No responses were received.

FINANCIAL AND ASSET MANAGEMENT IMPLICATIONS

It is proposed that the signage and line marking be funded from the TfNSW Block Grant (Traffic Facilities Component) for the 2021/22 financial year at an approximate cost of \$3,000.

CONCLUSION

Concern has been raised regarding sightlines at the intersections of Palavar Street, Konara Street and Mindara Street with Jamboree Avenue and it is proposed to implement Give Way treatments to address the issue.



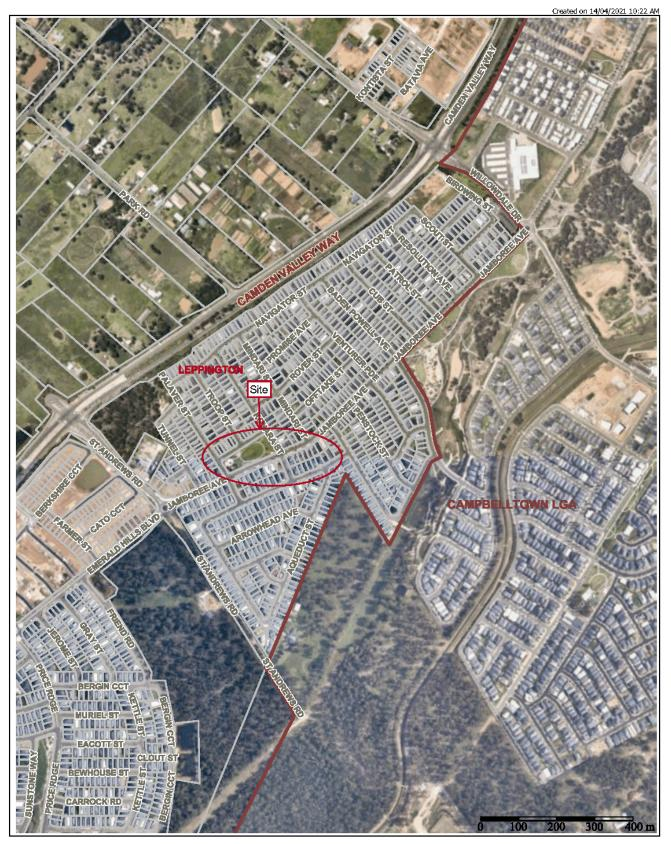
RECOMMENDED

The Local Traffic Committee recommends that Council approves give way controls at the intersections of Palaver Street, Konara Street and Mindara Street with Jamboree Avenue, Leppington.

- i. Give Way treatments (R1-2 signage and TB and TB1 Line marking); and
- ii. Double barrier (BB) centrelines for 10 metres on the side roads.

ATTACHMENTS

- 1. Attachment 1 Location
- 2. Attachment 2 Plan



LTC09



Camden Council 70 Central Ave 0 RAN PARK NSW 2570 Telephone: 02 4654 7777 Fax: 02 4654 7829 Emsil: <u>mail@camden.nsw.gov.au</u>



 Map Scale:
 1:9028

 Projection:
 GDA94 / MGA zone 56

 Date:
 14/04/2021 10:22 AM



DISCLAIMER: This map has been prepared from Council records by the Land Information Section. If you intend to rely on this information you should have it verified first. Camden Council accepts no responsibility for any errors or omissions. This map should not be reproduced without the permission of Camden Council.



This is the report submitted to the Local Traffic Committee held on 4 May 2021 - Page 30



LTC10

SUBJECT: SMEATON GRANGE ROAD, SMEATON GRANGE - PARKING RESTRICTIONS AT ORIELTON ROAD

FROM:Director Community AssetsTRIM #:21/132791

PURPOSE OF REPORT

To seek Local Traffic Committee concurrence for the installation of No Stopping restrictions and No Parking restrictions for heavy vehicles at the intersection of Smeaton Grange Road with Orielton Road.

BACKGROUND

Concern has been raised regarding heavy vehicles parking close to the intersection, restricting sightlines at the intersection. Formal restrictions are proposed to address this.

MAIN REPORT

Smeaton Grange Road and Orielton Road are both industrial roads and are just under 13 metres wide. Smeaton Grange Road is signposted at 60km/h and full-time heavy vehicle parking is permitted on the southern side between Camden Valley Way and Anzac Avenue. Orielton Road has a default speed limit of 50km/h.

A number of complaints have been received regarding poor intersection visibilities when exiting Orielton Road onto Smeaton Grange Road as heavy vehicles are often parked on Smeaton Grange Road near the intersection. There have been a number of reported near misses.

In order to address the concerns raised, it is proposed to implement to reinforce 10 meters statutory No Stopping at all approaches to the intersection and additional 30 meters of No Parking " Motor Vehicles under 4.5T GVM excepted" on Smeaton Grange Road either side of the intersection (**Attachment 1**).

Consultation was undertaken with adjacent owners and occupants regarding the proposal. Two responses were received in support of the proposal. One respondent suggested that heavy vehicle parking restrictions should be extended on the other side of Smeaton Grange Road to assist with traffic flows at the intersection. Another respondent suggested that no stopping restrictions should be installed instead of just parking restrictions for heavy vehicles as intersection visibilities are significantly reduced if any vehicle is parked at the intersection.

Council's comment

Site assessments have indicated that line of sight for vehicles seeking to exit Orielton Road on to Smeaton Grange Road will be obstructed if heavy vehicles are parked within 30 meters of the intersection. The proposed 10 meters statutory no stopping plus



an additional 30 meters of no heavy vehicle parking zone at the intersection will greatly improve sightlines at this location and are considered a suitable compromise.

FINANCIAL AND ASSET MANAGEMENT IMPLICATIONS

It is proposed that the cost of the signage be funded from the TfNSW Block Grant (Traffic Facilities Component) for the 2021/22 financial year at an approximate cost of \$1,800.

CONCLUSION

Following concern about heavy vehicles being parked close to the intersection of Smeaton Grange Road and Orielton Road, limiting intersection visibilities and creating road safety concerns, it is recommended the Committee supports the proposed parking restrictions.

RECOMMENDED

The Local Traffic Committee recommends that Council approves in Smeaton Grange Road, Smeaton Grange:

- i. 10 metres of No Stopping (R5-400 signage) on both corners of the intersection with Orielton Road, and
- ii. 30 metres of No Parking "Motor vehicles under 4.5T GVM excepted" (R5-41-3 signage) on either side of Orielton Road.

ATTACHMENTS

1. Attachment 1 - Smeaton Grange Road







LOCAL TRAFFIC COMMITTEE

LTC11

SUBJECT: RIVER ROAD AND PURCELL STREET, ELDERSLIE - DOUBLE CENTRELINE FROM: Director Community Assets

TRIM #: 21/135703

PURPOSE OF REPORT

To seek Local Traffic Committee concurrence for the installation of centrelines in River Road and Purcell Street, Elderslie.

BACKGROUND

Concern has been raised regarding motorists not maintaining their lane and compromising safety when manoeuvring between River Road and Purcell Street. Double barrier centrelines are proposed to help address the issue.

MAIN REPORT

River Road intersects with Purcell Street at a priority control where the western section of River Road forms a no through road and a give way control where it intersects with Purcell Street.

Residents have reported concern regarding motorists not maintaining their lane when traveling between Purcell Street and River Road compromising safety of oncoming vehicles. It is proposed to install 10 metres of double barrier (BB) lines at the intersection.

Consultation was undertaken with adjacent owners and occupants regarding the proposed line marking. One response was received in support of the proposal.

FINANCIAL AND ASSET MANAGEMENT IMPLICATIONS

It is proposed that the cost of the installation be funded from the TfNSW Block Grant (Traffic Facilities Component) for the 2021/22 financial year at an approximate cost of \$600.

CONCLUSION

Concern was raised about vehicles not maintaining their lane and it is recommended that double centre barrier (BB) lines be supported to address the issue.



RECOMMENDED


The Local Traffic Committee recommends that Council approves in River Road and Purcell Street, Elderslie, 10 metres of double barrier BB lines around the intersection.

ATTACHMENTS

1. Plan

Attachment 1

LTC11





Camden Council 70 Central Ave ORAN PARK NSW 2570 Telephone: 02 4654 7777 Fax: 02 4654 7829 Emsil: <u>mail@camden.nsw.gov.a</u>; Subject Site

River Road, Elderslie

 Map Scale:
 1:282

 Projection:
 GDA94 / MGA zone 56

 Date:
 22/12/2020 2:33 PM

N S

DISCLAIMER: This map has been prepared from Council records by the Land Information Section. If you intend to rely on this information you should have it verified first. Camden Council accepts no responsibility for any errors or omissions. This map should not be reproduced without the permission of Camden Council.



LOCAL TRAFFIC COMMITTEE

LTC12

SUBJECT:HOLBORNCIRCUIT,GREGORYHILLS-NOSTOPPINGRESTRICTIONSFROM:Director Community AssetsTRIM #:21/136105

PURPOSE OF REPORT

To seek Local Traffic Committee concurrence for the installation of No Stopping restrictions along Holborn Circuit, Gregory Hills.

BACKGROUND

Concern has been raised regarding sightlines being compromised at the pedestrian ramps when vehicles are parked adjacent.

MAIN REPORT

Holborn Circuit has unrestricted parking and is utilized by various vehicles seeking to access the surrounding businesses. Council has received correspondence outlining concerns related to sightlines and vehicles parked in a manner which obstructs access to the pedestrian ramps linking the eastern side to the western side.

It is proposed to install 13 metres No Stopping (R5-400) on the eastern side and 11 metres No Stopping (R5-400) on the western side, to improve sightlines between pedestrians and motorists.

FINANCIAL AND ASSET MANAGEMENT IMPLICATIONS

It is proposed that the cost of the installation be funded from the RMS Block Grant (Traffic Facilities component) for the 2020/21 financial year at an approximate cost of \$1200.

CONCLUSION

Concerns have been raised about vehicles parking in a manner which obstructs access and sightlines at the pedestrian ramps, and it is proposed that No Stopping restrictions are installed.

RECOMMENDED


The Local Traffic Committee recommends that Council approves in Holborn Circuit, Gregory Hills, adjacent to the mid-block crossing point:

- i. 13 metres No Stopping (R5-400) along the western side; and
- ii. 11 metres No Stopping (R5-400) along the eastern side.



ATTACHMENTS

1. Plan





Camden Council 70 Central Ave ORAN PARK NSW 2570 Telephone: 02 4654 7777 Fax: 02 4654 7829 Email: mail@camden.osw.gov.au

Subject Site

Holborn Cct, Gregory Hills 569/2021

Map Scale: 1:282 Projection: GDA94 / MGA zone 56 Date: 28/01/2021 9:41 AM

DISCLAIMER: This map has been prepared from Council records by the Land Information Section. If you intend to rely on this information you should have it verified first, Camden Council accepts no responsibility for any errors or omissions. This map should not be reproduced without the permission of Camden Council.



LOCAL TRAFFIC COMMITTEE

LTC13

SUBJECT:LOCAL BEHAVIOURAL PROGRAMSFROM:Director Community AssetsTRIM #:21/132595

PURPOSE OF REPORT

To advise the Local Traffic Committee of local behavioural campaigns being undertaken to improve road safety and community safety in the Camden Local Government Area.

BACKGROUND

The Community and Road Safety Action Plan is developed on a yearly basis to provide direction to the Community Road Safety Officer (CRSO). Projects and programs that are implemented in the Camden Local Government Area (LGA) are developed from both research and statistical analysis undertaken.

This report outlines the progress of projects being implemented in the 2020/21 financial year.

Project	Target Issue	Current Status
RBT Plan B Campaign	Drink Driving To educate and inform the community about the dangers of drink driving, to influence responsible road safety behaviour, and to work with the Camden LAC to reduce the incidence of drink driving.	The CRSO continues to work with Camden Highway Patrol and the Camden Liquor Accord on coordinated approaches to reducing the incidence of drink driving. Information continues to be distributed to licensed premises in order to get the drink drive message across to the community. Due to COVID-19 the resources that may normally be distributed to venues has ceased.
Drive 2 Stay Alive – Year 11 Students	Young drivers In-school program designed to provide road safety awareness to Year 11 students in Term 3 to reduce the incidence of casualty and fatality crashes in young drivers. The sessions include information about police enforcement, drug and alcohol impairment, licensing and heavy vehicle awareness.	 Programming has been undertaken for 2021. Participating schools are as follows; Mount Annan Christian College – 23 August 2021; Mount Annan High School – 15 September 2021; Oran Park Anglican College – 13 September 2021; Elizabeth Macarthur High School – 9 August 2021; and Magdalene Catholic High School – 6 October 2021.

MAIN REPORT



Project	Target Issue	Current Status
School	Vulnerable road users,	The School Safety Program continues to
Safety Program	pedestrians, road users, around schools Program designed to address road safety issues around schools, improve safety and education amongst road users, parents and students in school zones.	 work on identifying and improving traffic facilities and driver behaviour around schools. Other engineering and road safety issues have been investigated and actioned as they arise, and as appropriate. A new resource has been developed, being the Yellow Bollard signage, to better delineate No Parking areas and assist with compliance. A social media campaign was conducted at the beginning of Term 2 to reinforce road safety issues around schools. Information has also been disseminated to schools regarding road safety around schools for their distribution to parents. A meeting has been held with Camden Highway Patrol to help coordinate the approach between Council and Police and provide better support around school zones.
Slow Down	Speed Raise awareness and reduce the incidence of speeding on local roads. Work with Camden LAC to further reduce the incidence of speeding.	The 'Local Streets are 50' campaign continues, with road safety messaging on Council Waste Trucks and a local bus. Council continues to work with Camden and Campbelltown Highway Patrol to identify and refer possible locations for Police investigation and enforcement as appropriate. The use of the speed trailer is continuing to be rolled out, with "hotspot" locations targeted.
Choose Right Buckle Right	Child Restraints To educate and increase awareness of the importance of correct child restraint use and fitting. To provide free child restraint fitting and checking days to the community.	The last event was held on 11 March 2021, with COVID planning in place to ensure that the event was run smoothly and in line with current health requirements. Over 40 vehicles had their child restraints fitted and / or checked. The next event is scheduled to be held on Thursday 10 June 2021. An additional event is being held on 19 May 2021, as part of Children's and Families Week. This is in partnership with Community Planning and Development.
Graduated Licensing Scheme Workshops (GLS)	Parents and supervisors of learner drivers Educational workshops for parents and supervisors of learner drivers, delivered to assist awareness and knowledge of the graduated licensing scheme.	The GLS workshops are incorporated into the presentation given to supervisors of learner drivers at the Log Book Run events. The next presentation will be at the next Log Book Run event.



Project	Target Issue	Current Status
Log Book Run (LBR) – Drives for Learners In Macarthur Crime	Young drivers Increase on-road experience obtained by learner drivers and disseminate road safety messages and resources	The last event was held on Sunday 13 December 2021. The next event was scheduled to be held on 21 March 2021 but had to be cancelled due to the flood event that March. The next Day event is scheduled to be held on Sunday 20 June 2021. The CRSO continues to work on
Prevention	General community safety related issues Identify and introduce community safety and crime prevention programs and initiatives in the Camden LGA as appropriate.	identifying and implementing community safety programs, audits and works as appropriate. The CRSO continues to work with the Camden Police Crime Prevention Officer to monitor and address community safety issues as they arise. Funding has been obtained to undertake a community and road safety project at Macquarie Grove road. This involves the installation of fencing to prevent inappropriate driver behaviour on the grassed road shoulder at the entrance to the Camden Airport.
Park Smart	Community safety, Steal from Motor Vehicle offences	This program targeting local shopping centre car parks, plus commuter car parks is anticipated to resume once current COVID-19 restrictions ease.
Camden Liquor Accord	Drink Driving, community safety, alcohol related issues Implementing programs and educating the community to reduce the incidence of alcohol related problems, drink driving and antisocial behaviour.	The CRSO continues to work through the Camden Liquor Accord to implement and address community and road safety issues related to alcohol consumption. The Liquor Accord is working on a number of community education and alcohol harm minimisation programs, to reduce alcohol related issues in the Camden LGA. Liquor Accord meetings are currently being held via Zoom due to COVID-19.
Bike Safety Awareness Program	Bike safety <i>To promote safe cycling.</i>	Consultation to be held with Community Planning and Development as to the viability of a bike safety program as part of their Children's and Families program for 2021.
Seniors Safety Morning Teas	Seniors Safety Partnership with Camden Police and Barnes Driving School to promote and educate regarding best practice pedestrian and personal safety and licensing conditions for older drivers	Planning is underway to work collaboratively with Community Planning and Development to incorporate this program into the Café Connect program for Seniors. This is being done as a result of the challenges faced by each program as a result of COVID, plus given the synergies between the two programs. It is anticipated that this revised program will provide better outcomes for the community.



Droject	Target Jeaus	Current Status
Project	Target Issue	Current Status
Graffiti Education	Graffiti prevention, community safety, young people To assist in the reduction of graffiti offences through early intervention education	Council has committed to running this program in schools again in 2021. The program was held online in 2020 due to COVID-19. The delivery of the program for 2021 was undertaken at Elderslie High School and Mount Annan Christian College in April 2021. Further scheduling is currently being followed up. Due to easing restrictions, this program is now able to be delivered face to face.
Traffic Offenders Program	Driving offenders, speed and drink driving offenders, general road safety improvement. <i>To reduce the incidents of</i> <i>recidivist driving offences</i> <i>and to educate driving</i> <i>offenders to reduce re-</i> <i>offending.</i>	All Traffic Offenders presentations were cancelled between March 2020 and March 2021 due to COVID-19 restrictions. The program recommenced in April and is now scheduled to be held again monthly.

FINANCIAL AND ASSET MANAGEMENT IMPLICATIONS

Program funding has been identified in 2020/21 through Transport for New South Wales grant funding with a contribution from Council. The Child Restraint Fitting and Bike Education Session is funded through Council's National Families Week budget.

RECOMMENDED

The Local Traffic Committee recommends that Council receives and notes the Local Behavioural Programs report for May 2021.



LOCAL TRAFFIC COMMITTEE

LTC14

SUBJECT: PERMANENT ITEMS FROM: **Director Community Assets** TRIM #: 21/132610

i. Bike Plan

The Active Transport Program for 2021/22 has not yet opened to receive applications.

ii. Pedestrian Access Mobility Plan (PAMP)

Funding applications have been approved from the 2020/21 Walking Program as follows:

Location	Project
Cobbitty Road, Cobbitty	Improved footpaths with pedestrian refuge with children's crossing and indented bus bays adjacent to Macarthur Anglican School.

Funding applications have been approved from the 2020/21 and 2021/22 Federal Government Stimulus Commitment Road Safety Program as follows:

Location	Project
Harland Road, Spring Farm	Children's crossing with kerb extensions and footpath at Spring Farm Public School
Paramoor Street, Gledswood Hills	Children's crossing with kerb extensions at Gledswood Hills Public School
Hollows Drive, Oran Park	Children's crossing at St Justin's Catholic Parish Primary School
Mitchell Street, Camden	Indented bus bay (line marked) at Camden Public School
Cobbitty Road, Cobbitty	Indented bus bay at Cobbitty Public School
Exeter Street, Camden	Indented drop off / pick up bay at Camden Public School
The Hermitage Way	Three pedestrian refuges
Gledswood Hills Drive	Three pedestrian refuges
Sir Warwick Fairfax Drive, Harrington Park	Raise existing pedestrian crossing, upgrade lighting and extend 40km/h zone at Harrington Park Public School
Lodges Road, Elderslie	Raise existing pedestrian crossing at Elderslie Public School
Mitchell Street, Camden	Raise existing pedestrian crossing and upgrade lighting at Camden Public School
John Street, Camden	Raise existing pedestrian crossing and upgrade lighting at Camden Public School

The Active Transport Program for 2021/22 has not yet opened to receive applications.

iii.Black Spot Program / Safer Roads Program



The following funding application has been submitted for the 2021/22 Program:

Location	Project
Cut Hill Road, Cobbitty	Shoulder widening

The funding allocation decision for this program is pending.

iv. Upcoming Major Road Works / Events involving Public Roads

Works / Event (Proponent)	Location	Status
Richardson Road	Spring Farm - between Liz	Underway
Reconstruction (Council)	Kernohan Drive to Bluebell	
	Crescent	
Turner Road Reconstruction	Smeaton Grange	Underway
(Council)		
Southdown Road / Irvine	Elderslie	Programmed
Street Roundabout (Council)		_
Holdsworth Drive – Road	Mount Annan	Programmed
Reconstruction (Council)_		-

v. TfNSW Reviews

Proposal	Issued Raised	Status
Springfield Road, Catherine Field –	09 December 2020	Ongoing
Speed Zone Review		
Cobbitty Road, Cobbitty – Macarthur	27 January 2021	Ongoing
Anglican School Speed Zone Hours		
Review		
Argyle Street, Camden – No U-turn	8 February 2021	Not supported at this
Sign		time
Raby Road, Leppington –No U-turn	8 February 2021	Supported in principle
sign		
Cobbitty Road, Cobbitty – Speed Zone	22 February 2021	Ongoing
Review		
Kavanagh Street, Gregory Hills –	8 March 2021	Not supported at this
50km/h sign		time
Hartley Road, Smeaton Grange –	18 March 2021	TfNSW Compliance
Restricted Vehicle Enforcement		investigating
Heath Road, Leppington – Proposed	22 March 2021	Supported in principle
Give Way sign		

RECOMMENDED

The Local Traffic Committee recommends that Council receives and notes the Permanent Items report for May 2021.



LOCAL TRAFFIC COMMITTEE

LTC15

SUBJECT: MITCHELL STREET & CAWDOR ROAD CLOSURE - ANZAC DAY 2021 - SPECIAL EVENT TRANSPORT MANAGEMENT PLAN

FROM:Director Community AssetsTRIM #:21/133258

ELECTRONIC MEETING ITEM DATE: 13 April 2021

PURPOSE OF REPORT

To seek Local Traffic Committee concurrence for use of the streets of Camden to conduct the annual Anzac Day Dawn Service and street march on Sunday 25 April 21 2021.

The Camden RSL Sub-Branch will be conducting services to commemorate the 106th Anniversary of the Landing at Gallipoli on Sunday 25 April 2021. Camden Council works with the Sub-Branch to ensure appropriate measures are implemented to ensure a safe day and that traffic impacts are minimised on businesses, residents and visitors to Camden. In particular, Camden Council has prepared a COVID-19 Safety Plan and will implement measures to ensure the event complies with the NSW Government's guidelines for COVID safe events.

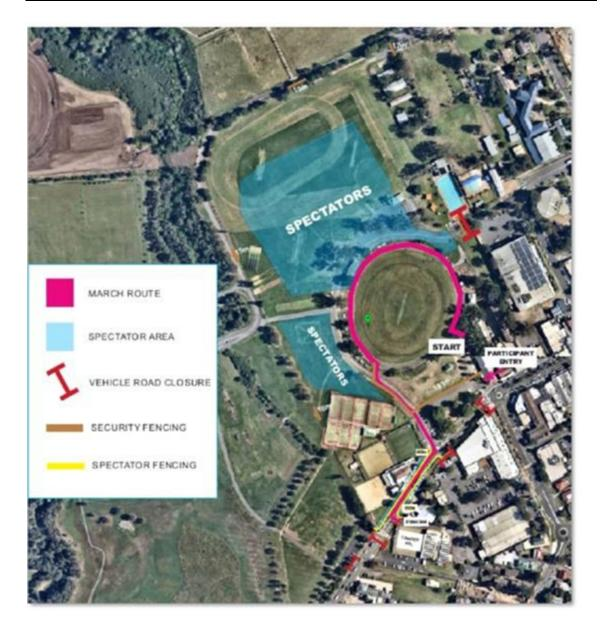
The following activity will take place on the event day:

An Anzac Day March commencing at 10.30am will move from the rotunda in Onslow Oval, around the inside of Onslow Oval, back out of the oval and along Mitchell Street, and right onto Cawdor Road, stopping at the rose garden and memorial adjacent to the bowling green for a short wreath-laying ceremony.

A Dawn Service will take place in the Camden RSL Club at 5.15am on the morning of the event however no roads will be impacted as the Service will take place within the RSL Club premises.







Road Closure

Camden's Anzac Day March involves two closures as follows:

- The closure of Mitchell Street between the swimming pool to the north of Onslow Oval, and the roundabout at Cawdor Road from 6.30am.
- The closure of Cawdor Road between Murray Street and just north of the RSL carpark exit from 8.30am.

Both closures will be re-opened by midday, if not before. Access will be maintained to a number of surrounding properties. **Attachment 1** provides detailed of Traffic Management Plan and Traffic Control Plan.

Public Transport

Anzac Day will be held in Camden on Sunday 25 April, a public holiday. Local buses will operate on a public holiday timetable and will not be impacted by the event as no services are scheduled to travel through the site on this day.



The event has been determined as a Class 4 Event Category. Traffic Control Plans have been prepared to ensure appropriate traffic management measures are implemented as part of the road closures. It is recommended that the committee supports the proposed

Electronic Meeting Reference	Agreed recommendation of the Local Traffic Committee
2021/14	The Local Traffic Committee recommends that Council gives concurrence for the closure of the following roads between 6.30am am and 12noon on Sunday 25 April 2021, as per the certified Traffic Control Plans and the associated Special Event Transport Management Plan, for the Anzac Day March subject to:
	 the event classified as Class 4, under the RMS Guide to Traffic and Transport Management for Special Events, Version 3.4;
	 ii. traffic management arrangements shall be implemented in accordance with the approved Special Event Traffic Management Plans and associated certified Traffic Control Plans;
	iii. the event is controlled by NSW Police with support from accredited traffic controllers;
	iv. the organisers providing proof of a minimum \$20 million Public Liability Insurance Policy;
	 v. the organisers shall obtain NSW Police concurrence to the Special Event approval;
	vi. the organisers shall maintain access for emergency vehicles along the sections of closed road at all times;
	vii. temporary signage associated with the Traffic Control Plan shall be installed and removed at the end of the event at no cost to Council;
	viii. the event being advertised in local newspapers or online and on on-street signage a minimum of seven days prior to the event; businesses along the closed road sections and local bus companies being advised of the traffic management arrangements in writing, by the organisers; and
	ix. access is facilitated for vehicles turning from Cawdor Road into the service station on the corner of Cawdor Road and Barsden Street.

This recommendation was supported unanimously by the four voting members.

This recommendation has been resolved by a Council Officer under Delegated Authority.

RECOMMENDED

That Council receives and notes the report on Mitchell Street & Cawdor Road Closure – Anzac Day 2021 – Special Event Transport Management Plan.



ATTACHMENTS

1. Attachment 1 - Transport Management Plan v5.2 - Anzac Day 2021 - Camden Council



TRANSPORT MANAGEMENT PLAN

foг



ANZAC DAY PARADE

Saturday 25 April 2021

Cawdor Rd, Camden

CONTENTS

CONTE	INTS	1
State	MENT OF CONFIDENTIALITY & NON-DISCLOSURE	
Docur	MENT CONTROL	4
1. GE	NERAL EVENT INFORMATION	5
1.1.	EVENT SUMMARY	
1.2.	TRAFFIC IMPACT SUMMARY	5
1.3.	EVENT DETAILS	7
1.4.	KEY EVENT CONTACTS	7
2. LO	CATION MAP	9
3. EVI	ENT SITE PLAN	10
4. WO	RKPLACE HEALTH & SAFETY	11
4.1.	RISK ASSESSMENT PLANS	
4.2.	PUBLIC LIABILITY INSURANCE	
4.3.	NSW POLICE FORCE	
4.4.	NSW FIRE & RESCUE AND NSW AMBULANCE	
4.5.	EVENT DELAYS, POSTPONEMENT OR CANCELLATION	
5. TR/	AFFIC AND TRANSPORT MANAGEMENT	13
5.1.	EVENT IMPACT ON ROAD NETWORK	
5.2.	VEHICLE ACCESS TO THE EVENT SITE	
5.3.	PARKING	
5.4.	CHANGES TO ON-STREET PARKING CONDITIONS	
5.5.	IMPACTS ON PUBLIC TRANSPORT	
5.	5.1. BUSES	
5.	5.2. TAXIS AND RIDE-SHARE PROVIDERS	
5.6.	CHANGES TO CYCLE ROUTES	
5.7.	PEDESTRIAN MANAGEMENT AND HOSTILE VEHICLE MITIGATION (HVM)	
5.8.	RE-OPENING ROADS AFTER THE EVENT	
6. MII	NIMISING IMPACT ON THE NON-EVENT COMMUNITY	18
6.1.	ACCESS FOR LOCAL RESIDENTS AND BUSINESSES	



1

LTC15

6.2.	ACCESS FOR EMERGENCY VEHICLES	
6.3.	ADVERTISING TRAFFIC MANAGEMENT ARRANGEMENTS	18
6.4.	EVENT PROMOTION	
6.5.	VARIABLE MESSAGE SIGNS	
7. ATT	ACHMENTS	21
7.1.	TRAFFIC GUIDANCE SYSTEMS	21
7.2.	PUBLIC LIABILITY INSURANCE	22
8. APF	PROVALS	23
8.1.	Event Organiser Approval	23
8.2.	Authorisation to Regulate Traffic	23



STATEMENT OF CONFIDENTIALITY & NON-DISCLOSURE

This Transport Management Plan (TMP) contains proprietary and confidential information. All content is submitted to the recipients with the understanding that the recipients agree not to use or disclose any information contained herein except in the context of its business dealings with CATO and for the purposes of implementing the plans presented in the document. The recipient of this document agrees to inform present and future employees or agents of the recipient who view or have access to its content of its confidential nature.

While all due care has been taken in the preparation of this document, CATO assumes no responsibility and shall not be liable to any person for any loss, damage, or expense caused by decision making, reliance or distribution to any third party of the information or advice in this document, to the extent allowable by law.

The information and advice contained within this document has been developed relying on the supply of information from stakeholders, assuming that all such information is accurate and correct. CATO assumes no responsibility for advice or recommendations that are the result of that information being inaccurate, incomplete, incorrect or misleading. All advice is provided from a risk management perspective and does not constitute professional legal opinion.

The recipient agrees to instruct each employee that they must not disclose any information concerning this document to others except to the extent that such matters are generally known to, and are available for use by, the public. The recipient also agrees not to duplicate or distribute or permit others to duplicate or distribute any material contained herein without CATO express written consent.

This document is copyright. No part of this work is to be reproduced other than in accordance with the Copyright Act 1968 or with express permission of the author. CATO retains all title, ownership and intellectual property rights to the material and trademarks contained herein, including all supporting documentation, files, plans, marketing material, and multimedia.

By accepting this document, the recipient agrees to be bound by the aforementioned statement.



DOCUMENT CONTROL

This document is uncontrolled once printer – the final version with specifications and site diagrams will be locked for printing and restricted by password.

A copy of the final version will be supplied to the event organiser prior to the event.

Version	Prepared by	Date	Comments	Reviewed and
				approved by
1.0	Mick Darda	19 March 2021	First draft	Kieran Cato
2.0	Mick Darda	22 March 2021	Minor amendments &	Kieran Cato
			inclusion of TGS	
2.1	Mick Darda	22 March 2021	Updated Council PLI	Kieran Cato
			included	
3.0	Mick Darda	22 March 2021	Updated TGS	Kieran Cato
4.0	Mick Darda	24 March 2021	Updated TGS to	Kieran Cato
			include HVM	
			infrastructure and	
			fencing as well as	
			minor amendments	
5.0	Mick Darda	06 April 2021	Updated TGS with new	Kieran Cato
			route and associated	
			changes to route,	
			infrastructure and	
			impact descriptions.	
5.1	Mick Darda	08 April 2021	Updated TGS with new	Kieran Cato
			times and updated	
			Event Site Plan	
5.2	Mick Darda	09 April 2021	Minor amendments to	Kieran Cato
			timings	



AUSTRALIA DAY 2021 – TRANSPORT MANAGEMENT PLAN V5.2 – 09 April 2021 – Kieran Cato – License No.: 0050911775 – CATO Location Services

4

LTC15

1. GENERAL EVENT INFORMATION

1.1. EVENT SUMMARY

The Camden RSL Sub-Branch will be conducting services to commemorate the 106th Anniversary of the Landing at Gallipoli on Sunday 25 April 2021. Camden Council works with the Sub-Branch to ensure appropriate measures are implemented to ensure a safe day and that traffic impacts are minimised on businesses, residents and visitors to Camden. In particular, Camden Council has prepared a COVID-19 Safety Plan and will implement measures to ensure the event complies with the NSW Government's guidelines for COVID safe events found here: <u>https://www.nsw.gov.au/covid-19/covid-safe/outdoorprotests</u>.

The following activity will take place on the event day:

 An Anzac Day March commencing at 10.30am will move from the rotunda in Onslow Oval, around the inside of Onslow Oval, back out of the oval and along Mitchell Street, and right onto Cawdor Road, stopping at the rose garden and memorial adjacent to the bowling green for a short wreath-laying ceremony.

A Dawn Service will take place in the Camden RSL Club at 5.15am on the morning of the event however no roads will be impacted as the Service will take place within the RSL Club premises.

1.2. TRAFFIC IMPACT SUMMARY

Camden's Anzac Day March involves two closures as follows:

- + The closure of Mitchell Street between the swimming pool to the north of Onslow Oval, and the roundabout at Cawdor Rd from 6.30am.
- + Closure of Cawdor Road between Murray Street and just north of the RSL carpark exit from 8.30am.

Both closures will be re-opened by midday, if not before. Access will be maintained to a number of surrounding properties as follows:

+ Access to the Coles carpark will be maintained from Murray Street however no vehicle entry or exit will be possible to/from Cawdor Road from 8.30am.

	F
÷	

Attachment 1

- + Exit from the Camden RSL Club carpark (but not entry after the road closure after 8.30am)
- + Entry and exit to the properties on the eastern side of Cawdor Road south of the Camden RSL Club including entry to the Caltex service station from Cawdor Road

Vehicle entry and exit from the parking areas (including both sealed and unsealed) on the western side of Cawdor Road near the cenotaph (Camden Bicentennial Park) will be blocked from 8.30am.

Access is maintained for emergency and other vehicles servicing the event however, no other vehicle movements will be permissible during the closures including those properties on the eastern side of Cawdor Road south of the Mitchell Street roundabout from 9.30am. All other traffic must detour around the closures.

While pedestrian access will be maintained to and from the Camden Sports Club throughout the road closures, all other pedestrian access into the area will be by ticket only to ensure public health in line with the COVID Safety Plan. No public transport will be impacted by the road closure. The closure is therefore expected to have a minor effect on the road network.

The event organisers (Camden Council) have engage an authorised traffic management company, CATO Location Services, to provide traffic and pedestrian management as well as security support for the event to manage both vehicle and pedestrian flows into and around the event site.



LTC15

1.3. EVENT DETAILS

Event Date:	Sunday 25 April 2021
Event Times:	March 10.30am – 10.45am
Event Venue:	Mitchell Street, Onslow Oval and Cawdor Road, Camden
Expected Attendance:	Up to 5,000 (as per Council's COVID-19 Safety Plan)
Target Market:	All demographics
Traffic Closure Start:	6.30am on Sunday 25 April 2021
Bump-in Starts:	6.45am on Sunday 25 April 2021
Bump-out Finishes:	11.45am on Sunday 25 April 2021
Traffic Closure End:	12.00pm on Sunday 25 April 2021

1.4. KEY EVENT CONTACTS

Event Organiser:	Camden Council
Event Manager:	Alana Begovic
Event Manager Phone:	02 4654 7643 / 0450 873 575
Event Manager Email:	alana.begovic@camden.nsw.gov.au
Venue Owner:	Camden Council
Venue Manager:	Camden Council
Venue Manager: Venue Owner Phone:	Camden Council 02 4654 7777



AUSTRALIA DAY 2021 – TRANSPORT MANAGEMENT PLAN V5.2 – 09 April 2021 – Kieran Cato – License No.: 0050911775 – CATO Location Services

7

Attachment 1

Police LAC:	Camden LAC
Police Contact:	Senior Constable Michael Tanner
Police Phone:	02 4632 4499
Police Email:	tann1mic@police.nsw.gov.au
RMS Contact:	ТВС
RMS Phone:	ТВС
RMS Email:	ТВС
Traffic Control Provider:	CATO Location Services
Traffic Control Contact:	Mick Darda
Traffic Control Phone:	9517 1313 / 0402 308 665
Traffic Control Email:	mick@catolocationservices.com.au

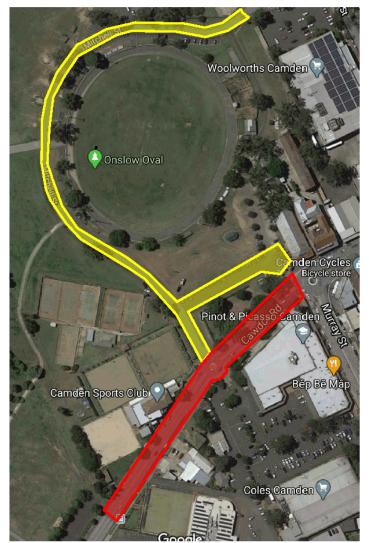


2. LOCATION MAP

The Anzac Day March will be held just south of the Camden CBD on the following roads:

- Mitchell Street between Cawdor Road and the swimming pool on the northern side of Onslow Oval
- + Cawdor Road between Barsden Street and Murray Street

The above will be full road closures. The first closure will remain in place when the second closure is implemented and the exit from the Coles carpark at the intersection of Cawdor Road and Mitchell Street will be closed when the second closure is implemented.



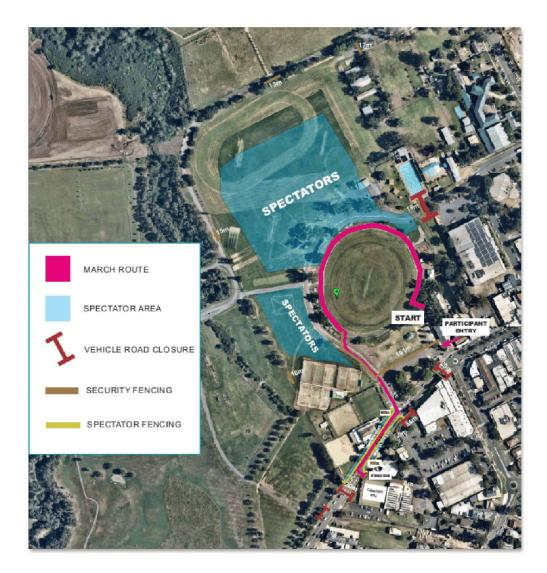
Camden's Anzac Day March noting the roads affected by the first closure (in yellow) and the second closure (in red).



AUSTRALIA DAY 2021 – TRANSPORT MANAGEMENT PLAN V5.2 – 09 April 2021 – Kieran Cato – License No.: 0050911775 – CATO Location Services .TC15

3. EVENT SITE PLAN

Below is the event site plan at the time of publication. Refer to the Event Organiser in section 1.4 of this document for the latest site plan.





AUSTRALIA DAY 2021 – TRANSPORT MANAGEMENT PLAN V5.2 – 09 April 2021 – Kieran Cato – License No.: 0050911775 – CATO Location Services

Attachment 1

4. WORKPLACE HEALTH & SAFETY

4.1. RISK ASSESSMENT PLANS

A Risk Management approach is a fundamental part of the planning for any event. The safety risk identification, assessment and control processes are legal obligations (as per the WHS Act and Regulation 2011) and should be aligned with AS/NZS ISO 31000 Risk Management – Principles and Guidelines. Broader event risk management is best practice and a fundamental part of due diligence.

The event organisers as the ground hirers/owners will be the principal risk manager for the event and shall ensure that the risk management methodologies are applied throughout all stages and aspects of the event activities.

A comprehensive Risk Assessment will be conducted for Anzac Day and can be made available by contacting the Event Manager as listed in section 1.4 of this TMP.

4.2. PUBLIC LIABILITY INSURANCE

Camden Council has Public Liability Insurance to the value of \$20,000,000. This policy covers all activities taking place as part of Anzac Day. Please refer to attached copy of this policy.

4.3. NSW POLICE FORCE

The Camden Local Area Command (LAC) will be involved in the planning of Anzac Day via Council's Traffic Committee including aspects relating to use of the roadway, closure of selected roads and hostile vehicle mitigation, if deemed a requirement. They will be formally notified at least two weeks prior to the event taking place.

4.4. NSW FIRE & RESCUE AND NSW AMBULANCE

NSW Fire & Rescue and NSW Ambulance will be notified at least two weeks prior to the event taking place. This will also include direct notification to Camden Hospital.



4.5. EVENT DELAYS, POSTPONEMENT OR CANCELLATION

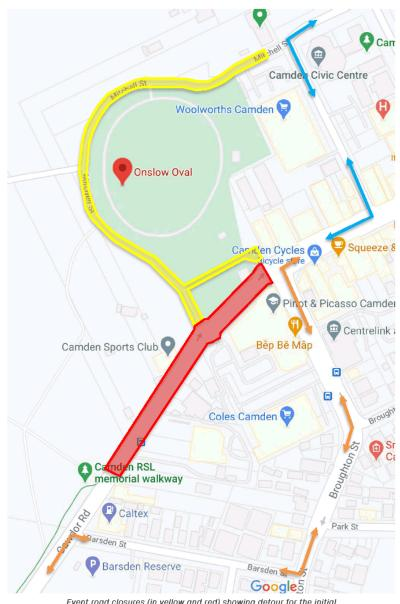
Any decision to delay, postpone or cancel the event due to weather impacts or any other reason will be made by the Event Organiser and follow their protocols for emergency management. Once any decision is made in this regard it will be communicated to all relevant stakeholders as per the event's Emergency Management Plan.



5. TRAFFIC AND TRANSPORT MANAGEMENT

5.1. EVENT IMPACT ON ROAD NETWORK

A map of the event locations is shown below, noting the road closures in place and the detour routes around the closures. The detour around Mitchell Street via Oxley Street and Argyle Street, as well as the detour around Cawdor Road via Barsden, Broughton and Murray Streets are deemed to be minimal disruptions.



Event road closures (in yellow and red) showing detour for the initial closure (in blue), and the detour for the second closure (in green)



LTC15

The road closures will be implemented according to the following stages:

CLOSURE STAGE 1

Time:	6.30am		
Location:	Mitchell Street between Cawdor Road and the swimming pool north of Onslow Oval.		
Reason:	Installation of infrastructure around the Onslow Oval site, marshalling for the March and management of spectators into the permitted areas.		
Detour:	Via Oxley and Argyle Streets (shown in blue above)		
Impacts:	Minimal impact due to easy access around the location.		
CLOSURE STAGE 2			
Time:	8.30am		
Location:	Cawdor Road between Murray Street and just north of the exit from the Camden RSL Club (as well as the initial closure area).		
Reason:	Installation of fencing along and around Cawdor Road, commencement of the Anzac Day March, the wreath-laying ceremony on Cawdor Road near the rose garden adjacent to the RSL Club, and removal of fencing on all roads.		
Detour:	Via Barsden, Broughton and Murray Streets (shown in red above)		
Impacts:	Minimal impact due to easy access around the location.		
CLOSURE STAGE 3			
Time:	12.00pm		
Location:	All lanes and roads re-opened to traffic.		



AUSTRALIA DAY 2021 – TRANSPORT MANAGEMENT PLAN V5.2 – 09 April 2021 – Kieran Cato – License No.: 0050911775 – CATO Location Services

14

The impact is deemed acceptable given the importance of this national day of remembrance, as well as the fact that these closures are significantly smaller than those implemented at a similar time of year for many years.

A Traffic Guidance System (TGS) will be implemented for the closures and detours noted above. Refer to the attachment to this TMP for the TGS.

5.2. VEHICLE ACCESS TO THE EVENT SITE

Limited access to the event site and road closure will be permitted for product and service suppliers for the event as follows:

- + From 6.45am to 8.30am for the fencing install vehicles on Mitchell Street and around the Onslow Oval site
- + From 8.30am to 10.30am for the fencing install vehicle on Cawdor Road
- + From 10.45am to 12.00pm for the fencing removal vehicles across the whole area

All vehicle access will be at the discretion of the Event Manager and traffic controllers on duty at the time to ensure public safety and will be strictly limited to walking pace only.

5.3. PARKING

Approximately 200 parking spaces around the Onslow oval area will be blocked off from use during the road closures. As detailed below, parking will also be restricted along Cawdor Road from the night before the event and the 40 parking spaces in the off-road parking area adjacent to the cenotaph at Camden Bicentennial Park will also be closed on the event morning.

There is significant other parking in the streets surrounding the event site and parking is also available in dedicated car parks within the Camden town centre. Access to all other parking locations will be maintained through the majority of the day.

5.4. CHANGES TO ON-STREET PARKING CONDITIONS

Camden Council will erect no-parking/clearway signage along the following streets in advance of 25 April 2021:



Attachment 1

- Mitchell Street between Cawdor Road and the swimming pool.
- + Cawdor Road (both sides) between Murray Street and Barsden Street, including the off-road parking area at Camden Bicentennial Park.

To ensure this area is clear for spectators and fencing installation on the event day, CATO will also barricade parking spaces on both sides of Cawdor Road between Mitchell Street and the RSL Club entry driveway from 4.00pm the day before the event. Any vehicles still parked along any of the above streets in the morning of the event will have a leaflet placed on them notifying the driver to contact event organisers to ensure their vehicle can be moved safely.

5.5. IMPACTS ON PUBLIC TRANSPORT

Anzac Day will be held in Camden on Sunday 25 April, a public holiday. Local buses will operate on a public holiday timetable and will not be impacted by the event as no services are scheduled to travel through the site on this day. The impact on public transport will be as follows:

5.5.1. BUSES

No impact due to no services operating

5.5.2. TAXIS AND RIDE-SHARE PROVIDERS

Taxis and ride-share providers will continue to have access to the road network around the closures as per other road users.

5.6. CHANGES TO CYCLE ROUTES

The closures of Mitchell Street and Cawdor Road will include the restriction of bicycles wishing to travel through the site. As with other vehicles, cyclists will be required to follow the detour around the site.



5.7. PEDESTRIAN MANAGEMENT AND HOSTILE VEHICLE MITIGATION (HVM)

As part of Camden Council's COVID-19 Safety Plan for the event, pedestrian access will be limited to numbers approved within the Plan (5,000 at the time of publication). Security personnel will patrol the perimeter of the site and dedicated pedestrian access points will be established at the northern and southern ends of the event area. Once capacity is reached, pedestrians will not be permitted access to the site until after the March is completed.

Hostile vehicle mitigation (HVM) barriers will be placed at each entry point at the direction of Council staff to prevent access to the site by unauthorised vehicles. A driver for each vehicle will always be present in case the vehicle needs to be moved to allow access for emergency vehicles.

5.8. RE-OPENING ROADS AFTER THE EVENT

The road closures on Mitchell Street and Cawdor Road for the Anzac Day March are planned to re-open at midday however this may occur earlier if the road is clear and the Event Organiser and traffic controllers on duty deem it is safe to do so.



AUSTRALIA DAY 2021 – TRANSPORT MANAGEMENT PLAN V5.2 – 09 April 2021 – Kieran Cato – License No.: 0050911775 – CATO Location Services

17

Attachment 1

6. MINIMISING IMPACT ON THE NON-EVENT COMMUNITY

6.1. ACCESS FOR LOCAL RESIDENTS AND BUSINESSES

The road closure areas for the Anzac Day March are deemed minimal, with access restricted to only a handful of properties. The Event Organiser will notify all residents and businesses impacted by the event including confirmation of the restricted vehicle movements during the event operating times. This will include reviewing any requirements for changes to commercial waste collection times and/or locations.

6.2. ACCESS FOR EMERGENCY VEHICLES

Emergency service vehicles will have unobstructed access into the event site if required via any of the normal road entry points. A driver for all HVM vehicles will always be present in case the vehicle needs to be moved to allow access for emergency vehicles.

6.3. ADVERTISING TRAFFIC MANAGEMENT ARRANGEMENTS

The Event Organiser will advertise the road closures in local print media, social media and on Council's website. A letterbox drop will be conducted to all resident and businesses in the immediately vicinity of the event sites and road closures as well as the surrounding streets in Camden. VMS will also be placed on approach roads to the closure (see below) to alert road users.

6.4. EVENT PROMOTION

The Event Organiser will promote Anzac Day in Camden and the road closures taking place using a variety of methods in the weeks preceding the event including:

- + Camden Council's social media platforms
- + Camden Council's website



6.5. VARIABLE MESSAGE SIGNS

Three Variable Message Signs (VMS) will be used on approach roads to the event location to advice road users of the event and changes taking place to the road network. These will be placed as follows:

- + Western side of Cawdor Road south of Barsden Street facing south
- + Western side of Murray Street south of Argyle Street facing south
- + Southern side of Argyle Street east of Murray Street facing east

The VMS boards will be installed on Monday 19 April 2021 and will read as follows:

FROM 19 APRIL 2021

Frame 1

ANZAC DAY MARCH 25 APRIL

Frame 2

MITCHELL ST

& CAWDOR RD

CLOSED FROM 6.30AM

Frame 3

DETOUR VIA OXLEY, MURRAY & BARSDEN STS



AUSTRALIA DAY 2021 – TRANSPORT MANAGEMENT PLAN V5.2 – 09 April 2021 – Kieran Cato – License No.: 0050911775 – CATO Location Services **TC15**

FROM 6.30AM ON 25 APRIL 2021

Frame 1

MITCHELL ST

CLOSED

Frame 2

DETOUR VIA OXLEY & ARGYLE STS

FROM 8.30AM ON 25 APRIL 2021

Frame 1

MITCHELL ST & CAWDOR RD CLOSED

Frame 2

DETOUR VIA OXLEY, MURRAY & BARSDEN STS



AUSTRALIA DAY 2021 – TRANSPORT MANAGEMENT PLAN V5.2 – 09 April 2021 – Kieran Cato – License No.: 0050911775 – CATO Location Services

20

7. ATTACHMENTS

7.1. TRAFFIC GUIDANCE SYSTEMS

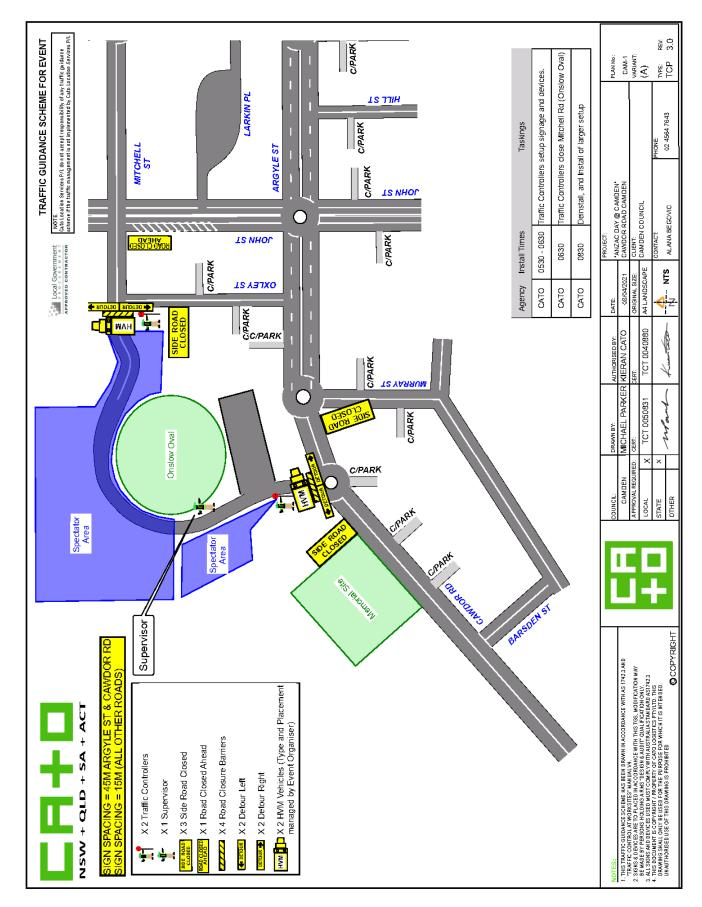
TGSs are provided on the following pages showing:

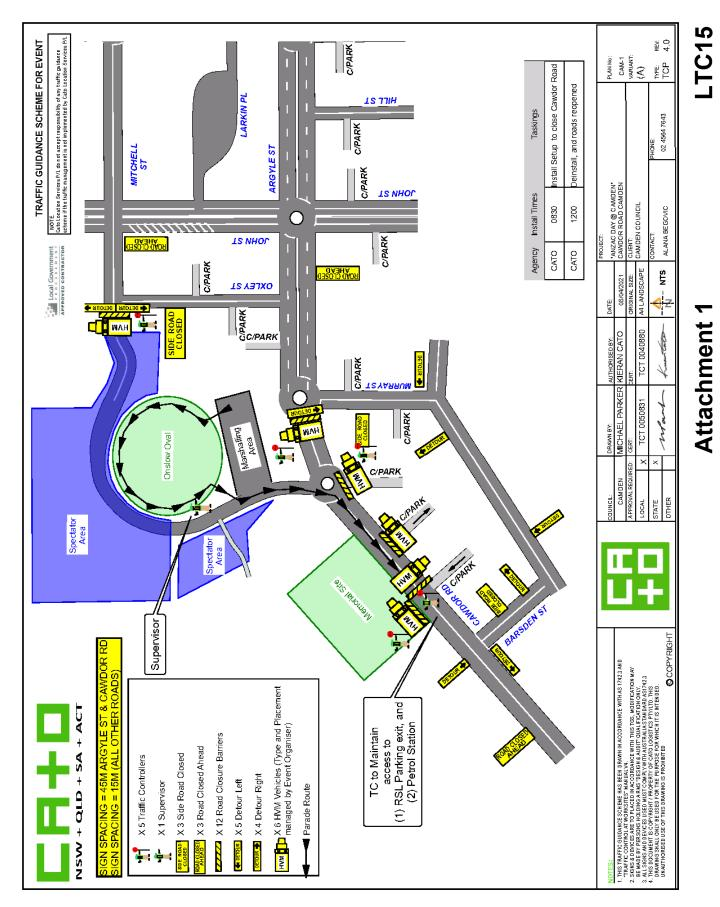
- + the closure of Mitchell Street and Cawdor Road on the event day; and
- + the detour in place around the road closures during the event.



AUSTRALIA DAY 2021 – TRANSPORT MANAGEMENT PLAN V5.2 – 09 April 2021 – Kieran Cato – License No.: 0050911775 – CATO Location Services

Attachment 1





7.2. PUBLIC LIABILITY INSURANCE

		Willis Towers Wat	son III'I'II
		Telephone: Fax:	+61 2 9285 4000 +61 2 9995 7297
Issue Date: 30 October 20	20	Direct Line:	listowerswatson.com.au +61 2 9285 4143 Willistowerswatson.com
To Whom It May Concern			
Certificate of Placeme	ent – Public & Products Lia	bility Insurance	
In our capacity as Insurance Broi insurance, the details of which ar	ker to the Named Insured shown below, e correct as at the Issue Date:	we confirm having arranged the	following
Named Insured:	CivicRisk Mutual Ltd and the follo	wing member Councils:	
	Bayside Council	Blacktown City Counc	a
	Blue Mountains City Council	Burwood Council	
	Camden Council	Cumberland Council	S.
	Dubbo Regional Council	Gunnedah Shire Cour	ICI
	Hawkesbury City Council Kiama Municipal Council	Hunters Hill Council Lane Cove Council	
	Liverpool City Council	Mid-Western Regiona	Council
	Orange City Council	Parkes Shire Council	Council
	City of Parramatta Council	Penrith City Council	
	Richmond Valley Council	Shellharbour City Cou	ncil
	Snowy-Monaro Regional	Willoughby City Count	cil
	Wollondilly Shire Council	Wollongong City Cour	ncil
Insurer(s):	Swiss Re International SE (Austra Underwriters	alia Branch) & various Lloyd's	of London
Policy Number:	MH 148551 & Others		
Covering:	All sums for which the Insured sh compensation (excluding fines & liquidated damages) in respect of	penalties, punitive, exemplary	
	(a) Public Liability		
	(i) Personal Injury (ii) Damage to Property		
	(other than Personal Injury an Liability)	d Damage to Property arising	out of Products
	(b) Products Liability happening during the Period of connection with the Business	of Insurance caused by an Oc of the Insured	currence in
	(c) Advertising Injury		
Limit of Liability:	A\$20,000,000 any one Occurrent originating cause and in the annu Liability and in respect of Pollution 13 of the Policy Wording).	al aggregate separately in res	pect of Products
Location:	Worldwide.		
Period of Insurance:	4.00pm, 31 October 2020 to 4.00	pm, 31 October 2021	
Ocolium-			
Signed for and on behalf of Wil	lis Australia Ltd ("Willis Towers Wa	itson")	
Disabilities			
	equest of our client and does not represent an insu overage described is subject to the terms, condition		Willis Australia Limite ABN 90 000 321 23
policy and is issued as a matter of reco	rd only. This document does not alter or extend not confer any rights under the insurance policy to	the coverage provided or assume	AFSL No: 24060 Version 2016 1.0 18 Apr 201



AUSTRALIA DAY 2021 – TRANSPORT MANAGEMENT PLAN V5.2 – 09 April 2021 – Kieran Cato – License No.: 0050911775 – CATO Location Services

Attachment 1

22

8. APPROVALS

8.1. EVENT ORGANISER APPROVAL

TMP Approved by:	(Name)	
	(Signature)	(Date)

8.2. AUTHORISATION TO REGULATE TRAFFIC

Council's traffic management requirements have been met. Regulation of traffic is therefore authorised for all non-classified roads described in the risk management plans and this TMP.

Regulation of Traffic Authorised by:

(Council)	
(Name)	
(Signature)	(Date)



AUSTRALIA DAY 2021 – TRANSPORT MANAGEMENT PLAN V5.2 – 09 April 2021 – Kieran Cato – License No.: 0050911775 – CATO Location Services

23

The RMS traffic management requirements have been met. Regulation of traffic is therefore authorised for all classified roads described in the risk management plans and this TMP

Regulation of Traffic Authorised by:

(RMS)		
(Name)		
(Signature)	(Date)	



AUSTRALIA DAY 2021 – TRANSPORT MANAGEMENT PLAN V5.2 – 09 April 2021 – Kieran Cato – License No.: 0050911775 – CATO Location Services



LOCAL TRAFFIC COMMITTEE

LTC16

SUBJECT: 421C THE NORTHERN ROAD, COBBITTY - OXLEY RIDGE - SIGNAGE, LINEMARKING AND DEVICES

FROM:Director Community AssetsTRIM #:21/134090

ELECTRONIC MEETING ITEM DATE: 26 March 2021

PURPOSE OF REPORT

To document approval previously provided by the Local Traffic Committee through an Electronic Meeting for 421C The Northern Road, Cobbitty – Oxley Ridge – Signage, linemarking and devices.

Signage and line marking plans have been received by Council for the construction of new roads associated with the development of Oxley Ridge Neighbourhood Centre at 421C The Northern Road, Cobbitty. The Location is highlighted on **Attachment 1**. This relates to the Development Application numbers: DA/2018/1393/1 & DA/2018/1328/1.

The Engineering Drawing No. 80217016-CC-CI-1705, Rev. A, 80217020-CC-1705, Rev. A, 80217020-CC-1706, Rev. A, 80217020-CC-1707, Rev. A prepared by Cardno Consulting provides details of the proposed signage and line marking (**Attachments 2**). The plans are considered to be in accordance with Austroads, Australian Standards and RMS supplements for the placement of regulatory signage and line marking subject to the marked up as shown on the plans.

Electronic Meeting Reference	Agreed recommendation of the Local Traffic Committee
2021/15	The Local Traffic Committee recommends that Council, approves regulatory signs and line marking associated with the development of 421C The Northern Road, Cobbitty as shown on the Engineering Drawing No. 80217016-CC-CI-1705, Rev. A, 80217020-CC-1705, Rev.A, 80217020-CC-1706, Rev.A, 80217020-CC-1707, Rev.A subject to:
	 i. Changes being made as per the marked up plans; ii. Bus zone signage, concrete platform and ground tactile indicators being installed to Council's requirements; iii. All C3 marking being removed; iv. All signage being sign size A; v. The installation being completed by the applicant at their cost; and vi. Street lighting levels for intersection and devices being in accordance with Australian Standard AS/NZS 1158, subject to further Council approval of the lighting design.

This recommendation was supported unanimously by the four voting members.



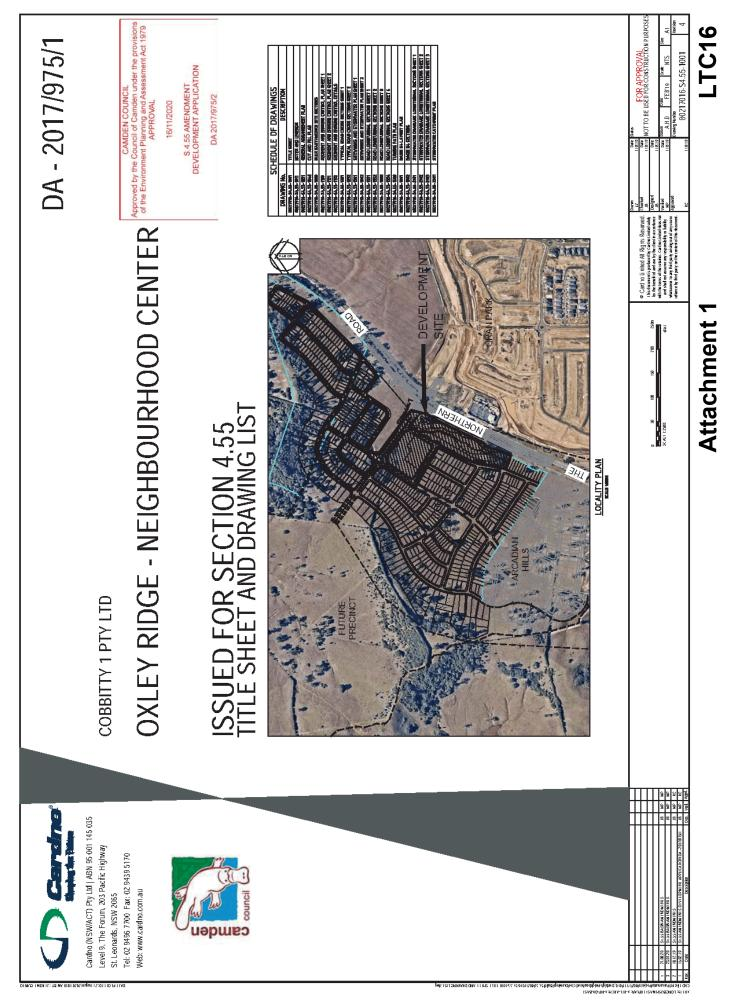
This recommendation has been resolved by a Council Officer under Delegated Authority.

RECOMMENDED

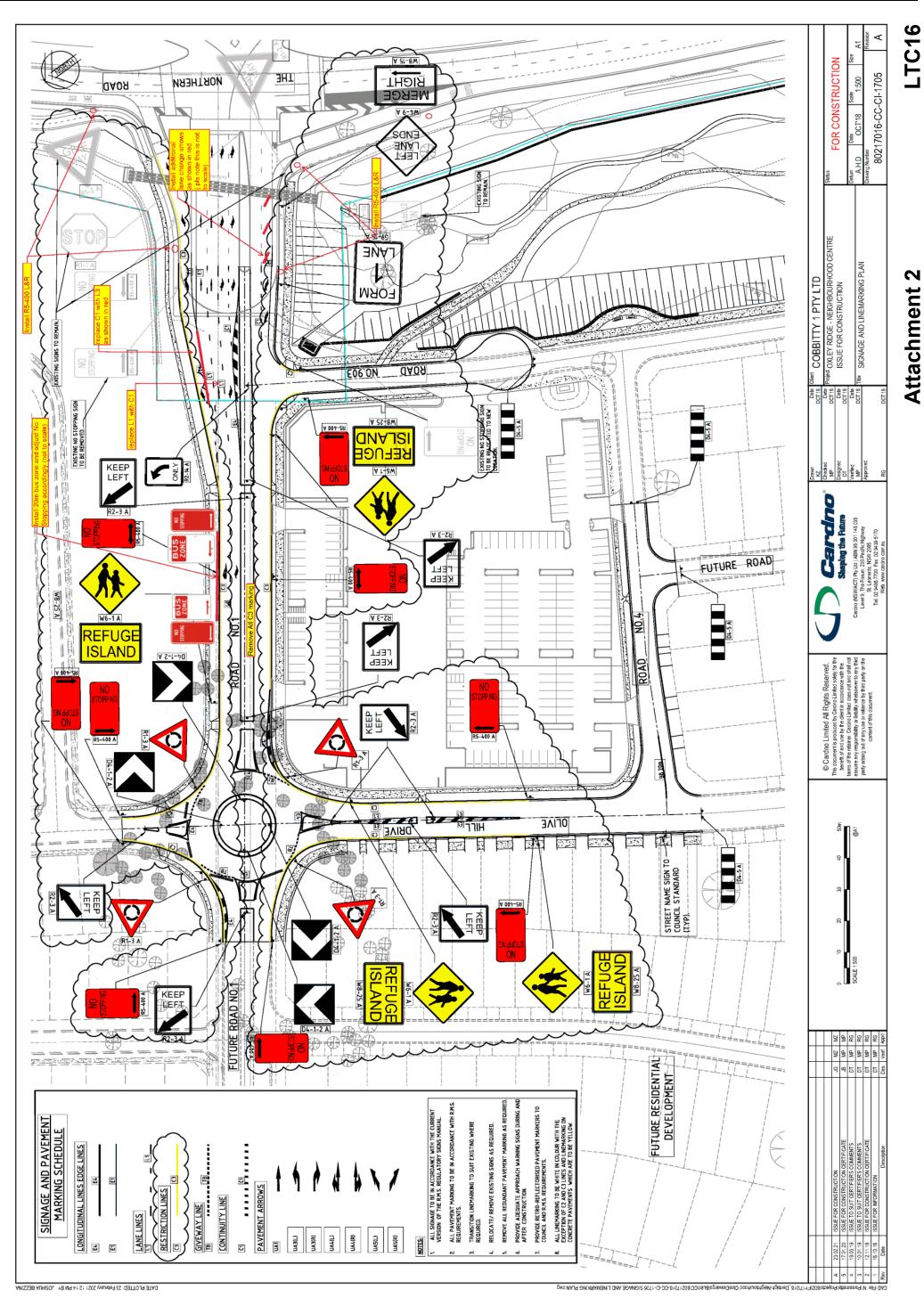
That Council receives and notes the report on 421C The Northern Road, Cobbitty – Oxley Ridge – Signage, Linemarking and Devices.

ATTACHMENTS

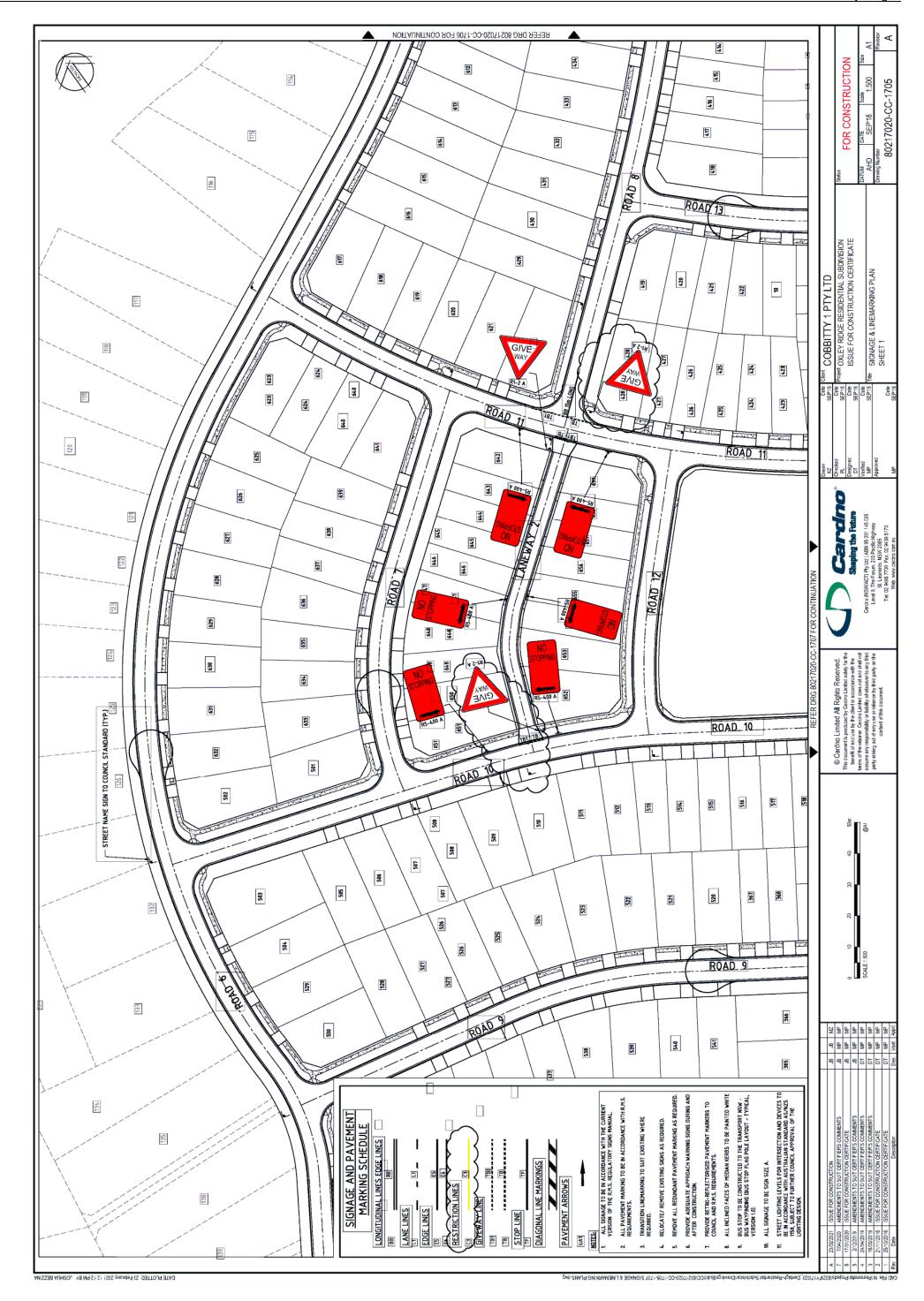
- 1. Attachment 1 Oxley Ridge
- 2. Attachment 2 Oxley Ridge

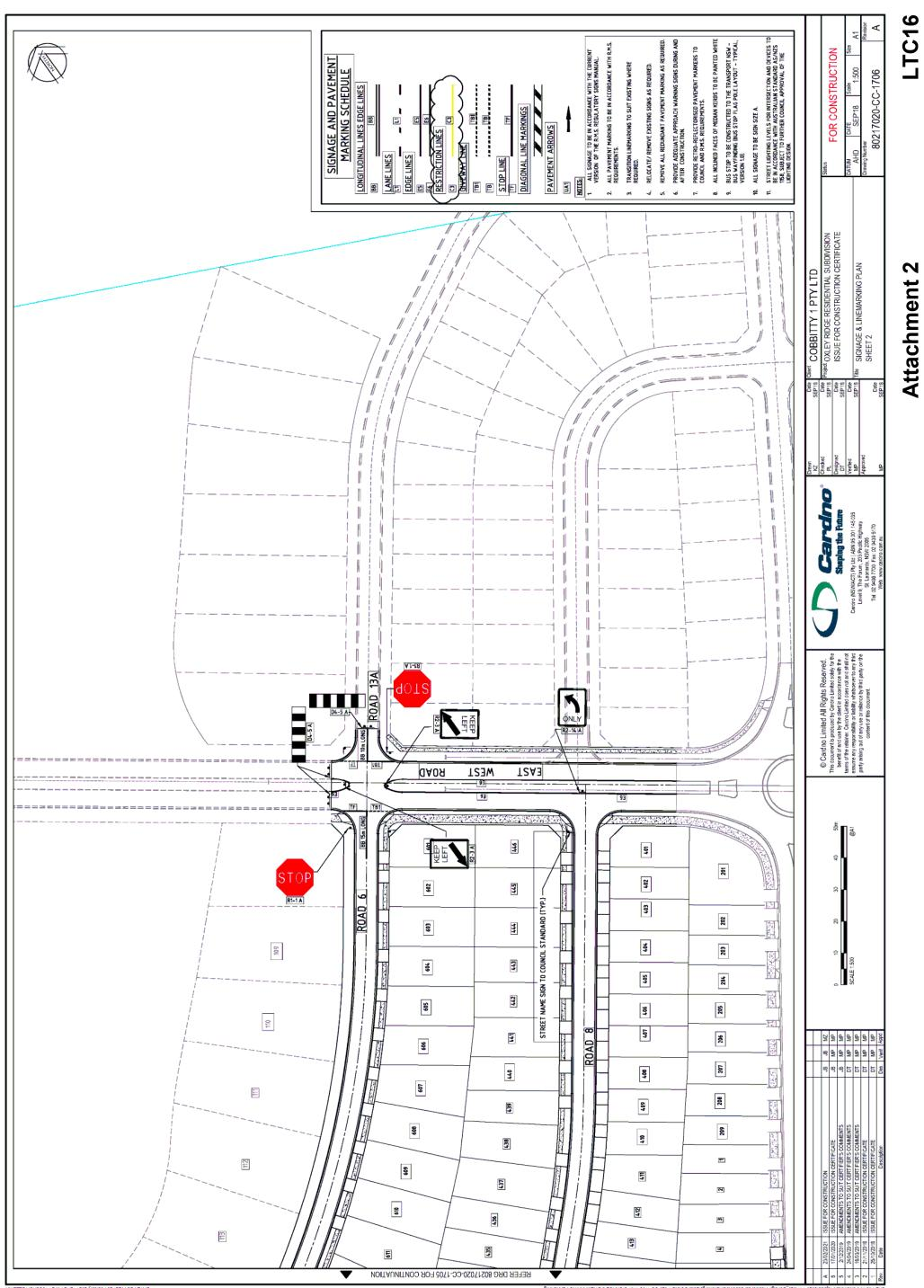


Attachment 1 - Oxley Ridge



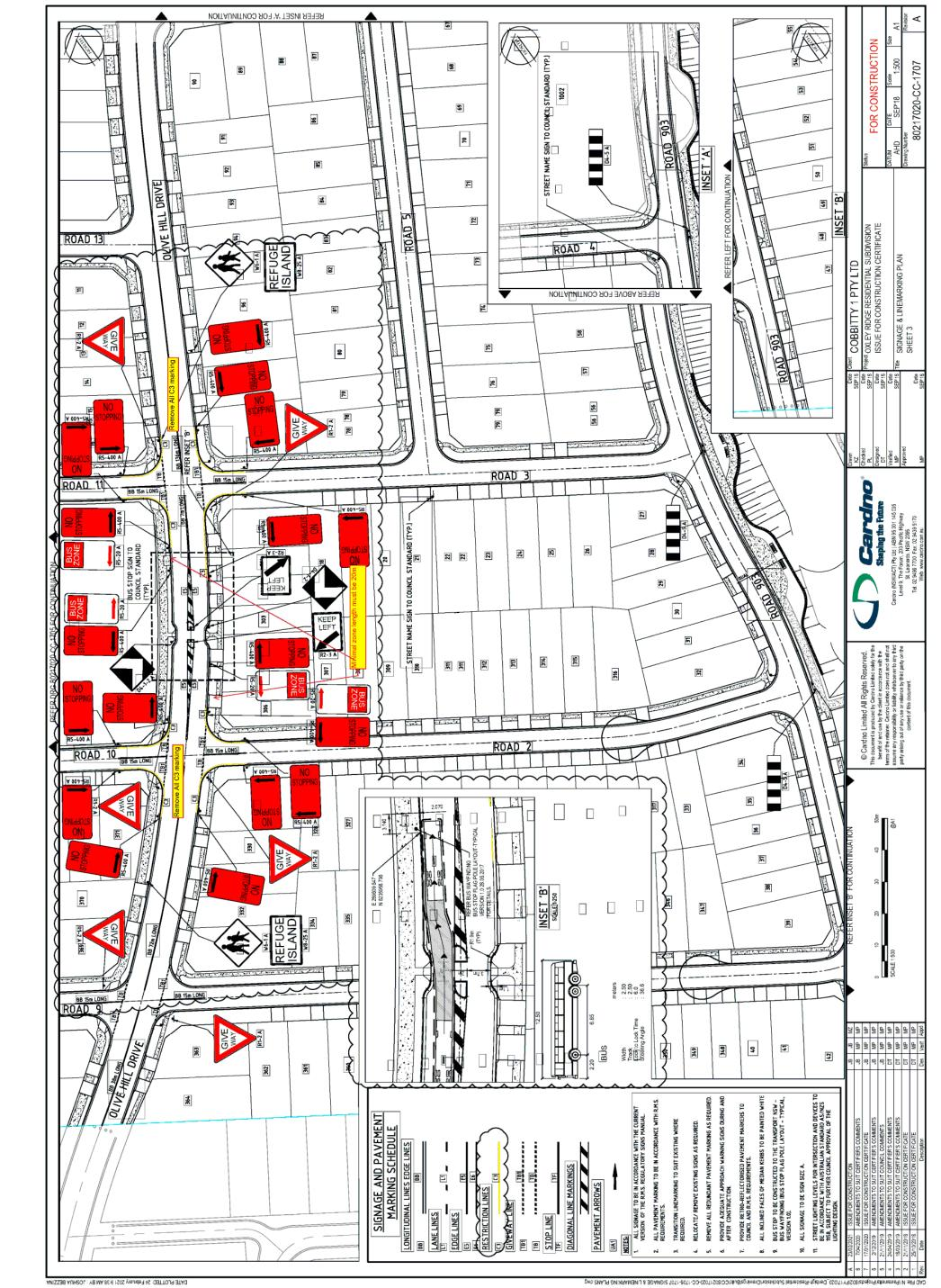
Attachment 2





ANIZZER AUHROL : Y8 MR 21:21 1:502 YISINGER ES : JOTTO LA ETAD

gwb.2NAJ9 30/N8JAM3U 8 35AN3/2 7071-3071-30-02071:508/30/Hiudiegniwerdinderribdu2 leithebiee 3-rigidned_02071/Y3/208/ebe(ord/ethemenied/.vi.elifi DA3



Attachment 2



LTC17

SUBJECT: 13 LADY JOSEPHINE GRANGE, GLEDSWOOD HILLS - DISPLAY VILLAGE - SIGNAGE, LINEMARKING AND DEVICES FROM: Director Community Assets

TRIM #: 21/136830

ELECTRONIC MEETING ITEM DATE: 14 April 2021

PURPOSE OF REPORT

To document approval previously provided by the Local Traffic Committee through an Electronic Meeting for 13 Lady Josephine Grange, Gledswood Hills – Display Village – Signage, linemarking and devices.

Signage and line marking plans have been received by Council for the construction of new roads associated with the development of a Display Village at 13 Lady Josephine Grange, Gledswood Hills. The Location is highlighted on **Attachment 1**. This relates to the Development Application numbers: DA/2018/1393/1 & DA/2018/1328/1.

The Engineering Drawing No. 180032-32-C11.01, Rev. O, 180032-32-C11.02, Rev. P, 180032-32-C11.03, Rev. O, 180032-32-C11.04, Rev. O, 180032-32B-EC-C11.01, Rev. H, 180032-32B-EC-C11.02, Rev. I, 180032-32B-EC-C11.03, I and 180032-32B-EC-C11.04, Rev. G prepared by Enspire Consulting provide details of the proposed signage and line marking (**Attachments 2 & 3**). The plans are considered to be in accordance with Austroads, Australian Standards and RMS supplements for the placement of regulatory signage and line marking subject to the marked up as shown on the plans.

Electronic Meeting Reference	Agreed recommendation of the Local Traffic Committee
2021/16	The Local Traffic Committee recommends that Council, approves regulatory signs and line marking associated with the development of 13 Lady Josephine Grange, Gledswood Hills as shown on the Engineering Drawing No. 180032-32-C11.01, Rev. O, 180032-32-C11.02, Rev. P, 180032-32-C11.03, Rev. O, 180032-32-C11.04, Rev. O, 180032-32B-EC-C11.01, Rev. H, 180032-32B-EC-C11.02, Rev. I, 180032-32B-EC-C11.03, I and 180032-32B-EC-C11.04, Rev. G subject to:
	 i. Changes being made as per the marked up plans; ii. All signage being sign size A; iii. The installation being completed by the applicant at their cost; and iv. Street lighting levels for intersection and devices being in accordance with Australian Standard AS/NZS 1158, subject to further Council approval of the lighting design.



This recommendation was supported unanimously by the four voting members.

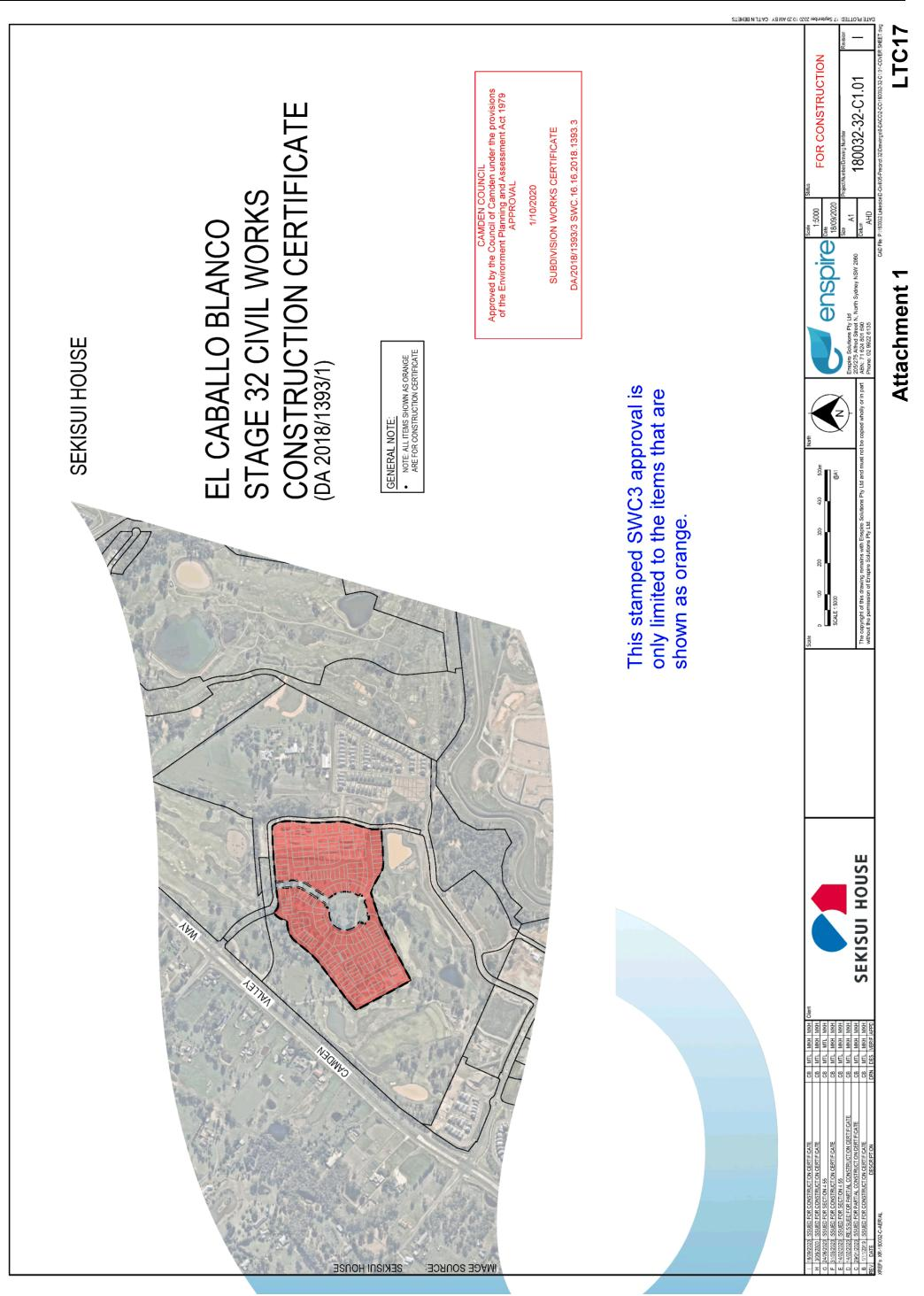
This recommendation has been resolved by a Council Officer under Delegated Authority.

RECOMMENDED

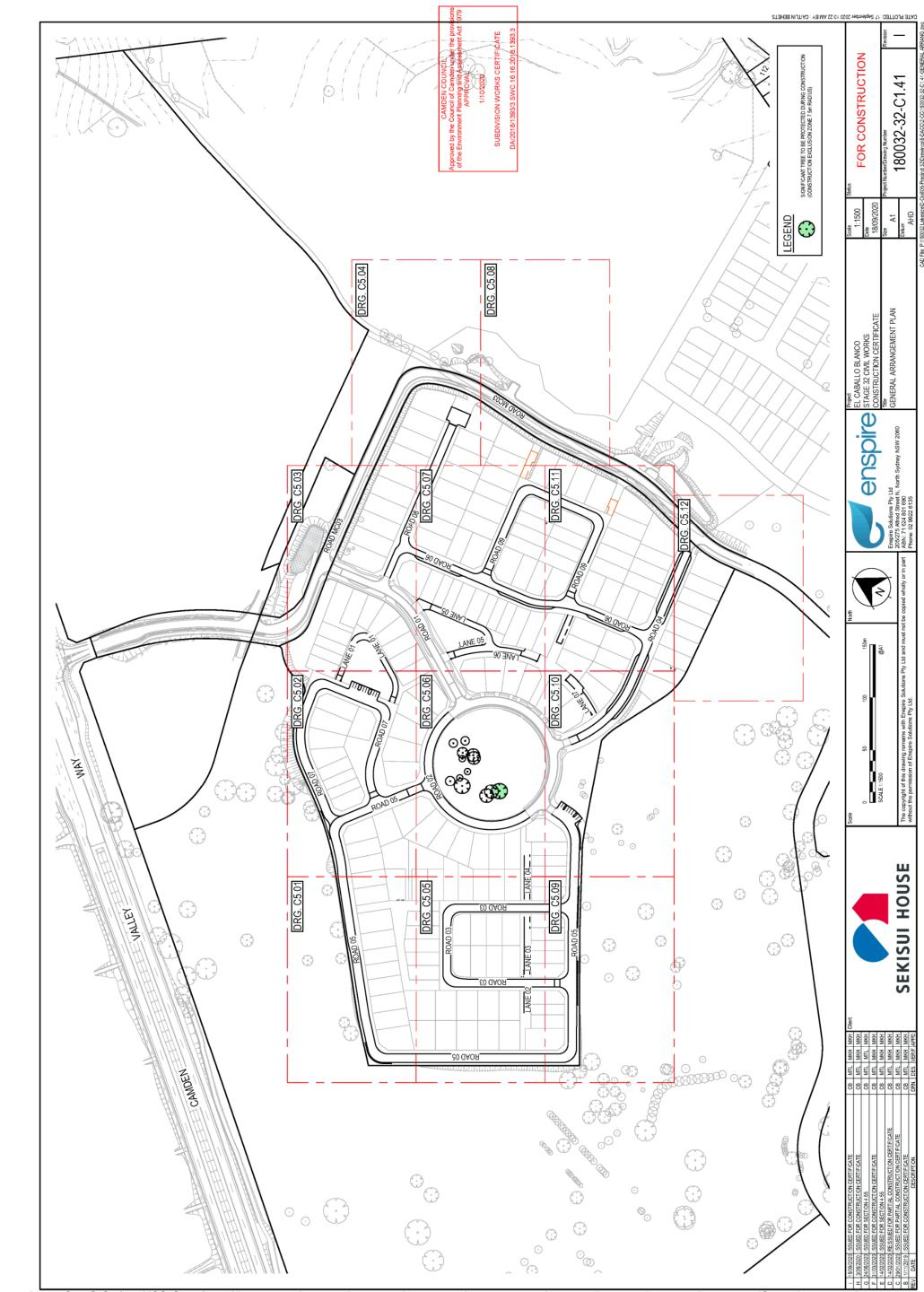
That Council receives and notes the report on 13 Lady Josephine Grange, Gledswood Hills – Display Village – Signage, linemarking and devices.

ATTACHMENTS

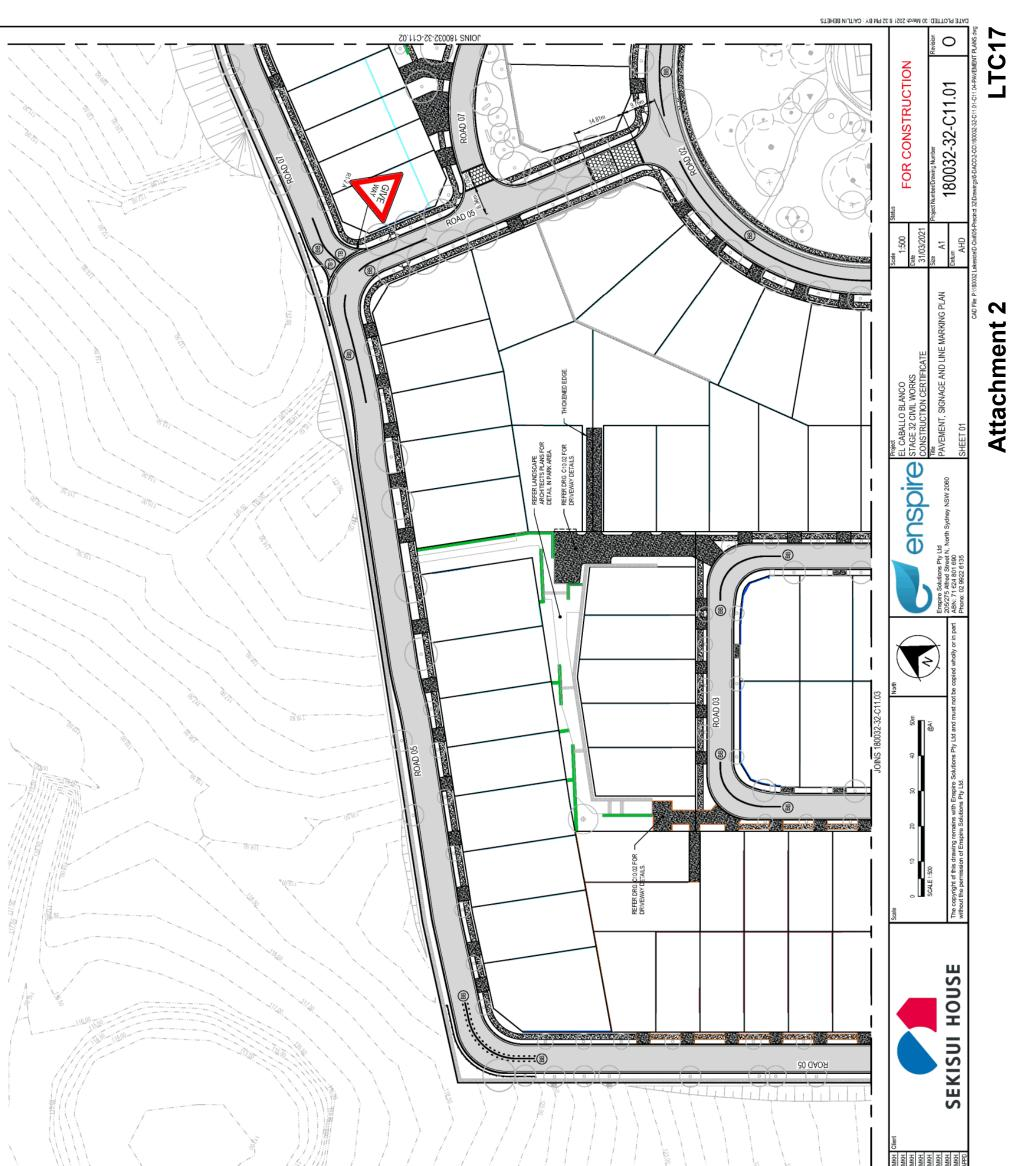
- 1. Attachment 1 Gledswood Hill display village
- 2. Attachment 2 Gledswood Hill display village
- 3. Attachment 3 Gledswood Hill display village



Attachment 1

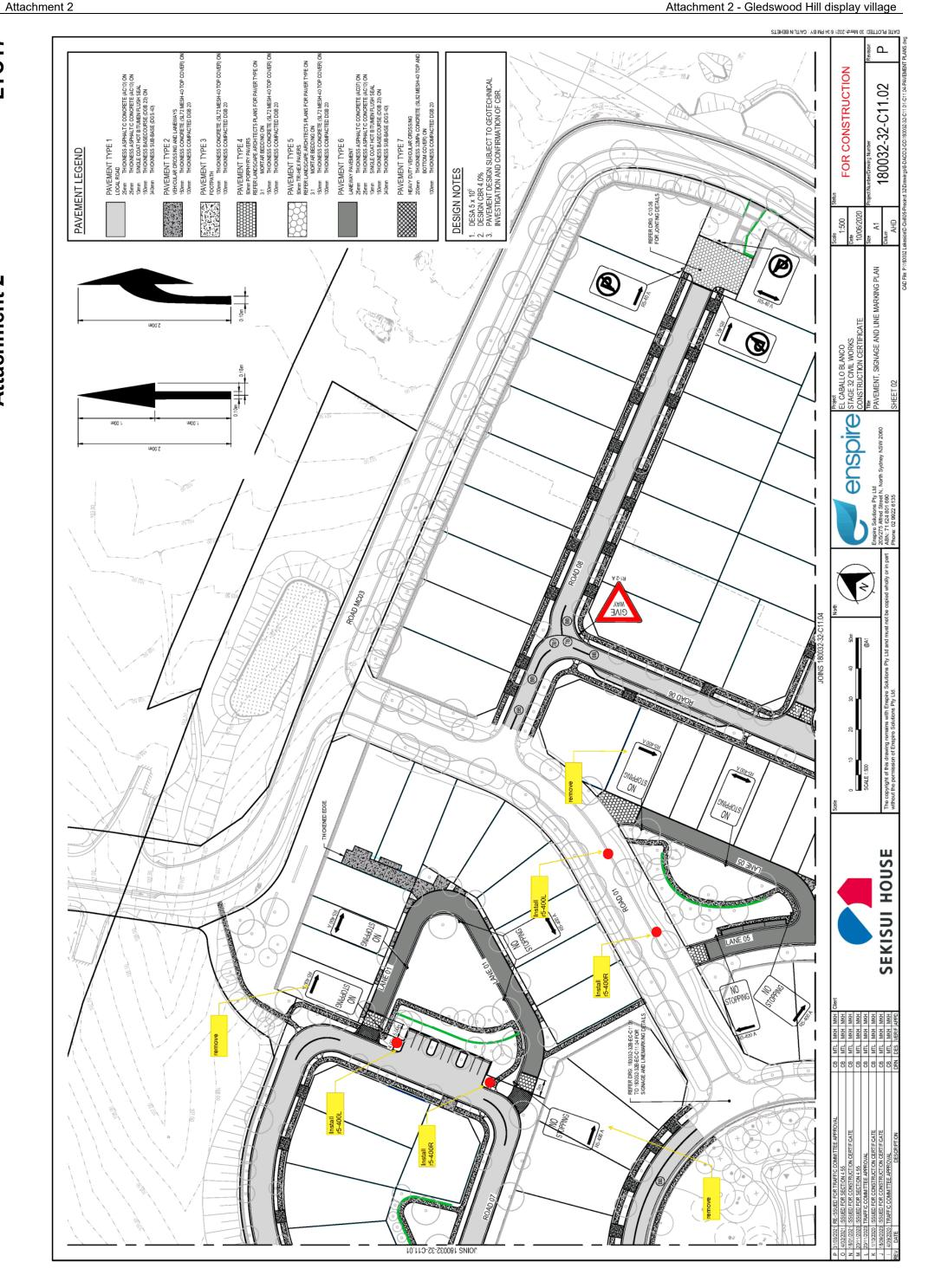


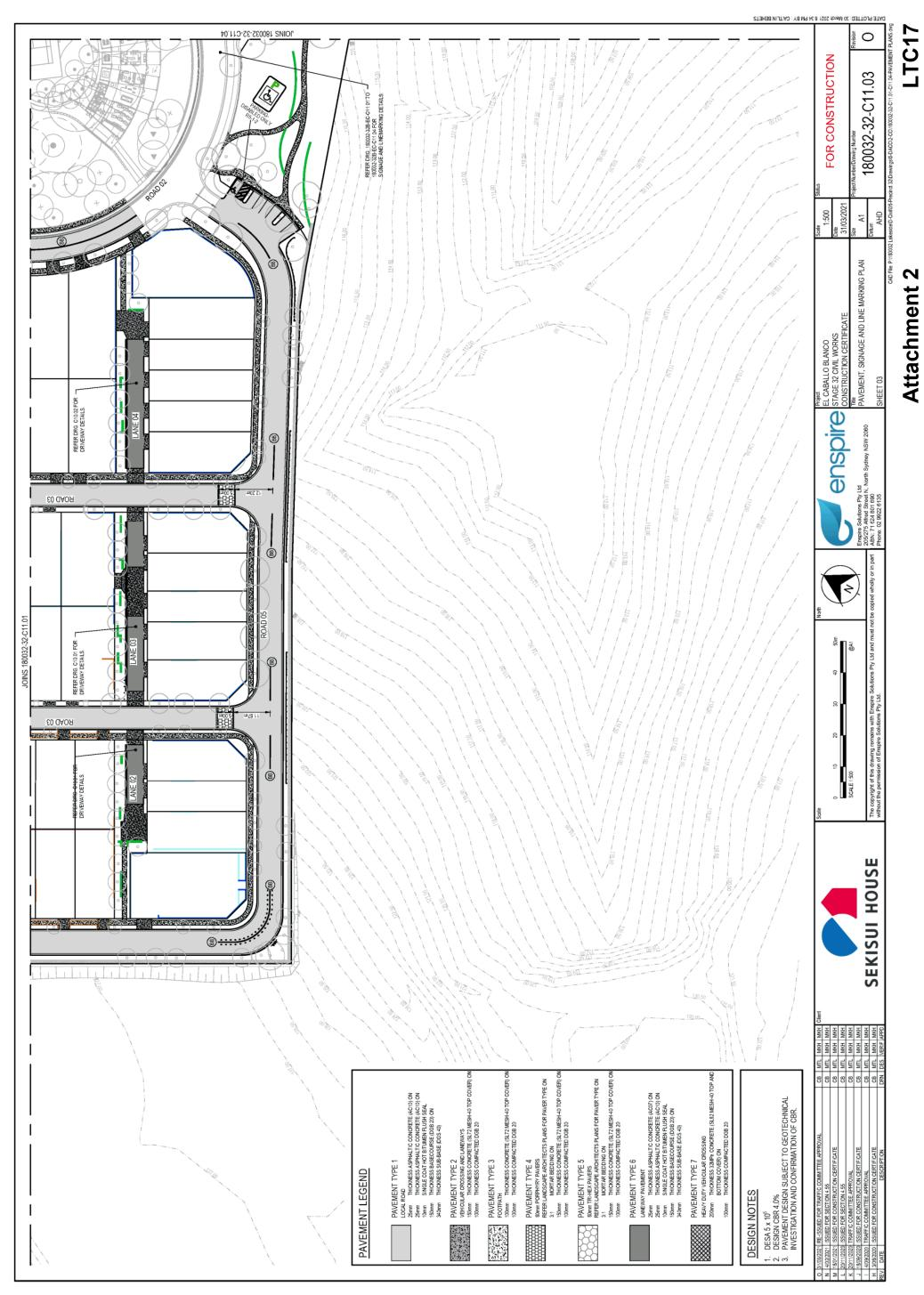
The state and th



/ / / [NO GR	NO (2	NO	NO (HE		100 CINK &		CB MTL MKH CB MTL MKH		CB MTL MKH CB MTL MKH CB MTL MKH CB MTL WKH DRN. DES. VERIF./
and the second	PAVEMENT LEGEND PAVEMENT TYPE 1 COC4. ROAD Zemm THICKNESS ASPALITIC CONCRETE (ACID) CN Zemm THICKNESS ASPALITIC CONCRETE (ACID) CN	PAVEMENT TYPE 2 VEHOULAR CROSSING AND LAVEWAYS 150mm THICKNESS CONCRETE (SLT2 MESH 40 TOP COVE 100mm THICKNESS COMPACIED DGB 20	King Control C	PAVEMENT TYPE 4 Bomm PORPHYRY PAVERS Bomm PORPHYRY PAVERS Bomm PORPHYRY PAVERS 31 MARTING ARCHITECTS PLANS FOR PAVER TYPE C 31 MARTING CONDECTION CON 30 Mmm THICKNESS COMPACTED DGB 20 30 mm THICKNESS COMPACTED DGB 20	PAVEMENT TYPE 5 Binn TR-HEX PAVERS Binn TR-HEX PAVERS REFER LANDSCAFE ARCHITECTS PLANS FOR PAVER TYPE C 31 MORTING BEDING CM 33 MORTING SCONDERTE SLIZINESH40 TOP COVE 30 MIN THICKNESS COMPACTED DOE 20	PAVEMENT TYPE 6 LUNEWAY PAVEMENT LUNEWAY PAVEMENT IN THOOKESS ASPHALTC CONGETE (AC07) ON 25mm THOOKESS ASPHALTC CONGETE (AC07) ON 10mm SNOLE CONTHOT BITUMENT LUBI SEA 10mm THOOKESS SUBBASE (DOS 40) 340mm THOOKESS SUBBASE (DOS 40)	PAVEMENT TYPE 7 HEAVY DUTY VEHOLLAR CROSSING 200mm THICKIESS 23/MF CONCETE (\$L32 MESH-40 TOF 507TOM COVERS) ON 100mm THICKIESS COMPACITED DGB 20	DESIGN NOTES 1. DESA 5 x 10 ⁶ 2. DESIGN CBR 4.0% 3. PAVEMENT DESIGN SUBJECT TO GEOTECHNICAL INVESTIGATION AND CONFIRMATION OF CBR.	PROVAL	1801/2021 ISSUED FOR CONSTRUCTION CERTIFICATE 2011/2020 ISSUED FOR SECTION 4 55 2011/2020 TRAFFI C COMMITTEE APPROVAL	16/00/2020 ISSUED FOR CONSTRUCT NO GERTIFICATE 4/09/2020 TRAFFIC COMMITTEE APPROVAL 10/02/2020 ISSUED FOR CONSTRUCT NO GERTIFICATE DATE DATE DESCRIPTION

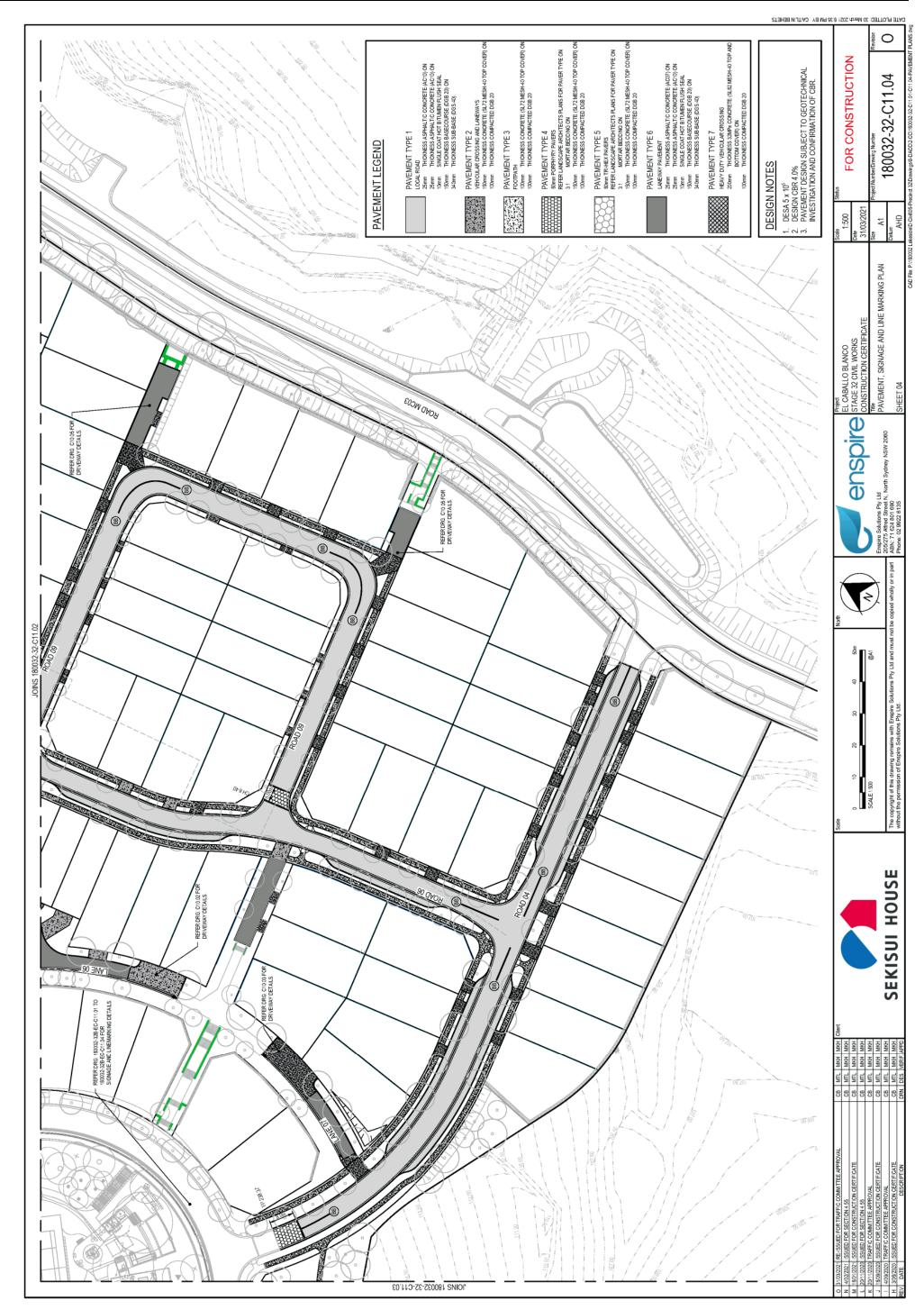


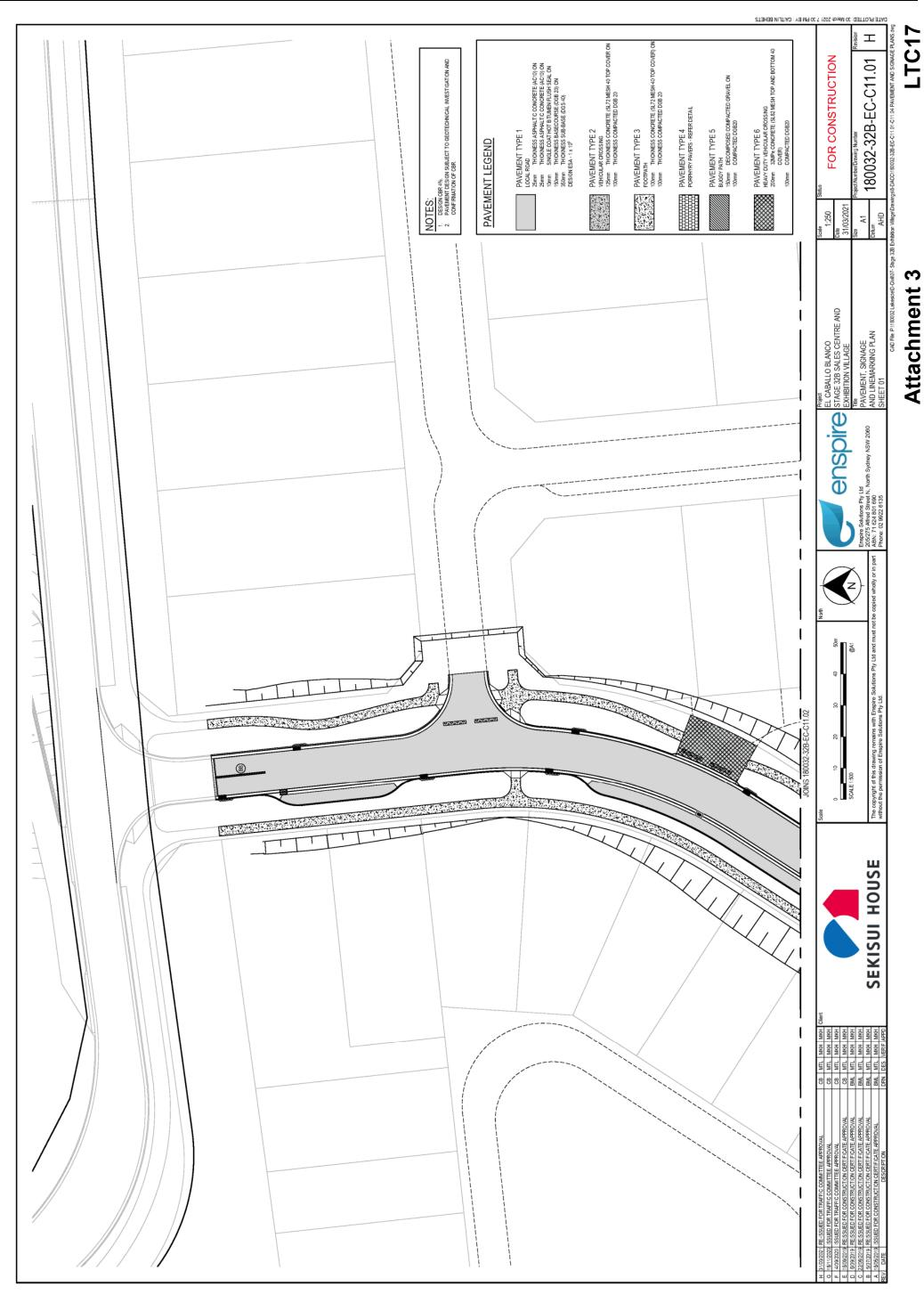






Attachment 2 - Gledswood Hill display village





Attachment 3 - Gledswood Hill display village



Attachment 3

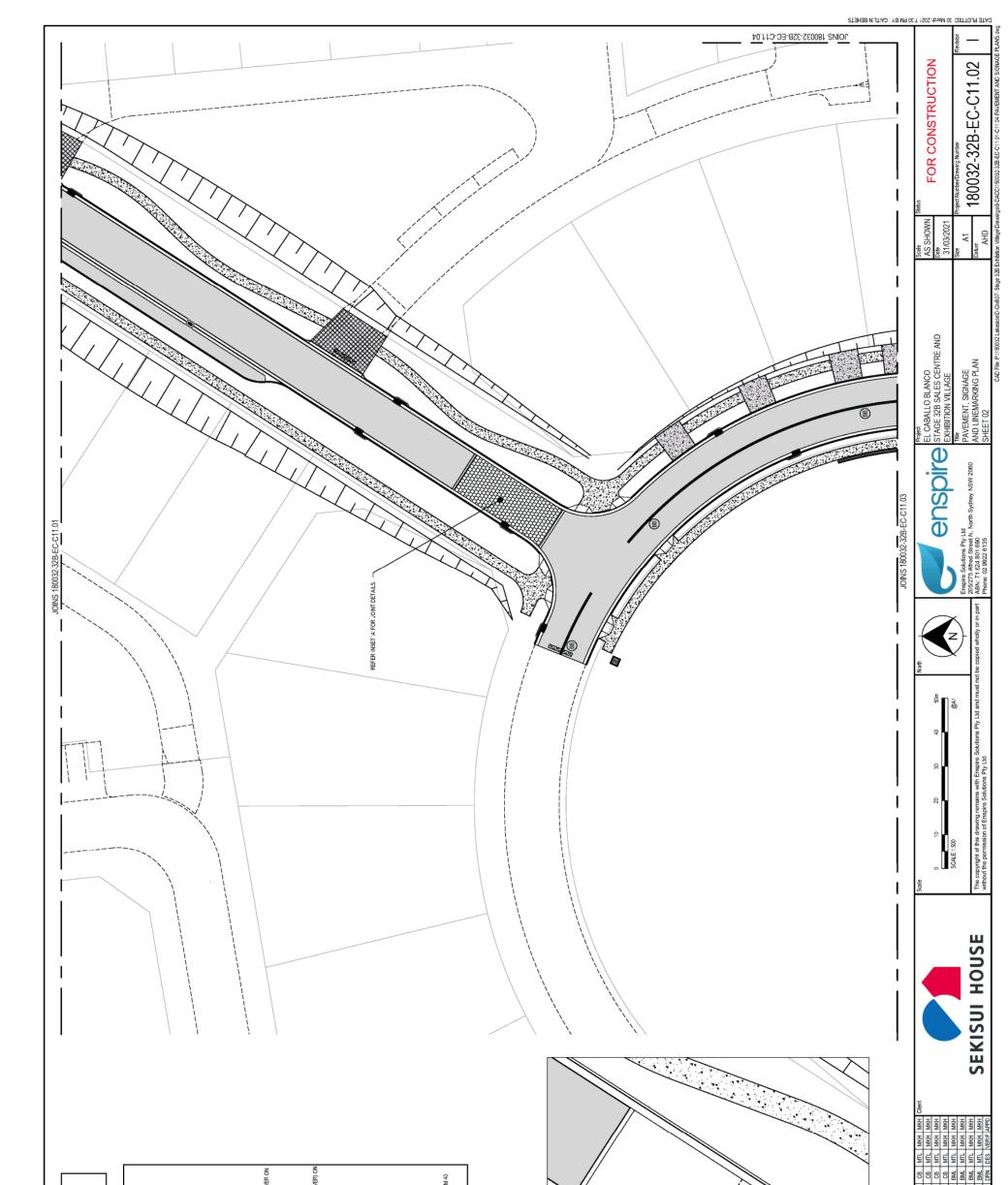
INSET 'A' SCALE 1:100

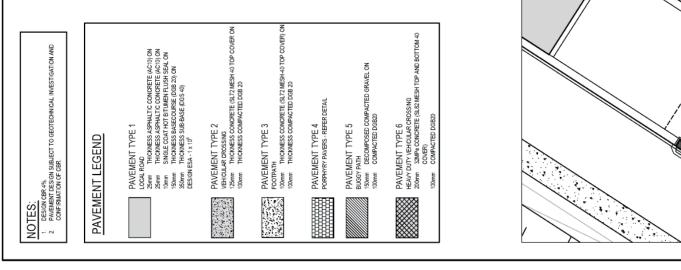
IED FOR CONSTRUCTION CERT FICATE APPR IED FOR CONSTRUCTION CERT FICATE APPR IED FOR CONSTRUCTION CERT FICATE APPR

TION CERTIFICATI

REIS

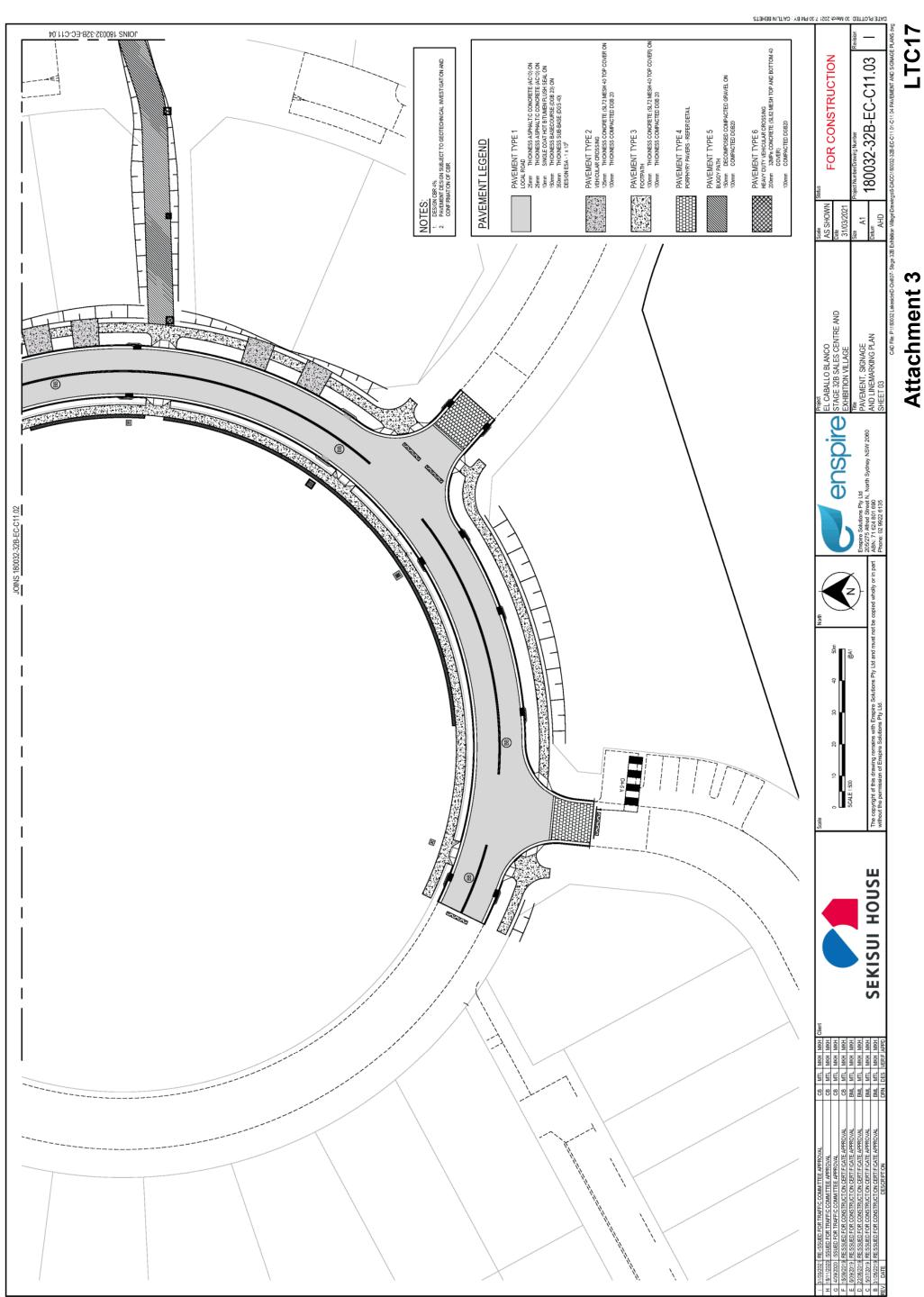
токшос



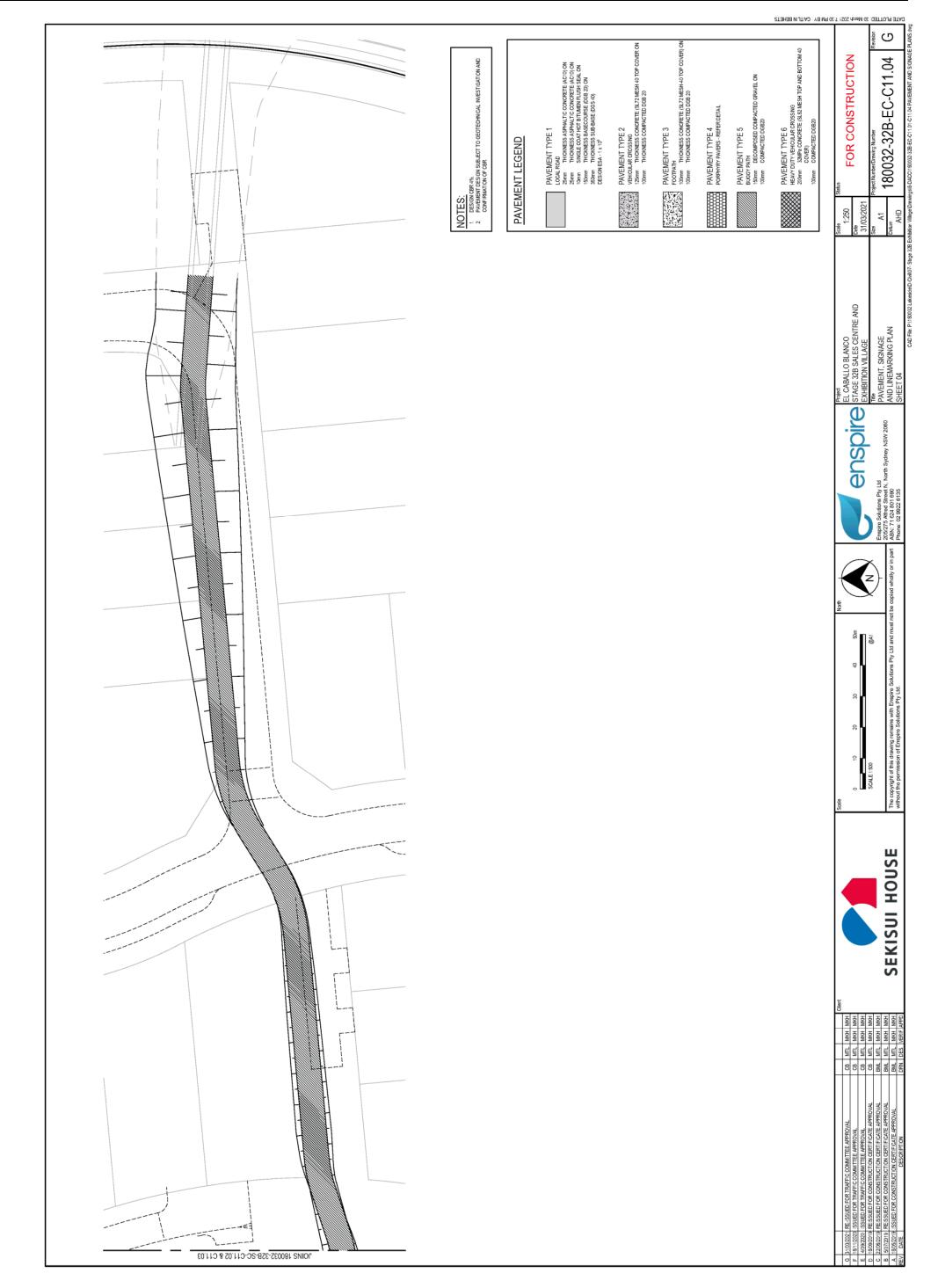




Attachment 3 - Gledswood Hill display village



Attachment 3 - Gledswood Hill display village



Attachment 3



SUBJECT: 50D & 50E RABY ROAD, GLEDSWOOD HILLS - SIGNAGE, LINEMARKING AND DEVICES

FROM:Director Community AssetsTRIM #:21/136880

ELECTRONIC MEETING ITEM DATE: 26 March 2021

PURPOSE OF REPORT

To document approval previously provided by the Local Traffic Committee through an Electronic Meeting for 50D & 50E Raby Road, Gledswood Hills – Signage, Linemarking and devices.

Signage and line marking plans have been received by Council for the construction of new roads associated with the development of 50D and 50E Raby Road, Gledswood Hills. The Location is highlighted on **Attachment 1**. This relates to the Development Application DA/2010/967/1

The Engineering Drawing No. 180032-ER-CC-C11.01, Rev. 7, 180032-ER-CC-C11.02, Rev.8, 180032-ER-CC-C11.03, Rev.7 prepared by Enspire Consulting provides details of the proposed signage and line marking (**Attachments 2**). The plans are considered to be in accordance with Austroads, Australian Standards and RMS supplements for the placement of regulatory signage and line marking.

Electronic Meeting Reference	Agreed recommendation of the Local Traffic Committee
2021/17	 The Local Traffic Committee recommends that Council, approves regulatory signs and line marking associated with the development of 50D and 50E Raby Road, Gledswood Hills as shown on the Engineering Drawing No. 180032-ER-CC-C11.01, Rev. 7, 180032-ER-CC-C11.02, Rev.8, 180032-ER-CC-C11.03, Rev.7 subject to: i. L1 marking on Ballandean Boulevard south of Raby Road intersection being replaced with C1 marking. ii. All signage being sign size A; iii. The installation being completed by the applicant at their cost; and iv. Street lighting levels for intersection and devices being in accordance with Australian Standard AS/NZS 1158, subject to further Council approval of the lighting design.

This recommendation was supported unanimously by the four voting members.

This recommendation has been resolved by a Council Officer under Delegated Authority.



RECOMMENDED

That Council receives and notes the report on 50D & 50E Raby Road, Gledswood Hills – Signage, linemarking and devices.

ATTACHMENTS

- 1. Attachment 1 Lakeside Entry
- 2. Attachment 2 Lakeside Entry



180032-ER-CC-C01.01

AHD A

:2000

enspire

E

SEKISUI HOUSE

ns Phy Ltd Street N, North Sydney NSW 2060 21 690

SEKISUI HOUSE

CAMDEN LAKESIDE PRECINCT 41 - ENTRY ROAD CONSTRUCTION CERTIFICATE

DA 2010/967/3

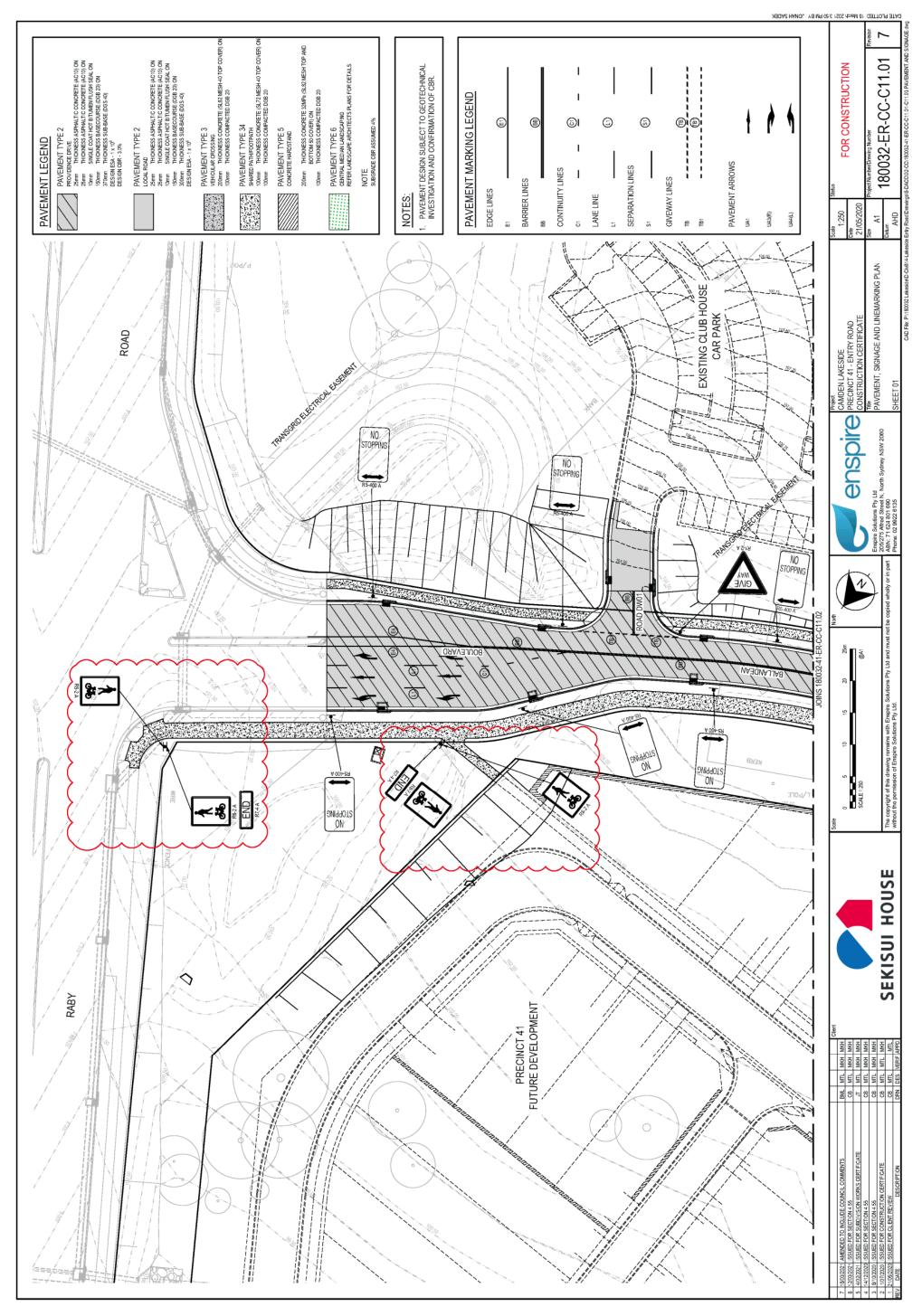
DRAWING SCHEDULE

DRAWING SCHEDULE	
DRAWING NUMBER	DESCRIPTION
180032-41-ER-CC-C01.01	OOVER SHEET AND DRAWING SCHEDULE
180032-41-ER-CC-C01.21	GENERAL NOTES AND LEGENDS SHEET 01
180032-41-ER-CC-C01.22	GENERAL NOTES AND LEGENDS SHEET 02
180032-41-ER-CC-C01.41	GENERAL ARRANGEMENT PLAN
180032-41-ER-CC-C02.21	ALIGNMENT CONTROL PLAN
180032-41-ER-CC-C03.01	EROSION AND SEDIMENTATION CONTROL PLAN - SHEET 01
180032-41-ER-CC-C03.02	EROSION AND SEDIMENTATION CONTROL PLAN - SHEET 02
180032-41-ER-CC-C03.21	EROSION AND SEDIMENTATION CONTROL DETAILS
180032-41-ER-CC-C04.01	CUT AND FILL PLAN
180032-41-ER-CC-C05.01	SITEWORKS AND STORMWATER PLAN SHEET OF
180032-41-ER-CC-C05.02	SITEWORKS AND STORMWATER PLAN SHEET 02
180032-41-ER-CC-C05.03	SITEWORKS AND STORMMATER PLAN SHEET 03
	DILETORIA AND STOMMALEN FON STELLAT
180032-41-ER-CC-C01.01	ROAD LONGTUDINAL SECTIONS
180032-41-ER-CC-C08.01	ROAD CROSS SECTIONS - SHEET 01
18003241-ER-CC-C08.02	ROAD CROSS SECTIONS - SHEET 02
180032-41-ER-CC-C08.03	ROAD CROSS SECTIONS - SHEET 03
180032-41-ER-CC-C08.04	ROAD CROSS SECTIONS - SHEET 04
180032-41-ER-CC-C08.05	ROAD CROSS SECTIONS - SHEET 05
180032-41-ER-CC-C09.01	ROAD INTERSECTION PLANS AND KERB RETURN PROFILES - SHEET OF
180032-41-ER-CC-C09.02	ROAD INTERSECTION PLANS AND KERB RETURN PROFILES - SHEET 02
180032-41-ER-CC-C09.03	ROAD INTERSECTION PLANS AND KERB RETURN PROFILES - SHEET 03
180032-41-ER-CC-C09.04	ROAD INTERSECTION PLANS AND KERB RETURN PROFILES - SHEET 04
180032-41-ER-CC-C11.01	PAVEMENT, SIGNAGE AND LINEMARKING PLAN SHEET 01
180032-41-ER-CC-C11.02	PAVEMENT, SIGNAGE AND LINEMARKING PLAN SHEET 02
180032-41-ER-CC-C11.03	PAVEMENT, SIGNAGE AND LINEMARKING PLAN SHEET 03
180032-41-ER-CC-C14.01	SITEWORKS DETAILS
180032-41-ER-CC-C17.01	STORMWATER LONGITUDINAL SECTIONS - SHEET 01
180032-41-ER-CC-C17.02	STORMWATER LONGITUDINAL SECTIONS - SHEET 02
180032-41-ER-CC-C17.03	STORMWATER LONGITUDINAL SECTIONS - SHEET 03
180032-41-ER-CC-C17.03	STORMWATER LONGITUDINAL SECTIONS - SHEET 04
180032-41-ER-CC-C18.01	STORMWATER DETAILS - SHEET 01
180032-41-ER-CC-C18.02	STORMWATER DETAILS - SHEET 02
180032-41-ER-CC-C18.03	STORMWATER DETAILS - SHEET 03
180032-41-ER-CC-C20.01	PRE-DEVELOPMENT CATCHMENT PLAN
180032-41-ER-CC-C20.11	POST-DEVELOPMENT CATCHMENT PLAN
180032-41-ER-CC-C21.01	STORMWATER DRAINAGE DATA TABLES - SHEET 01
180032-41-ER-CC-C21.02	STORMWATER DRAINAGE DATA TABLES - SHEET 02
180032-41-ER-CC-C21.03	STORMWATER DRAINAGE DATA TABLES - SHEET 03
180032-41-ER-CC-C21.04	STORMWATER DRAINAGE DATA TABLES - SHEET 04
180032-41-ER-CC-C22.01	TURNING PATH PLAN SHEET OF
180032-41+ER-CC-C22.02	TURNING PATH PLAN SHEET 02
180032-41-ER-CC-C22.03	TURNING PATH PLAN SHEET 03

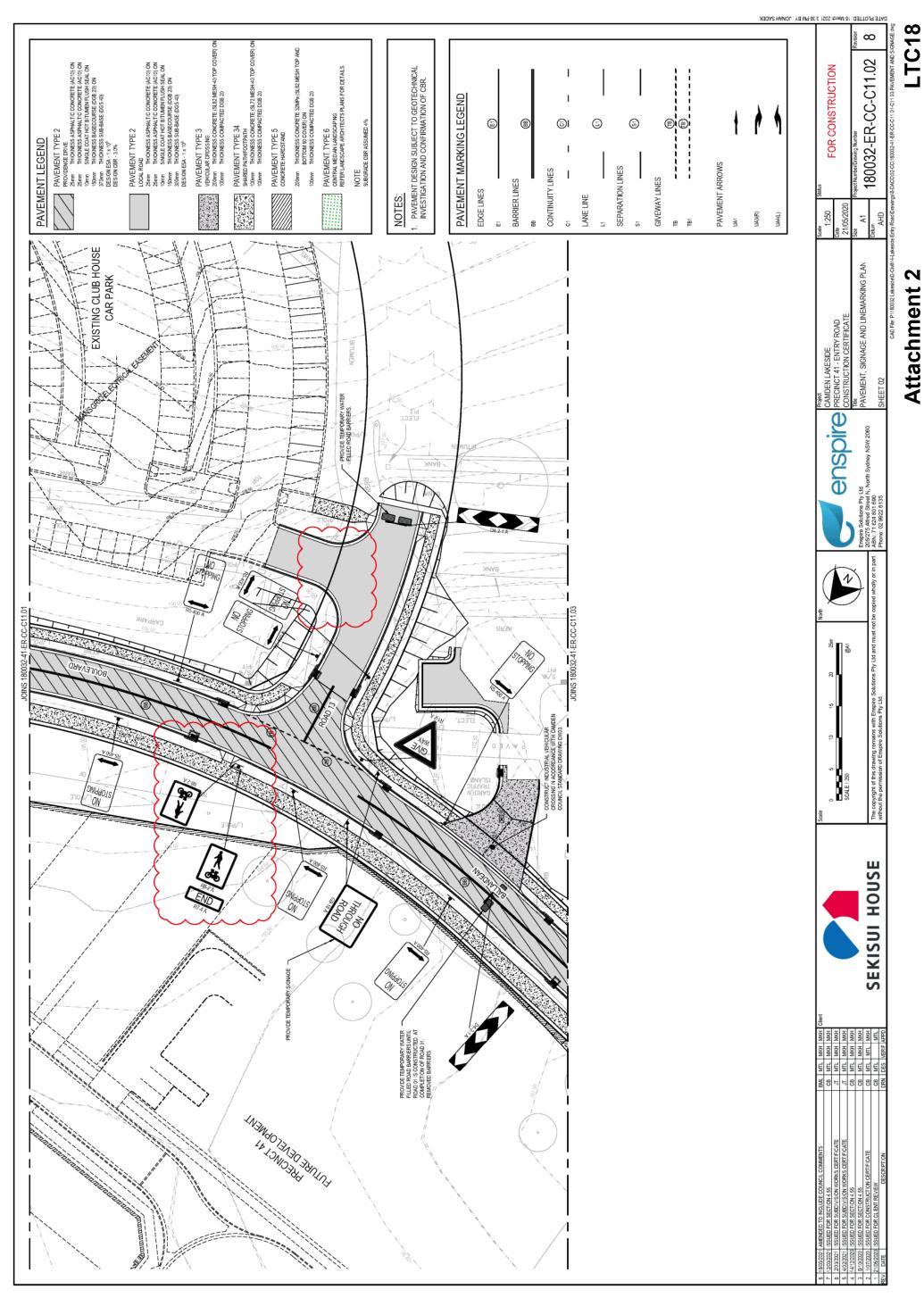




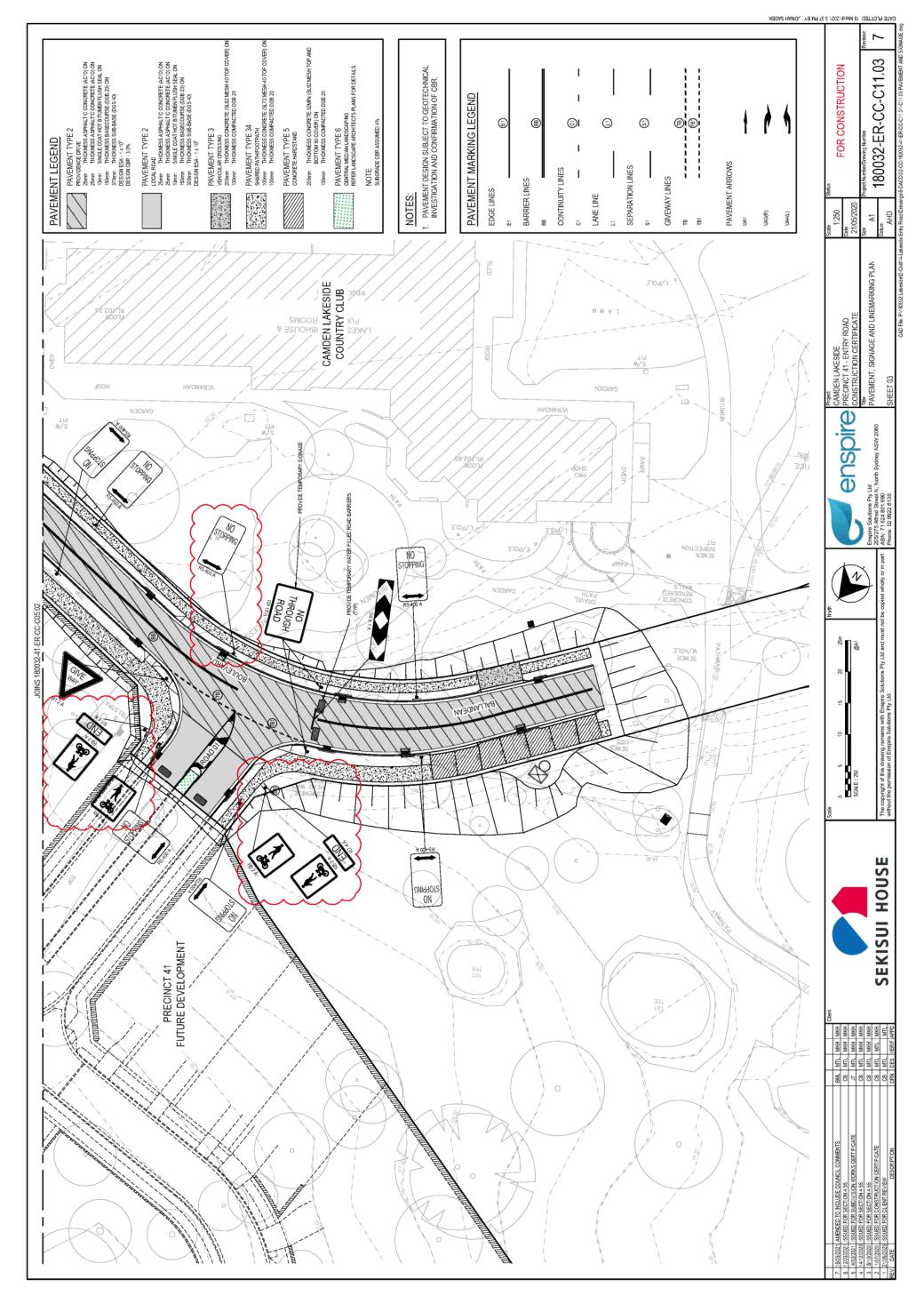












Attachment 2 - Lakeside Entry



LOCAL TRAFFIC COMMITTEE

LTC19

SUBJECT: BANGOR TERRACE, COBBITTY - ARCADIAN HILLS, STAGE 8 - SIGNAGE, LINEMARKING AND DEVICES

FROM:Director Community AssetsTRIM #:21/136909

ELECTRONIC MEETING ITEM DATE: 19 February 2021

PURPOSE OF REPORT

To document approval previously provided by the Local Traffic Committee through an Electronic Meeting for Bangor Terrace, Cobbitty Arcadian Hills, Stage 8 – Signage, Linemarking and devices.

A signage and line marking plan has been received by Council for the construction of new roads associated with Arcadian Hills, Stage 8 in Cobbitty. The Location is highlighted on **Attachment 1**. This relates to the Development Application number: DA/2017/234/1.

The Engineering Drawing No. 302, Rev. 2 (Project No. 16-003208) prepared by Calibre Consulting provides details of the proposed signage and line marking (**Attachments 2**). The plan is considered to be in accordance with Austroads, Australian Standards and RMS supplements for the placement of regulatory signage and line marking.

Electronic Meeting Reference	Agreed recommendation of the Local Traffic Committee
2021/18	The Local Traffic Committee recommends that Council, approves regulatory signs and line marking associated with the development of Arcadian Hills, Stage 8 in Cobbitty as shown on the Engineering Drawing No. 302, Rev. 2 (Project No. 16-003208) subject to:
	 i. The installation being completed by the applicant at their cost; and ii. Street lighting levels for intersection and devices being in accordance with Australian Standard AS/NZS 1158, subject to further Council approval of the lighting design.

This recommendation was supported unanimously by the four voting members.

This recommendation has been resolved by a Council Officer under Delegated Authority.



RECOMMENDED

That Council receives and notes the report on Bangor Terrace, Cobbitty - Arcadian Hills, Stage 8 – Signage, linemarking and devices.

ATTACHMENTS

- 1. Attachment 1 Arcadian Hills Stage 8 Supporting Document
- 2. Attachment 2 Arcadian Hills Stage 8 Supporting Document



LOCAL TRAFFIC COMMITTEE

LTC20

SUBJECT:CIVIC WAY, ORAN PARK - SIGNAGE, LINEMARKING AND DEVICESFROM:Director Community AssetsTRIM #:21/136944

ELECTRONIC MEETING ITEM DATE: 15 January 2021

PURPOSE OF REPORT

To document approval previously provided by the Local Traffic Committee through an Electronic Meeting for Civic Way, Oran Park – Signage, Linemarking and Devices.

A signage and line marking plan has been received by Council for the construction of new roads associated with the subdivision in Oran Park, Tranche 29. The Location is highlighted on **Attachment 1**. This relates to the Development Application number: DA/2018/1506/1.

The Engineering Drawing No. 702, Rev. 4 (Project Number: L06002.61C) prepared by Calibre Consultants provides details of the proposed signage and line marking (**Attachments 2**). No Stopping restrictions has been proposed on the eastern side of Road No.2941 as part of the Rural Fire Service (RFS) condition. This is to ensure a fire truck can access the water main for the fire suppression.. The plan is considered to be in accordance with Austroads, Australian Standards and RMS supplements for the placement of regulatory signage and line marking.

Electronic Meeting Reference	Agreed recommendation of the Local Traffic Committee
2021/19	 The Local Traffic Committee recommends that Council, approves regulatory signs and line marking associated the subdivision in Oran Park, Tranche 29 as shown on the Engineering Drawing No. 702, Rev. 4 (Project Number: L06002.61C) subject to: 1. The installation being completed by the applicant at their cost; 2. All signage being sign size A; and 3. Street lighting levels for the turning head being in accordance with Australian Standard AS/NZS 1158, subject to further Council approval of the lighting design.

This recommendation was supported unanimously by the four voting members.

This recommendation has been resolved by a Council Officer under Delegated Authority.



RECOMMENDED

That Council receives and notes the report on Civic Way, Oran Park – Signage, Linemarking and Devices.

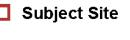
ATTACHMENTS

- 1. Attachment 1 Civic Way
- 2. Attachment 2 Civic Way



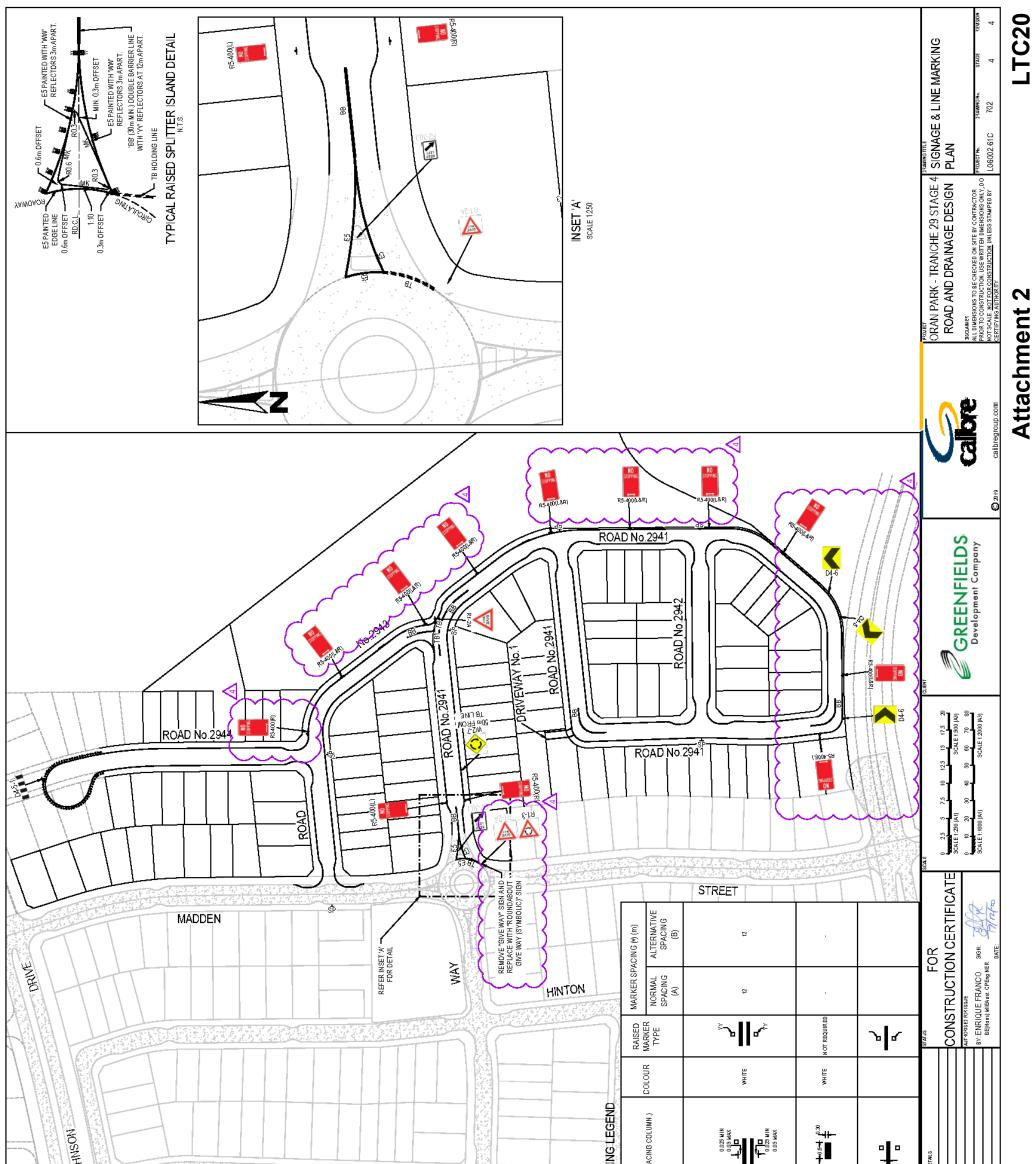


Camden Council 70 Central Ave ORAN PARK NSW 2570 Telephone: 02 4654 7777 Fax: 02 4654 7829 Emeil: <u>mail@camden.nsw.gov.au</u>



Map Scale: 1:9028 Projection: GDA94 / MGA zone 56 Date: 14/01/2021 11:35 AM DISCLAIMER: This map has been prepared from Council records by the Land Information Section. If you intend to rely on this information you should have it verified first. Camden Council accepts no responsibility for any errors or omissions. This map should not be reproduced without the permission of Camden Council.

This is the report submitted to the Local Traffic Committee held on 4 May 2021 - Page 107



TDICK	Siens Siens 142.2 EINEMARKIN	DIMENSIONS (m) (FOR DIMENSIONS SHOWN * SEE MARKER SPACI		>┿╍┿╍┿╍┿╍┿╍┿╍┿╍┿╍┿		MINITY 2014 10/00/2019 10/07/2020 1539/2020 1539/2020 1539/2020 1539/2020 1539/2020 1539/2020 1539/2020 1539/2020 1539/2020 1539/2020 1539/2020 1539/2020 1539/2020 1539/2020 1539/2020 1539/2020 1539/2020 1539/2020 1539/2020 1539/2020 1539/2020 1539/2020 1539/2020 1539/2020 1539/2020 1539/2020 1539/2020 1539/2020 1539/2020 1539/2020 1539/2020 1539/2020 1539/2020 1539/2020 1539/2020 1539/2020 1539/2020 1539/2020 1539/2020 1539/2020 1539/2020 1539/2020 1539/2020 1539/2020 1539/2020 1539/2020 1539/2020 1539/2020 1539/2020 1539/2020 1539/2020 1539/2020 1539/2020 1539/2020 1539/2020 1539/2020 1539/2020 1539/2020 1539/2020 1539/2020 1539/2020 1539/2020 1539/2020 1539/2020 1539/2020 1539/2020 1539/2020 1539/2020 1539/2020 1539/2020 1539/2020 1539/2020 1539/2020 1539/2020 1539/2020 1539/2020 1539/2020 1539/2020 1539/2020 1539/2020 1539/2020 1539/2020 1539/2020 1539/2020 1539/2020 1539/2020 1539/2020 1539/2020 1539/2020 1539/2020 1539/2020 1539/2020 1539/2020 1539/2020 1539/2020 1539/2020 1539/2020 1539/2020 1539/2020 1539/2020 1539/2020 1539/2020 1539/2020 1539/2020 1539/2020 1539/2020 1539/2020 1539/2020 1539/2020 1539/2020 1539/2020 1539/2020 1539/2020 1539/2020 1539/2020 1539/2020 1539/2020 1539/2020 1539/2020 1539/2020 1539/2020 1539/2020 1539/2020 1539/2020 1539/2020 1539/2020 1539/2020 1539/2020 1539/2020 1539/2020 1539/2020 1539/2020 1539/2020 1539/2020 1539/2020 1539/2020 1539/2020 1539/2020 1539/2020 1539/2020 1539/2020 1539/2020 1539/2020 1539/2020 1539/2020 1539/2020 1539/2020 1539/2020 1539/2020 1539/2020 1539/2020 1539/2020 1539/2020 1539/2020 1539/2020 1539/2020 1539/2020 1539/2020 1539/2020 1539/2020 1539/2020 1539/2020 1539/2020 1539/2020 1539/2020 1539/2020 1539/2020 1539/2020 1539/2020 1539/2020 1539/2020 1539/2020 1539/2020 1539/2020 1539/2020 1539/2020 1539/2020 1539/2020 1539/2020 1539/2020 1539/2020 1539/2020 1539/2020 1539/2020 1539/2020 1539/2020 1539/2020 1539/2020 1539/2020 1539/2020 1539/2020 1539/2020 1539/2020 1539/2020 1539/2020 1539/2020 1539/2020 1539/2020 1539/2020 1539/2020 1539/2020 10
CMIC	NOTE PROVIDE STREET NAMES SIGNS TO COUNCL SPECEFICATIONS ALL LINE MARKING TO AS 1742.2	nse	 I. I. REPLACES DIVIDING DIVIDING REFRAKTIONI HIE REFRAKTED SUHT DISTANCE FOR BOTH DIRECTORS OR OR APPROACHTO MEDMINISLAND APPROACHTO MEDMINISLAND APPROACHTES TO A PEGESTRIAN 	GNE WAY LINE JUSED WITH SKANS)		and the factor of the factor o
	Бан	LINE	B	TB	E5	



LOCAL TRAFFIC COMMITTEE

SUBJECT:PORRENDE STREET, NARELLAN - TEMPORARY NO STOPPING
RESTRICTIONSFROM:Director Community AssetsTRIM #:21/136996

ELECTRONIC MEETING ITEM DATE: 26 February 2021

PURPOSE OF REPORT

To document approval previously provided by the Local Traffic Committee through an Electronic Meeting for Porrende Street, Narellan – Temporary No Stopping Restrictions.

To complete road works with Stage 2 of the Narellan Sports Hub project, a section of Porrende Street at the roundabout will be closed to traffic from 8 March 2021 for two weeks, weather permitting. Council has agreed with Bunnings Narellan (whose main entrance if off this roundabout) to temporarily close their access. All Bunnings customers would therefore utilise the secondary access at the bend further south along Porrende Street and temporary parking restrictions are proposed to facilitate this arrangement.

Electronic Meeting Reference	Agreed recommendation of the Local Traffic Committee
2021/20	The Local Traffic Committee recommends that Council approves in Porrende Street, Narellan, No Stopping (r5-400 signage) restrictions on both sides of the bend adjacent to the Bunnings secondary access, to facilitate construction works for a temporary period from 8 th March 2021.

This recommendation was supported unanimously by the four voting members.

This recommendation has been resolved by a Council Officer under Delegated Authority.

RECOMMENDED

That Council receives and notes the report on Porrende Street, Narellan – Temporary No Stopping Restrictions.