

Local Traffic Committee Business Paper

Committee Meeting 4 August 2020

Microsoft Teams Meeting



LOCAL TRAFFIC COMMITTEE 04 August 2020

Dear Sir/Madam

You are advised that the next Local Traffic Committee is scheduled for 4 August 2020, commencing at 9.30am at Microsoft Teams Meeting.

Local Traffic Committee members are issued with a full set of business papers of proposed items with supportive information where required. Site inspections are recommended to help minimize the Committee's business and improve member's understanding of the issues reported in this Agenda.

Should you require and further information prior to the meeting please contact Council's Traffic Team on 4654 7777.

Your sincerely

Sandra Kubecka
DIRECTOR COMMUNITY ASSETS

Background

Transport for NSW (TfNSW) is legislated as the Authority responsible for the control of traffic on all NSW Roads. In order to deal with the large number and range of traffic related matters, TfNSW has delegated certain aspects of the control of traffic on local roads to Council (under the Transport Administration Act 1988). To exercise this delegation, Councils must establish a Local Traffic Committee (LTC) and obtain the advice of the TfNSW and NSW Police.

Role of the Committee

The LTC is primarily a technical review and advisory committee which considers the technical merits of proposals and ensures that current technical guidelines are considered. It provides recommendations to Council on traffic and parking control matters and the provision of traffic control facilities and prescribed traffic control devices for which Council has delegated authority. The Committee also advises on traffic matters arising from development applications (regulatory signage and line marking only), special events and road safety issues.

Committee Delegations

The LTC has no decision-making powers. Council must refer all traffic related matters to the Local Traffic Committee prior to exercising its delegated functions. Matters related to State Roads or functions that have not been delegated to Council must be referred directly to the TfNSW or relevant organisation.

The Committee provides recommendations to Council. Council is not bound by the advice of its LTC. Council can choose not to proceed with a recommendation of the Local Traffic Committee by not endorsing it at a Council Meeting where the minutes are presented.

Should Council wish to act contrary to the advice of the Committee or if that advice is not supported unanimously by the Committee members, Council must write to both the TfNSW and NSW Police, who may then choose to appeal to the Regional Traffic Committee within 14 days.

Committee Membership

The LTC is made up of four formal voting members. The members are as follows:

- one representative of Council as nominated by Council;
- one representative of the NSW Police from each Local Area Command (LAC) within the LGA;
- one representative from the TfNSW; and
- the local State Member(s) of Parliament (MP) or their nominee.

Where the Council area is represented by more than one MP or covered by more than one Police LAC, representatives are only permitted to vote on matters within their electorate or LAC.

The role of the four voting members is to:

- review the information provided to the committee.
- advise whether or not the technical justification of facilities meet the relevant guidelines and standards (facilities include lines, signs and devices).
- ensure that the recommendations conform to the matters being referred to and should be recommended for Council to endorse.

In relation to this:

- I. The council representatives and Local Members of Parliament (or representative) typically consider the interests of Council and its constituents. Both representatives on the Committee provide valued local knowledge.
- II. The Transport for NSW (TfNSW) representative provides advice on compliance of the matters with regards to various standards and guidelines.
- III. The NSW Police representative provides input on implications for the road network, particularly where a proposal may affect road safety.

The Committee may also have additional informal (non-voting) advisors. These may include:

- Council Officers
- Chamber of Commerce representatives
- Bus Operator representatives
- Other representatives as determined from time to time.

The informal advisors are not required to attend every LTC meeting. Their attendance is only necessary when items appear on the Agenda which affect their area of expertise or responsibility. The informal advisors are not entitled to a vote.

Please note there is no public gallery for these meetings.

LTC Business Paper

Council is responsible for preparing an LTC agenda and circulates to all formal members and informal advisors of the committee approximately one week prior to the meeting. This will allow members to fully consider the issues and determine their response on each item.

Council encourages each member of the LTC to undertake a site visit prior to considering any proposal. Site visits may be undertaken individually or organised with Council's Traffic Engineer(s).

COMMON ABBREVIATIONS

BCA Building Code of Australia CC Construction Certificate

CLEP Camden Local Environmental Plan

CP Contributions Plan

CRSO Community and Road Safety Officer

DA Development Application
DCP Development Control Plan

DPIE Department of Planning, Industry & Environment

EEP Enhanced Enforcement Programs
EIS Environmental Impact Statement

EP&A Act Environmental Planning & Assessment Act

GLS Graduated Licensing Scheme
LEP Local Environmental Plan
LAP Local Approvals Policy

LBR Log Book Run

LGA Local Government Area LTC Local Traffic Committee

PAMP Pedestrian Access and Mobility Plan
SEPP State Environmental Planning Policy
SETMP Special Event Transport Management Plan

SRA State Rail Authority "Rail Corp"

SREP Sydney Regional Énvironmental Plan

SSP School Safety Program TCP Traffic Control Plan

TIA Traffic Impact Assessment TMP Traffic Management Plan

TfNSW Transport for New South Wales, also commonly referred to as the

NSW Department of Transport

VPA Voluntary Planning Agreement



LTC15

LOCAL TRAFFIC COMMITTEE

ORDER OF BUSINESS - LOCAL TRAFFIC COMMITTEE

I would like	dgement of Country to acknowledge the traditional custodians of this land on which we meet ur respects to elders both past and present.
Present Apologies	
Confirm an	nd adopt Minutes of the Local Traffic Committee Meeting held 5 May 2020
Local Traff	ic Committee Tuesday 4 August 2020
LTC01	Business Arising From The Committee's Last Report5
MATTERS	OUTSTANDING
LTC02	Status Of Local Traffic Committee Recommendations And Actions 6
SIGNS, LII	NES & DEVICES
LTC03	Healy Avenue, Gregory Hills - Centreline Marking7
LTC04	Crest Road, Gledswood Hills - No Stopping Restrictions At Intersection With Glendiver Street
LTC05	The Casades, Mount Annan - No Stopping Restrictions At Intersection Wth The Waters
LTC06	Lone Pine Place, Smeaton Grange - Give Way Controls At Interseciton With Bluett Drive
PERMANE	ENT ITEMS
LTC07	Local Behavioural Programs24
LTC08	Permanent Items
ELECTRO	NIC MEETING ITEMS
LTC09	Cawdor Road, Camden - Breastscreen Van Suspension Of Parking Spaces In Onlsow Car Park
LTC10	Flaneur Avenue, Currans Hill - Signage, Linemarking And Devices35
LTC11	56 Byron Road, Leppington - Signage, Linemarking And Devices 41
LTC12	140 Heath Road, Leppington - Signage, Linemarking And Devices 47
LTC13	Richardson Road, Spring Farm - Bus Bay And Crossing 53
LTC14	749D Camden Valley Way, Catherine Fields - Signage, Linemarking And Devices

168 Heath Road, Leppington - Signage, Linemarking And Devices......... 65



LTC16	Metis Lane, Elderslie - Signage, Linemarking And Devices71
LTC17	36 & 46 Rickard Road And 35 & 45 Byron Road, Leppington - Signage, Linemarking And Devices
LTC18	Broughton Street / Menangle Road, Camden - Covid Testing Centre Special Event Traffic Management Plan
LTC19	Pleasant Circuit, Gledswood Hills - Signage, Linemarking And Devices
LTC20	18 Heath Road, Leppington - Signage, Linemarking And Devices 95
LTC21	Ingleburn Road And Heath Road, Leppington - Speed Limit Change 101
LTC22	Henrietta Drive, Spring Farm - Signage, Linemarking And Devices 104
LTC23	5 Luff Close, Oran Park - Signage, Linemarking And Devices 108
LTC24	Rickard Road, Leppington - Leppington Temporary Car Park - Signage And Marking Plan

BUSINESS WITHOUT NOTICE

DATE OF NEXT LOCAL TRAFFIC COMMITTEE MEETING - TUESDAY 1 SEPTEMBER 2020

INFORMAL ITEMS



LTC01

SUBJECT: BUSINESS ARISING FROM THE COMMITTEE'S LAST REPORT

FROM: Manager Traffic, Depot & Building Services

TRIM #: 20/226476

The Local Traffic Committee report dated 5 May 2020 was presented to the Council meeting on 23 June 2020. Council adopted the Local Traffic Committee's recommendations without amendment.

RECOMMENDED

That the adoption by Council of the Committee's recommendations dated 5 May 2020 be noted.



LTC02

SUBJECT: STATUS OF LOCAL TRAFFIC COMMITTEE RECOMMENDATIONS

AND ACTIONS

FROM: Manager Traffic, Depot & Building Services

TRIM #: 20/226526

Work instructions have been issued for recommendations of the Local Traffic Committee from the meeting on 5 May 2020.

RECOMMENDED

That the status report on outstanding Local Traffic Committee recommendations and actions be noted.



LTC03

SUBJECT: HEALY AVENUE, GREGORY HILLS - CENTRELINE MARKING

FROM: Manager Traffic, Depot & Building Services

TRIM #: 20/226011

PURPOSE OF REPORT

To seek Local Traffic Committee concurrence for the installation of centreline marking in Healy Avenue, Gregory Hills between Village Circuit and Bagnall Street.

BACKGROUND

Concerns have been raised regarding motorists driving at speed along Healy Avenue. Line marking is proposed to help address these concerns.

MAIN REPORT

Healy Avenue is a local collector road with residential frontages. It is 10.2 metres wide between Village Circuit and Bagnall Street. It has the general urban speed limit of 50km/h. Speed counts undertaken in 2019 revealed 85th percentile speeds of 56km/h eastbound and 58km/h westbound. An overview plan is provided in **Attachment 1**.

To address speeding concerns raised by residents, and encourage better diver behaviour, it is proposed to install a dashed centreline on the sections of Healy Avenue between Village Circuit and Bagnall Street as shown in **Attachments 2** and **3**. This treatment has been proven effective in other locations as it seeks to give motorists a perception of a reduced travel lane width, encouraging them to reduce speeds.

Consultation was undertaken with adjacent owners and occupants regarding the proposed centreline marking. Eight responses were received. Two respondents supported the proposal. Six respondents requested additional measures including speed humps or roundabout treatments at the intersection with O'Donnell Street and McKenzie Street. One of the six respondents also raised concern that some vehicles were not being parked against the kerb and may impact on the travel lane.

It is not proposed to implement speed humps as they generate noise and impact on residential amenity. Regarding roundabouts it is not proposed to install roundabouts at this stage. Regarding ensuring vehicles are parked against the kerb, future consideration could be given to edgeline marking but this is not considered warranted at this time, noting vehicles may cross the dashed line if required.

FINANCIAL AND ASSET MANAGEMENT IMPLICATIONS

It is proposed that the cost of the installation be funded from the TfNSW Block Grant (Traffic Facilities Component) for the 2020/21 financial year at an approximate cost of \$3,000.

CONCLUSION

Concerns have been raised about vehicles speeding in Healy Avenue and it is



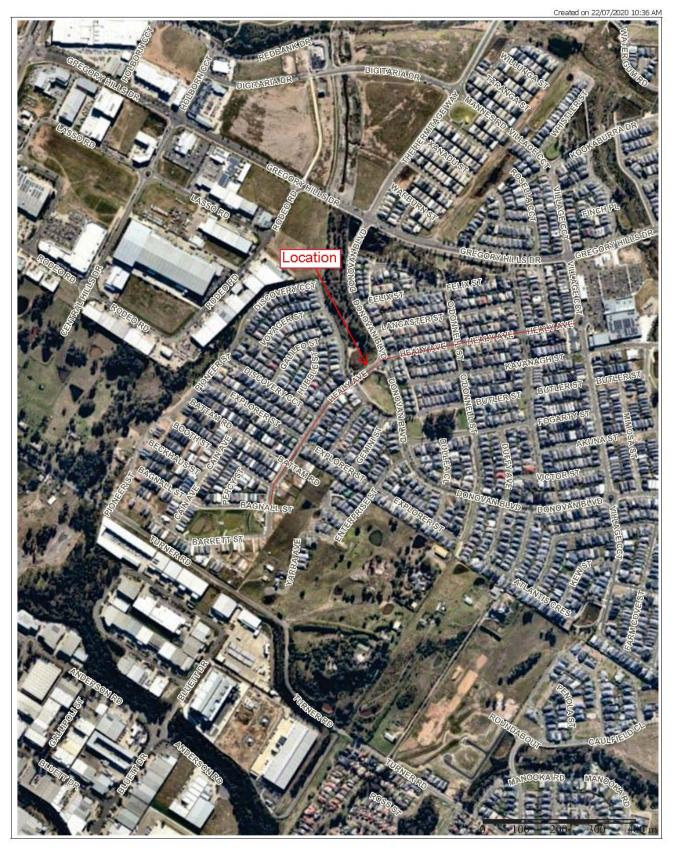
recommended that centreline markings are supported to address the concerns.

RECOMMENDED

The Local Traffic Committee recommends that Council approves in Healy Avenue, Gregory Hills, S1 centreline marking between Village Circuit and Bagnall Street.

ATTACHMENTS

- 1. Attachment 1 Location Plan
- 2. Attachment 2 Plan 1
- 3. Attachment 3 Plan 2







Subject Site

Healy Avenue, Gregory Hills


Camden Council 70 Central Ave ORAN PARK NSW 2570 Telephone: 02 48547777 Fax: 02 48547829 Email: mail@camden.nsw.gov.au

Map Scale: 1:9028 Projection: GDA94 / MGA zone 56 Date: 22/07/2020 10:36 AM



DISCLAIMER: This map has been prepared from Council records by the Land Information Section. If you intend to rely on this information you should have it verified first. Camden Council accepts no responsibility for any errors or omissions. This map should not be reproduced without the permission of Camden Council.









Camden Council 70 Central Ave ORAN PARK NSW 2570 Telephone: 02 48547777 Fax: 02 48547829 Email: mail@camden.nsw.gov.au



Subject Site

Healy Avenue, Gregory Hills Section 2

Map Scale: 1:2257
Projection: GDA94 / MGA zone 56
Date: 16/04/2020 11:25 AM



DISCLAIMER: This map has been prepared from Council records by the Land Information Section. If you intend to rely on this information you should have it verified first. Camden Council accepts no responsibility for any errors or omissions. This map should not be reproduced without the permission of Camden Council.



LTC04

SUBJECT: CREST ROAD, GLEDSWOOD HILLS - NO STOPPING RESTRICTIONS

AT INTERSECTION WITH GLENDIVER STREET

FROM: Manager Traffic, Depot & Building Services

TRIM #: 20/227208

PURPOSE OF REPORT

To seek Local Traffic Committee concurrence for the installation of No Stopping restrictions at Glendiver Street / Crest Road intersection, Gledswood Hills.

BACKGROUND

Concern has been raised regarding vehicles parking too close to the intersection which restricting intersection sight distances. Formal parking restrictions are proposed to address this.

MAIN REPORT

Glendiver Street and Crest Road are both local roads with a default speed limit of 50km/h. This four-way intersection is controlled by a Give Way signs and linemarking on the Glendiver Street legs.

Council has received concerns regarding motorists parking up close to the intersection, thereby limiting intersection sight distances which has been observed on site. It is proposed to implement No Stopping signage to reinforce restrictions at all approaches to the intersection as shown in **Attachment 1**. This would help ensure the intersection is kept clear of a parked vehicles at all times.

Consultation was undertaken with adjacent owners and occupants regarding the proposed No Stopping restrictions. Three responses were received and they were in favour of the proposal.

FINANCIAL AND ASSET MANAGEMENT IMPLICATIONS

It is proposed that the cost of the signage be funded from the TfNSW Block Grant (Traffic Facilities Component) for the 2020/21 financial year at an estimated cost of \$800

CONCLUSION

Following concerns about vehicles parking close to the intersection of Glendiver Street and Crest Road, impacting on traffic flow and safety, it is recommended that the Committee supports the installation of No Stopping restrictions.

RECOMMENDED

Tthe Local Traffic Committee recommends: Council to approves at the intersection of Glendiver Street and Crest Road, Gledswood Hills, No Stopping



restrictions (R5-400 signage) around the corners.

ATTACHMENTS

1. Attachment 1 - Glendiver Street / Crest Road intersection - No Stopping





LTC05

SUBJECT: THE CASADES, MOUNT ANNAN - NO STOPPING RESTRICTIONS AT

INTERSECTION WTH THE WATERS

FROM: Manager Traffic, Depot & Building Services

TRIM #: 20/227479

PURPOSE OF REPORT

To seek Local Traffic Committee concurrence for the installation of No Stopping restrictions at The Cascades / The Waters intersection, Mount Annan.

BACKGROUND

No Stopping restrictions are proposed on the western side of The Cascades and into The Waters to improve sightlines on the approach to the intersection with The Waters.

MAIN REPORT

The Cascades, Mount Annan, is a primary access road between Welling Drive and Waterworth Drive in Mount Annan. It is 7.5 metres wide and has a default speed limit of 50km/h. The road has a horizontal and vertical curve south of the intersection with The Waters. The bend limits sightlines for motorists exiting The Waters for vehicles are traveling along The Cascades. A STOP sign and line were installed at this location in late 2017. Further, in mid-2019, speed cushions were installed on The Cascades near the intersection with The Waters to address ongoing speeding concerns.

Following further community feedback, Council officers have undertaken a review of this intersection and recommended that No Stopping restrictions be installed on the western side of the Cascades and 10 metres into The Waters as shown in **Attachment 1**, to further enhance road safety at this location.

Consultation has been undertaken with affected owners and occupiers in the vicinity. No responses were received.

FINANCIAL AND ASSET MANAGEMENT IMPLICATIONS

It is proposed that the installation cost be funded from TfNSW Block Grant (Traffic Facilities Component) for the 2020/21 financial year at an estimated cost of \$300.

CONCLUSION

It is considered that the proposed no stopping restrictions would cater for improved motorist safety at the intersection of The Waters with The Cascades and it is recommended that the committee supports these facilities.

RECOMMENDED

The Local Traffic Committee recommends Council approves at The Cascades, Mount Annan at the intersection with The Waters:

i. 28 metres of No Stopping restrictions (R5-400 signage) on the western



side of The Cascades; and

ii. 10 metres of No Stopping restrictions (R5-400) on the southern side of The Waters.

ATTACHMENTS

1. Attachment 1 - The Cascades / The Waters intersection - Mt Annan



LTC06

SUBJECT: LONE PINE PLACE, SMEATON GRANGE - GIVE WAY CONTROLS AT

INTERSECITON WITH BLUETT DRIVE

FROM: Manager Traffic, Depot & Building Services

TRIM #: 20/227706

PURPOSE OF REPORT

To seek Local Traffic Committee concurrence for the installation of a Give Way sign at Lone Pine Place / Bluett Drive intersection, Smeaton Grange.

BACKGROUND

Concern has been raised regarding traffic safety at the intersection of Lone Pine Place and Bluett Drive due to traffic on Lone Pine Place failing to give way to traffic on Bluett Drive. Give Way signage and linemarking be proposed.

MAIN REPORT

Lone Pine Place and Bluett Drive are both industrial roads with a 50km/h posted speed limit. Lone Pine Place meets Bluett Drive, forming a modified Y- intersection. An investigation has been undertaken by Council officers, observing that because of the geometry, it may not be clear to some drivers as to which leg to give way at in accordance with the T-intersection rule.

Australian Standard AS1742.2, Clause 2.5 recommends that a Give Way sign shall be provided at intersections where the layout is such that it is not clear how or whether the T-intersection rule would operate, for example, at a Y-intersection.

In light of the above, it is recommended that a Give Way sign and its associated line marking be installed at this location as shown in **Attachment 1**.

FINANCIAL AND ASSET MANAGEMENT IMPLICATIONS

The estimated cost of the recommended signage and line marking is \$1,000. It is proposed that the cost be funded from the TfNSW Block Grant (Traffic Facilities Component) for the 2020/21 financial year.

CONCLUSION

Following a concern raised regarding traffic safety at the intersection of Lone Pine Place and Bluett Drive, a site assessment has been undertaken and it is recommended that a Give Way sign be installed at this location.



RECOMMENDED

The Local Traffic Committee recommends that Council approves in Lone Line Place, Smeaton Grange, a Give Way sign (R1-2) and associated line marking (TB & TB1) at the intersection with Bluett Drive.

ATTACHMENTS

1. Attachment 1 - Lone Pine Place / Bluett Drive intersection - Give Way





LTC07

SUBJECT: LOCAL BEHAVIOURAL PROGRAMS
FROM: Manager Traffic, Depot & Building Services

TRIM #: 20/226465

PURPOSE OF REPORT

To advise the Local Traffic Committee of local behavioural campaigns being undertaken to improve road safety and community safety in the Camden Local Government Area.

BACKGROUND

The Community and Road Safety Action Plan is developed on a yearly basis to provide direction to the Community Road Safety Officer (CRSO). Projects and programs that are implemented in the Camden Local Government Area (LGA) are developed from both research and statistical analysis undertaken.

This report outlines the progress of projects being implemented in the 2020/2021 financial year.

MAIN REPORT

Project	Target Issue	Current Status
RBT Plan B	Drink Driving	The CRSO continues to work with
Campaign	To educate and inform the	Camden Highway Patrol and the
	community about the	Camden Liquor Accord on coordinated
	dangers of drink driving, to	approaches to reducing the incidence of
	influence responsible road	drink driving.
	safety behaviour, and to	Information continues to be distributed to
	work with the Camden LAC	licensed premises in order to get the
	to reduce the incidence of	drink drive message across to the
	drink driving.	community. Due to COVID-19 the
		resources that may normally be
		distributed to resources has ceased.



Project	Target Issue	Current Status
Drive 2 Stay Alive – Year 11 Students	Young drivers In-school program designed to provide road safety	Programming has been undertaken with all participating schools as follows; Mount Annan Christian College – 25
	awareness to Year 11 students in Term 3 to reduce the incidence of casualty and fatality crashes in young drivers. The sessions include information about police enforcement, drug and alcohol impairment, licensing and heavy vehicle awareness.	August 2020; Mount Annan High School – 23 September 2020; Oran Park Anglican College – 24 September 2020; Elizabeth Macarthur High School – 13 October 2020; and Magdalene Catholic High School – 15 October 2020; The program is currently undergoing reassessment to ensure it meets all health requirements due to COVID-19. Risk assessments and consultation is being undertaken and changes may be made to the program delivery for this year if it is still able to be undertaken.
School Safety Program	Vulnerable road users, pedestrians, road users around schools Program designed to address road safety issues around schools, improve safety and education amongst road users, parents and students in school zones.	The School Safety Program continues to work on identifying and improving traffic facilities and driver behaviour around schools. Other engineering and road safety issues have been investigated and actioned as they arise, and as appropriate. The CRSO, Rangers and Police target as many of the local primary schools as possible on a regular basis however COVID-19 has ceased some of this activity for the time being. Patrols are still being conducted however the education and face to face component of this program is on hold at this time. Information has been disseminated to schools regarding road safety around schools for their distribution to parents and promotion.
Slow Down	Speed Raise awareness and reduce the incidence of speeding on local roads. Work with Camden LAC to further reduce the incidence of speeding.	The 'Local Streets are 50' campaign has been launched, with road safety messaging now on Council Waste Trucks and a local bus. Additionally, the speed trailer is being placed weekly at targeted sites that have been identified as having speed complaints or issues. Council continues to work with Camden and Campbelltown Highway Patrol to identify and refer possible locations for Police investigation and enforcement as appropriate.



Project	Target Issue	Current Status
Choose	Child Restraints	The March and June events had to be
Right Buckle	To educate and increase	postponed due to COVID-19. Vouchers
Right	awareness of the	were distributed to residents who had
rugiii	importance of correct child	booked for the March event due to the
	restraint use and fitting. To	event being postponed at the last minute.
	provide free child restraint	Vouchers are not a sustainable option,
	fitting and checking days to	however, due to budget constraints. The
	the community.	next event is planned to be held on 10
	uno commanity.	September 2020, if the current health
		advice allows.
Graduated	Parents and supervisors of	The GLS workshops are incorporated
Licensing	learner drivers	into the presentation given to supervisors
Scheme	Educational workshops for	of learner drivers at the Log Book Run
Workshops	parents and supervisors of	events. The next presentation will be at
(GLS)	learner drivers, delivered to	the next Log Book Run event.
(GLS)	assist awareness and	the next Log book Run event.
	knowledge of the graduated	
	licensing scheme.	
Log Book	Young drivers	The March and June Log Book Run
Run (LBR) –	Increase on-road	events were postponed due to COVID-
Drives for	experience obtained by	19. The next event is currently scheduled
Learners In	learner drivers and	to be held on 6 September, subject to
Macarthur	disseminate road safety	health advice.
Iviacartifui	messages and resources	nealth advice.
Crime	General community safety	The CRSO continues to work on
Prevention	related issues	identifying and implementing community
1 TOVOTILION	Identify and introduce	safety programs, audits and works as
	community safety and crime	appropriate.
	prevention programs and	The CRSO continues to work with the
	initiatives in the Camden	Camden Police Crime Prevention Officer
	LGA as appropriate.	to monitor and address community safety
	267 (do appropriato:	issues as they arise. Grant funding has
		been utilised for safety upgrade works at
		the Narellan Urban Forest, including
		lighting, footpath installation and
		vegetation works.
		Hostile vehicle mitigation preventative
		measures have also been installed at
		Oran Park and Narellan Library, as part
		of Department of Justice grant funding.
		Council has been successful in securing
		further grant funding from Premier and
		Cabinet to undertake a community safety
		lighting project at Harrington Park. This
		will consist of solar bollard lighting along
		the pedestrian walkway that runs from
		Fairwater Drive to Denbigh Place.
Park Smart	Community safety, Steal	This program will continue to target local
I aik Siliait	from Motor Vehicle offences	shopping centre car parks, plus
	HOITI MOTOL VEHICLE OTHERICES	, , ,
		commuter car parks once current
		COVID-19 restrictions cease.



Project	Target Issue	Current Status
Camden	Drink Driving, community	The CRSO continues to work through the
Liquor	safety, alcohol related	Camden Liquor Accord to implement and
Accord	issues	address community and road safety
	Implementing programs and	issues related to alcohol consumption.
	educating the community to	The Liquor Accord is working on a
	reduce the incidence of	number of community education and
	alcohol related problems,	alcohol harm minimisation programs, to
	drink driving and antisocial	reduce alcohol related issues in the
	behaviour.	Camden LGA. Liquor Accord meetings
		are currently being held via Zoom due to
		COVID-19.
Bike Safety	Bike safety	Consultation to be held with Community
Awareness	To promote safe cycling.	Planning and Development as to the
Program		viability of a bike safety program as part
		of their Children's and Families program
Seniors	Soniara Safaty	for 2021. This program is on hold due to COVID-
Safety	Seniors Safety Partnership with Camden	19. It is not anticipated that this program
Morning	Police and Barnes Driving	will be delivered again, due to the
Teas	School to promote and	vulnerable nature of attendees, until the
1005	educate regarding best	situation improves.
	practice pedestrian and	Situation improves.
	personal safety and	
	licensing conditions for older	
	drivers	
Graffiti	Graffiti prevention,	Council has committed to running this
Education	community safety, young	program in schools again in 2020.
	people	Programming is underway, however
	To assist in the reduction of	delivery of the program has been
	graffiti offences through	affected by COVID-19 and some schools
	early intervention education	may need to have the presentation rolled
T (1)	Debia wa Marad	over into 2021.
Traffic	Driving offenders, speed	All Traffic Offenders presentations were
Offenders	and drink driving offenders,	cancelled between March and July due
Program	general road safety	to COVID-19. They are anticipated to
	improvement. To reduce the incidents of	resume in the coming months.
	recidivist driving offences	
	and to educate driving	
	offenders to reduce re-	
	offending.	
	ononang.	

FINANCIAL AND ASSET MANAGEMENT IMPLICATIONS

Program funding has been identified in 2020/2021 through Transport for New South Wales grant funding with a contribution from Council. The Child Restraint Fitting and Bike Education Session is funded through Council's National Families Week budget.

RECOMMENDED

The Local Traffic Committee recommends that Council receives and notes the Local Behavioural Programs report for August 2020.



LTC08

SUBJECT: PERMANENT ITEMS

FROM: Manager Traffic, Depot & Building Services

TRIM #: 20/226560

i. Bike Plan

Funding applications have been submitted for the 2020/21 Cycling Program as follows:

Location	Project
Waterworth Drive, Mount Annan -	Shared path from Narellan Road to Mount
Shared path	Annan Leisure Centre

Council is awaiting a funding decision from TfNSW.

ii. Pedestrian Access Mobility Plan (PAMP)

Funding applications have been submitted for the 2020/21 Walking Program as follows:

Location	Project
Elyard Street, Narellan	Improved footpaths and raised crossing between Narellan Library and Narellan Town Centre.
Cobbitty Road, Cobbitty	Improved footpaths with pedestrian refuge with children's crossing and indented bus bays adjacent to Macarthur Anglican School.

Council is awaiting a funding decision from TfNSW.

iii. Black Spot Program / Safer Roads Program

Council has accepted funding under the Safer Roads Program in 2019/20 for the following project which is still underway:

 Holdsworth Drive, Mount Annan - Design and construction of kerb extensions on approach to Main Street – Vehicle activated sign installed. Works delayed due to adjacent developer works.

Funding applications have been submitted for the 2020/21 Programs as follows:

Location	Project		
The Northern Road / Bringelly Road,	Improving alignment of lanes at traffic signals on		
Bringelly	the residual section of road being handed to		
	Council on completion of the upgrade.		
Welling Drive / Waterworth Drive /	Improving deflection angle on Main Street and		
Main Street, Mount Annan	re-vegetating island to improve sightlines.		

Council have been advised that these applications have been not approved for funding for the 2020/21 programs.



These locations will be examined in more detail in coming months and appropriate treatments identified and costed. If the treatments prove eligible for Black Spot / Safer Roads funding in the future, Council may choose to submit application for the next round of assessments. Assessment is underway for the 2021/22 program.

iv. <u>Upcoming Major Road Works / Events involving Public Roads</u>

Works / Event (Proponent)	Location	Current Program
Bringelly Road Upgrade –	Bringelly / Rossmore	Underway and open to
Stages 1 and 2 (TfNSW)		traffic in 2020
The Northern Road Upgrade	Oran Park / Bringelly	Underway and open to
Stages 2 (TfNSW)		traffic in 2020
Lodges Road / Irvine Street -	Elderslie	October to December
Roundabout (Council)		2020
Macquarie Grove Road	Cobbitty	September to
Reseal (Council)		December 2020
Springfield Road Reseal	Catherine Field	August to September
(Council)		2020
Ingleburn Road Reseal	Leppington	June to August 2020
(Council)		_

RECOMMENDED

The Local Traffic Committee recommends that Council receives and notes the Permanent Items report for August 2020.



LTC09

SUBJECT: CAWDOR ROAD, CAMDEN - BREASTSCREEN VAN SUSPENSION OF

PARKING SPACES IN ONLSOW CAR PARK

FROM: Manager Traffic, Depot & Building Services

TRIM #: 20/226545

ELECTRONIC MEETING ITEM DATE: 8 May 2020

PURPOSE OF REPORT

To document approval previously provided by the Local Traffic Committee through an Electronic Meeting for Breastscreen Van Suspension of Parking Spaces in Onlsow Car Park Cawdor Road, Camden.

MAIN REPORT

BreastScreen New South Wales has applied to Council to suspend 7 parking spaces to park their mobile breast screening van in the car park off Cawdor Road, Camden, from Friday 10 July to Friday 7 August 2020 (see **Attachment 1**). The van would be in operation from 8:45am to 4:30pm weekdays, offering free screening mammograms to eligible women for the early detection of breast cancer.

The van has successfully operated in this location last year. It is not considered that the proposal would have a significant impact on parking provision or traffic operation in the area. It is therefore recommended that concurrence is given to the application, subject to conditions.

Electronic Meeting	Agreed recommendation of the Local Traffic Committee				
Reference					
2020/24	That the Local Traffic Committee recommends that Council, on the eastern side of Onslow car park, Camden, opposite Camden Sports Club:				
	i. approves temporary suspension of 7 parking spaces from Friday 10 July to Friday 7 August 2020;				
	ii. the applicant shall advise about the traffic management operations, in writing, to Camden Sports Club;				
	iii. the applicant shall provide a proof of a minimum \$20 million Public Liability Insurance Policy noting Camden Council as an interested party;				
	iv. the applicant is responsible for organising, installing and removing all barriers and signs associated with the temporary suspension of parking spaces on the approved				
	date; and v. that gathering and social distancing requirements shall be adhered to within the carpark in accordance with the requirements of NSW Health.				



This recommendation was supported unanimously by the four voting members.

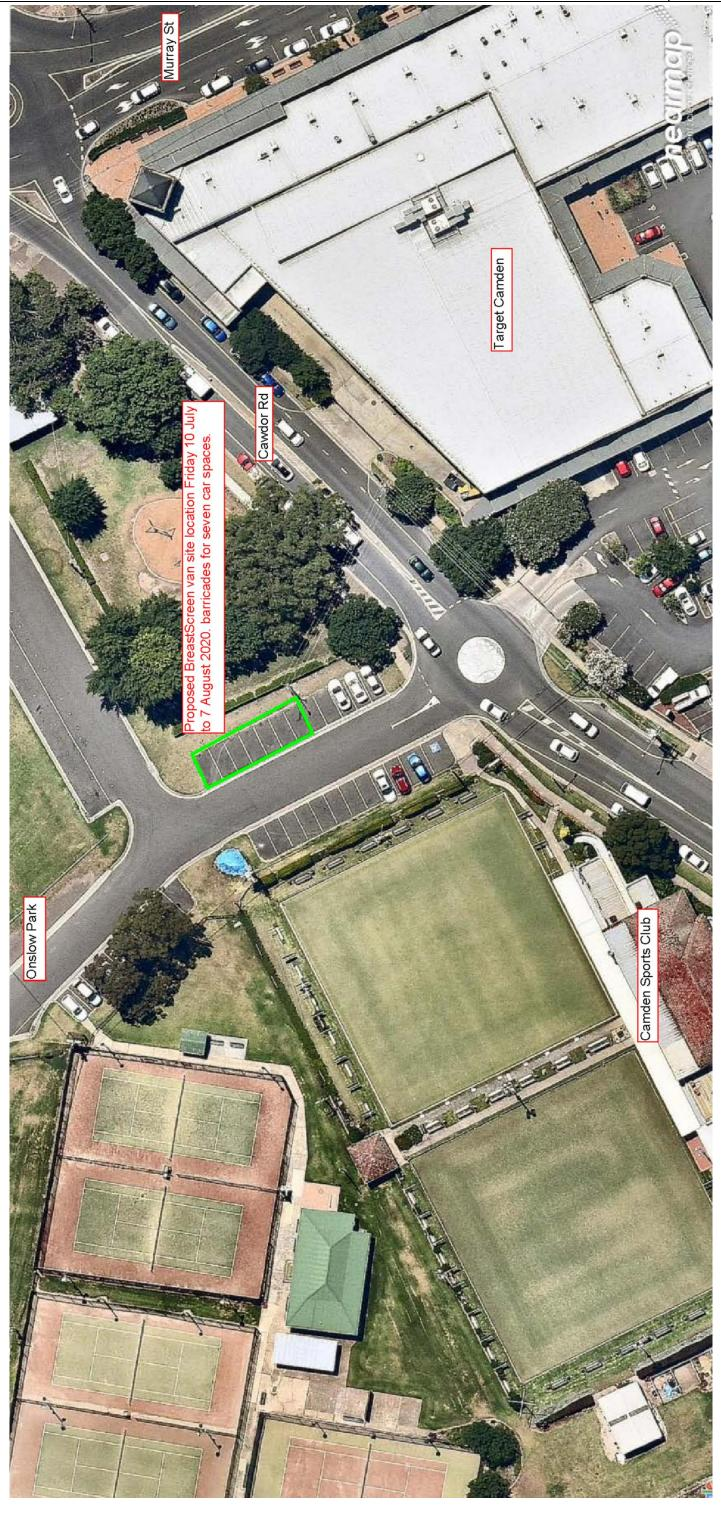
This recommendation has been resolved by a Council Officer under Delegated Authority.

RECOMMENDED

That Council receives and notes the report on Cawdor Road, Camden – Breastscreen Van Suspension of Parking Spaces in Onlsow Car Park.

ATTACHMENTS

1. Attachment 1 - Proposed BreastScreen van site location





LTC10

SUBJECT: FLANEUR AVENUE, CURRANS HILL - SIGNAGE, LINEMARKING AND

DEVICES

FROM: Manager Traffic, Depot & Building Services

TRIM #: 20/227230

ELECTRONIC MEETING ITEM DATE: 15 May 2020

PURPOSE OF REPORT

To document approval previously provided by the Local Traffic Committee through an Electronic Meeting for Flaneur Avenue, Currans Hill – Signage, Linemarking and Devices.

MAIN REPORT

A signage and line marking plan has been received by Council for the construction of Flaneur Avenue associated with a subdivision of Turner Road, Currans Hill. The Location is highlighted on **Attachment 1**. This relates to the Development Application number: DA/2017/525/1.

The Engineering Drawing No. 14194E15, dated 01.05.2020 prepared by JMD Development Consultants provides details of the proposed signage and line marking (**Attachments 2**). The plan is considered to be in accordance with Austroads, Australian Standards and RMS supplements for the placement of regulatory signage and line marking and it is recommended that LTC supports the proposed measures.

Electronic Meeting Reference	Agreed recommendation of the Local Traffic Committee
2020/25	The Local Traffic Committee recommends that Council, approves regulatory signs and line marking on and in the vicinity of Flaneur Avenue, associated with the subdivision of Turner Road, Currans Hill as shown on the Engineering Drawing No. 14194E15, dated 01.05.2020 subject to:
	 i. The installation being completed by the applicant at their cost; ii. All signage being sign size A; and iii. Street lighting levels for intersection and devices being in accordance with Australian Standard AS/NZS 1158, subject to further Council approval of the lighting design.

This recommendation was supported unanimously by the four voting members.

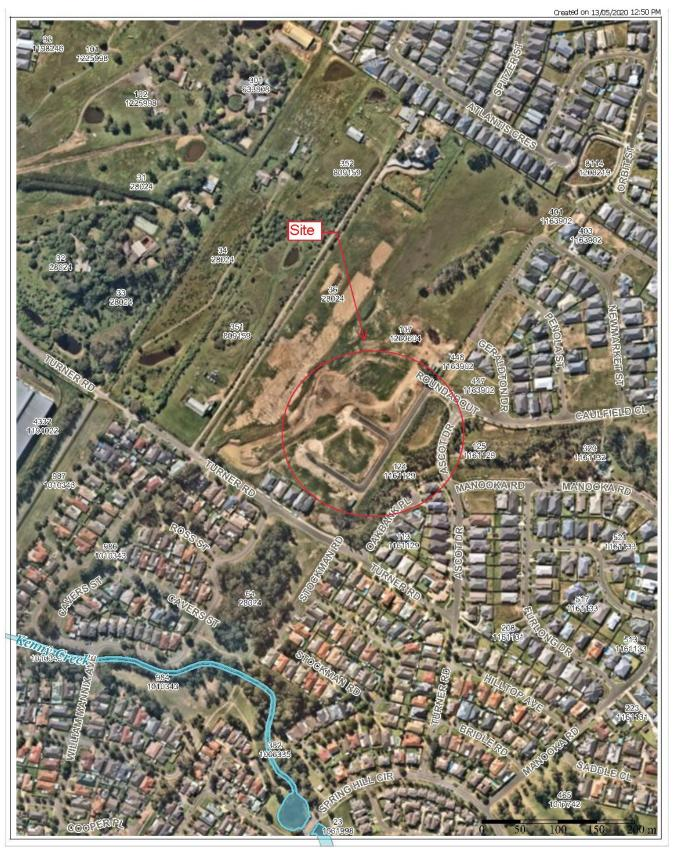
This recommendation has been resolved by a Council Officer under Delegated Authority.



RECOMMENDED

That Council receives and notes the report on Flaneur Avenue, Currans Hill – Signage, Linemarking and Devices.

- 1. Attachment 1 Flaneur Avenue
- 2. Attachment 2 Flaneur Avenue







Subject Site



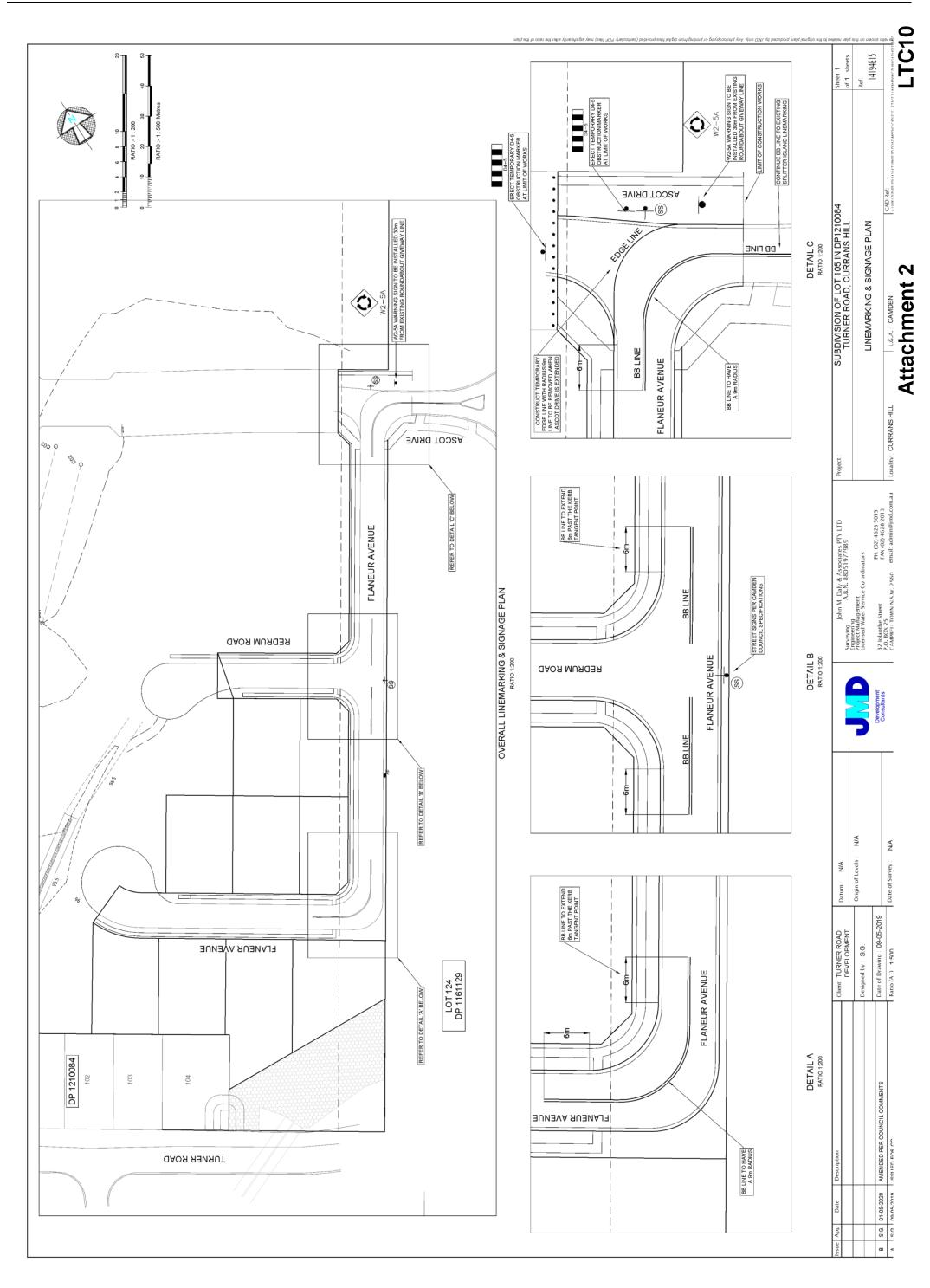
Camden Council 70 Central Ave OR AN PARK NSW 2570 Telephone: 02 4854 7777 Fax: 02 4854 7829 Email: mail@oamden.nsw.gov.au

Map Scale: Projection: Date:

1:4514 GDA94 / MGA zone 56 13/05/2020 12:50 PM

DISCLAIMER: This map has been prepared from Council records by the Land Information Section. If you intend to rely on this information you should have it verified first. Camden Council accepts no responsibility for any errors or omissions. This map should not be reproduced without the permission of Camden Council.

Attachment 2 - Flaneur Avenue





LTC11

SUBJECT: 56 BYRON ROAD, LEPPINGTON - SIGNAGE, LINEMARKING AND

DEVICES

FROM: Manager Traffic, Depot & Building Services

TRIM #: 20/227803

ELECTRONIC MEETING ITEM DATE: 22 May 2020

PURPOSE OF REPORT

To document approval previously provided by the Local Traffic Committee through an Electronic Meeting for 56 Byron Road, Leppington – Signage, Linemarking and Devices.

MAIN REPORT

A signage and line marking plan has been received by Council for the construction of new roads associated with a subdivision of 56 Byron Road, Leppington. The Location is highlighted on **Attachment 1**. This relates to the Development Application number: DA/2018/784/1.

The Engineering Drawing No. 18032E7, dated 19.05.2020 prepared by JMD Development Consultants provides details of the proposed signage and line marking (**Attachments 2**). The plan is considered to be in accordance with Austroads, Australian Standards and RMS supplements for the placement of regulatory signage and line marking and it is recommended that LTC supports the proposed measures.

Electronic Meeting Reference	Agreed recommendation of the Local Traffic Committee
2020/26	The Local Traffic Committee recommends that Council, approves regulatory signs and line marking associated with the subdivision of 56 Byron Road, Leppington as shown on the Engineering Drawing No. 18032E7, dated 19.05.2020 subject to:
	 i. No Stooping restrictions on both sides of Byron Road at Road No. 2 being extended for another 10 metres; ii. The installation being completed by the applicant at their cost; iii. All signage being sign size A; iv. Street lighting levels for intersection and devices being in accordance with Australian Standard AS/NZS 1158, subject to further Council approval of the lighting design; and v. Speed limit signage plan being submitted to TfNSW for review and approval.

This recommendation was supported unanimously by the four voting members.

This recommendation has been resolved by a Council Officer under Delegated Authority.



RECOMMENDED

That Council receives and notes the report on 56 Byron Road, Leppington – Signage, Linemarking and Devices

- 1. Attachment 1 56 Byron Road
- 2. Attachment 2 56 Byron Road







Subject Site



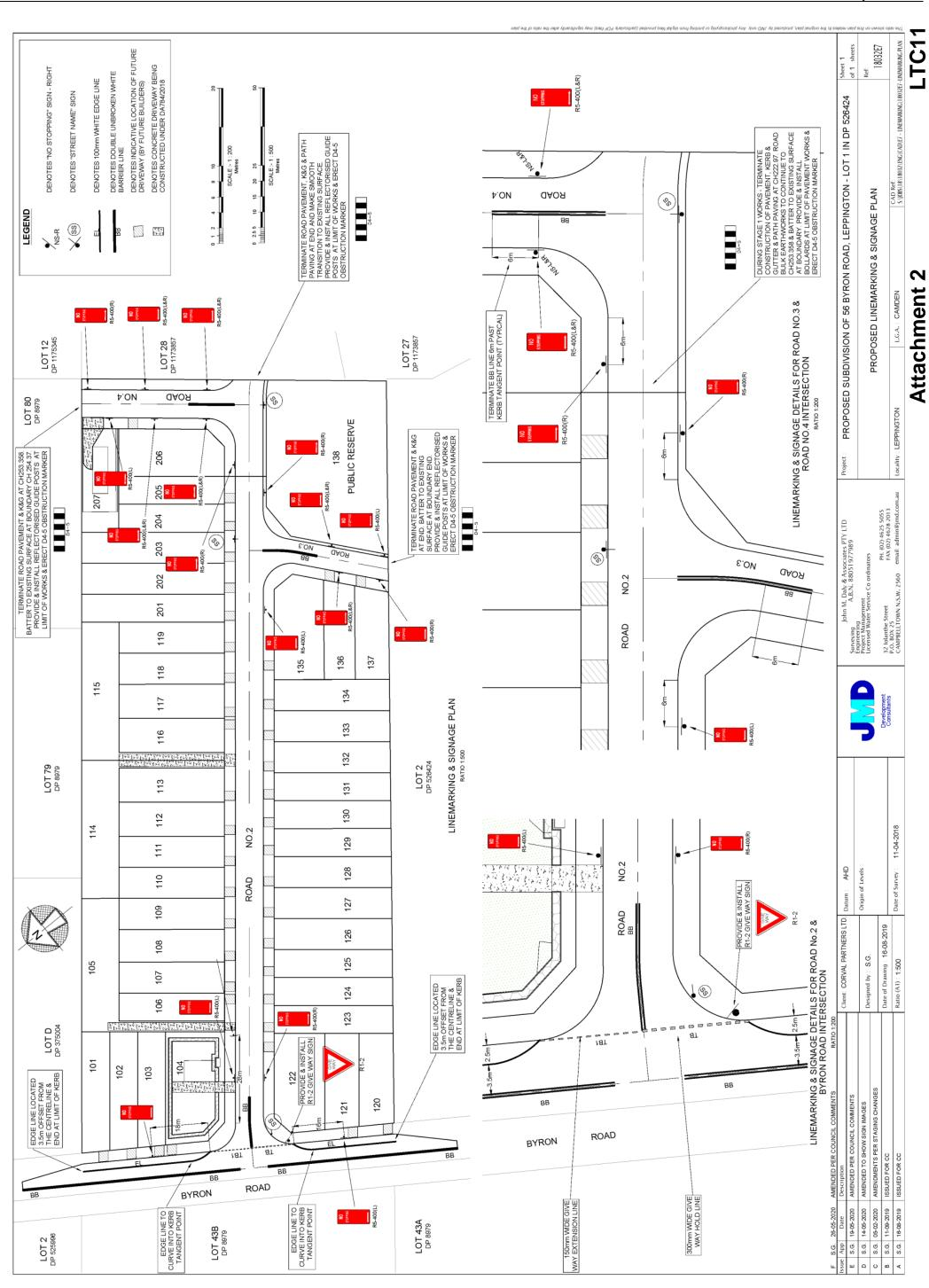
Camden Council 70 Central Ave OR AN PARK NSW 2570 Telephone: 02 4654 7777 Fax: 02 4654 7829 Email: mail@camden.nsw.gov.au

Map Scale: Projection: Date:

1:8000 GDA94 / MGA zone 56 19/05/2020 2:29 PM

DISCLAIMER: This map has been prepared from Council records by the Land Information Section. If you intend to rely on this information you should have it verified first. Camden Council accepts no responsibility for any errors or omissions. This map should not be reproduced without the permission of Camden Council.

Attachment 2 - 56 Byron Road





LTC12

SUBJECT: 140 HEATH ROAD, LEPPINGTON - SIGNAGE, LINEMARKING AND

DEVICES

FROM: Manager Traffic, Depot & Building Services

TRIM #: 20/227861

ELECTRONIC MEETING ITEM DATE: 22 May 2020

PURPOSE OF REPORT

To document approval previously provided by the Local Traffic Committee through an Electronic Meeting for 140 Heath Road, Leppington – Signage, Linemarking and Devices.

MAIN REPORT

Signage and line marking plans have been received by Council for the construction of new roads associated with a subdivision of 140 Heath Road, Leppington. The Location is highlighted on **Attachment 1**. This relates to the Development Application number: DA/2018/388/1.

The Engineering Drawing No. 17146E19-LINEMARKING, dated 06.02.2020 prepared by JMD Development Consultants provides details of the proposed signage and line marking (**Attachments 2**). The plans are considered to be in accordance with Austroads, Australian Standards and RMS supplements for the placement of regulatory signage and line marking and it is recommended that LTC supports the proposed measures.

Electronic Meeting Reference	Agreed recommendation of the Local Traffic Committee
2020/27	The Local Traffic Committee recommends that Council, approves regulatory signs and line marking associated with the subdivision of 140 Heath Road, Leppington as shown on the Engineering Drawing No. 17146E19-LINEMARKING, dated 06.02.2020 subject to:
	 i. The installation being completed by the applicant at their cost; ii. All signage being sign size A;
	iii. Street lighting levels for intersection and devices being in accordance with Australian Standard AS/NZS 1158, subject to further Council approval of the lighting design; and
	iv. Speed limit signage plan being submitted to TfNSW for review and approval.

This recommendation was supported unanimously by the four voting members.




This recommendation has been resolved by a Council Officer under Delegated Authority.

RECOMMENDED

That Council receives and notes the report on 140 Heath Road, Leppington – Signage, Linemarking and Devices.

- 1. Attachment 1 140 Heath Road
- 2. Attachment 2 140 Heath Road







Subject Site



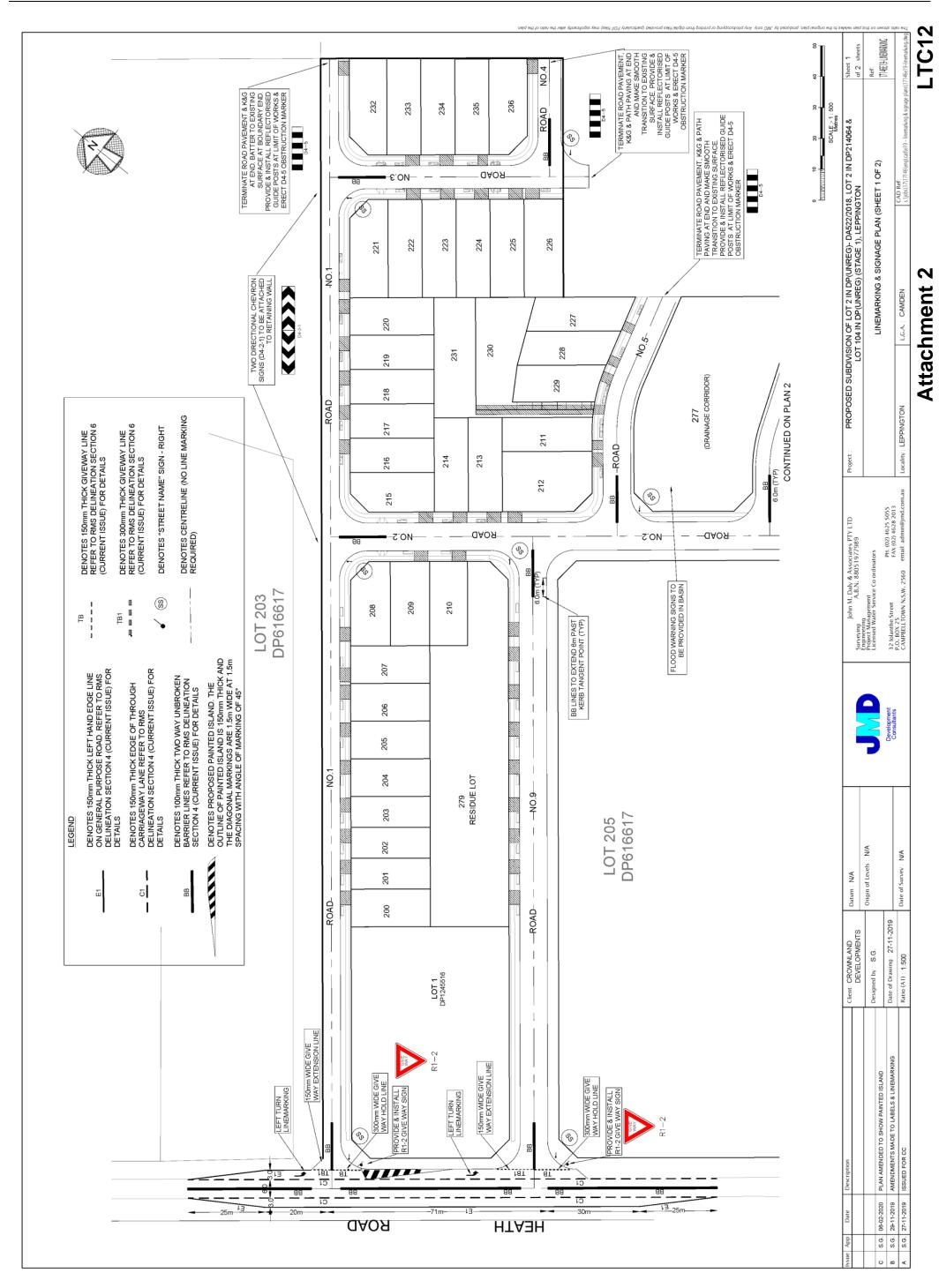
Camden Council 70 Central Ave OR AN PARK NSW 2570 Telephone: 02 4654 7777 Fax: 02 4654 7829 Email: mail@camden.nsw.gov.au

Map Scale: Projection: Date:


1:8000 GDA94 / MGA zone 56 19/05/2020 2:33 PM

DISCLAIMER: This map has been prepared from Council records by the Land Information Section. If you intend to rely on this information you should have it verified first. Camden Council accepts no responsibility for any errors or omissions. This map should not be reproduced without the permission of Camden Council.

Attachment 2 - 140 Heath Road



Attachment 2





LTC13

SUBJECT: RICHARDSON ROAD, SPRING FARM - BUS BAY AND CROSSING

FROM: Manager Traffic, Depot & Building Services

TRIM #: 20/227876

ELECTRONIC MEETING ITEM DATE: 22 May 2020

PURPOSE OF REPORT

To seek Local Traffic Committee concurrence for the installation of an indented bus bay and crossings in roundabout splitter islands in Richardson Road between the intersections with Easton Avenue and Hampshire Boulevard.

BACKGROUND

Council has successfully secured funding under the Transport for NSW Active Transport Program to install a bus bay and pedestrian crossing points in Richardson Road, Springs Farm. This report details the associated signage, linemarking and devices.

MAIN REPORT

The NSW Government is providing funding for the construction of a bus bay and pedestrian crossing points in Richardson Road, Spring Farm, through the Active Transport Program. This program supports measures to encourage walking and public transport access.

A detailed proposal is shown Plan No, 2020-091 (Sheet 8) in **Attachment 1**. This includes an indented bus bay on the western side at the existing bus stop, with Bus Zone signage between the intersections with Easton Avenue and Hampshire Boulevard. No Stopping signage is also proposed north and southwards of the Bus Zone. It is proposed to reshape the existing crossing at the roundabout splitter island to the north and introduce a crossing at the splitter island to the south. Linemarking is retained as existing.

Adjacent owners and occupiers were consulted on this proposal. Two responses were received in support of the proposal.

FINANCIAL AND ASSET MANAGEMENT IMPLICATIONS

The works are budgeted at \$100,000, funded by a grant from the NSW Active Transport Program and match funded by Council in the 2019/20 financial year, as approved by Council on 13 August 2019.

CONCLUSION

Council is constructing an indented bus bay and pedestrian crossing points in Richardson Road, Spring Farm, with associated signage and linemarking. It is recommended that the Committee supports the proposal.



Electronic	Agreed recommendation of the Local Traffic Committee
Meeting	
Reference	
2020/28	the Local Traffic Committee recommends: that Council approves in Richardson Road, Spring Farm, between the intersections with Easton Avenue and Hampshire Boulevard, as detailed in Plan No. 2020-019 (Sheet 8): i. an indented bus bay with Bus Zone restrictions (R5-20 signage) on the western side; ii. No Stopping restrictions (R5-400 signage) on the western side, north and south of the Bus Zone; and iii. Crossing points in the roundabout splitter islands.

This recommendation was supported unanimously by the four voting members.

This recommendation has been resolved by a Council Officer under Delegated Authority.

RECOMMENDED

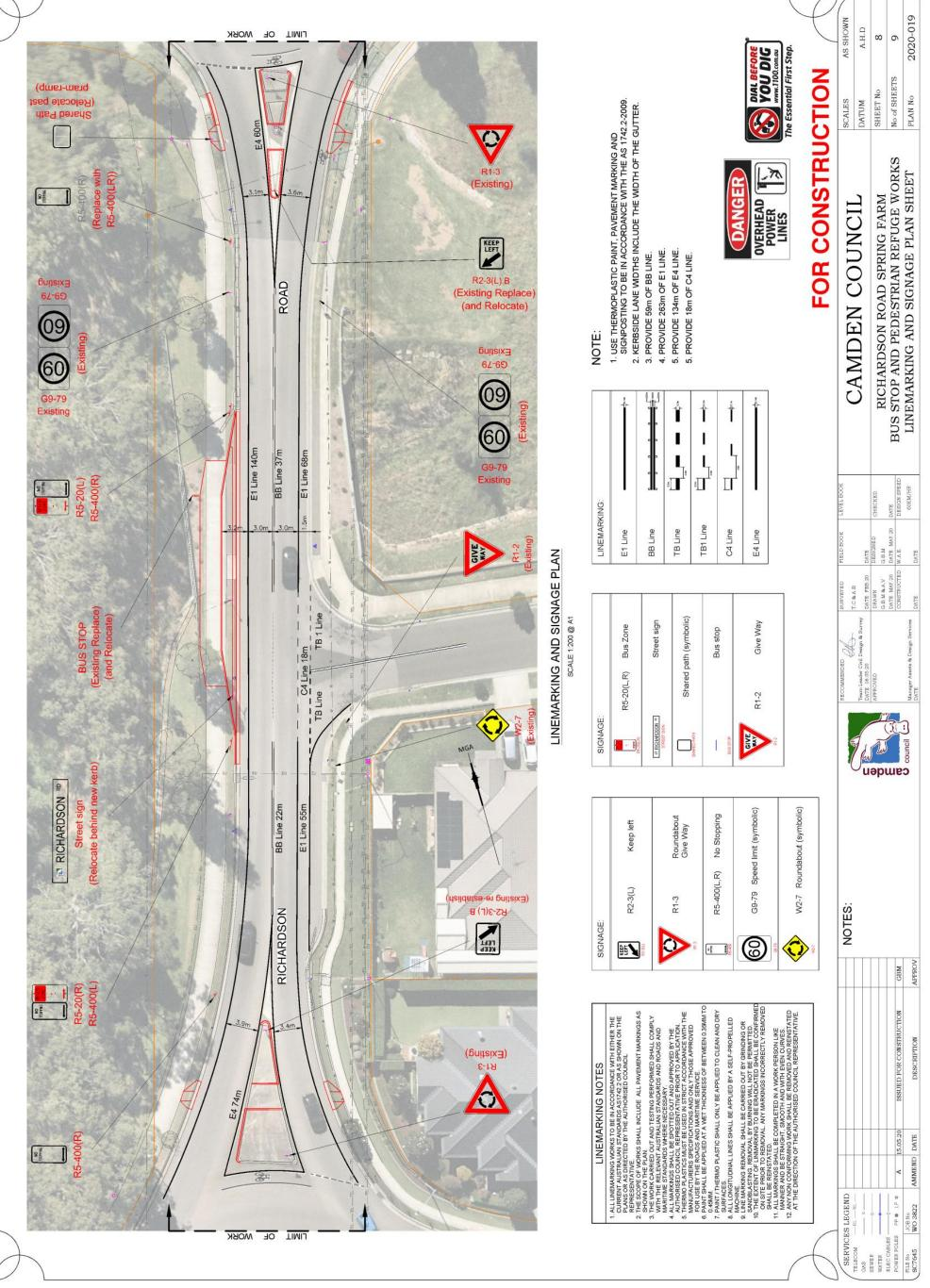
That Council receives and notes the report on Richardson Road, Spring Farm – Bus Bay and Crossing.

ATTACHMENTS

1. Attachment 1 - Richardson Road, Spring Farm



Attachment 1





LTC14

SUBJECT: 749D CAMDEN VALLEY WAY, CATHERINE FIELDS - SIGNAGE,

LINEMARKING AND DEVICES

FROM: Manager Traffic, Depot & Building Services

TRIM #: 20/227939

ELECTRONIC MEETING ITEM DATE: 5 June 2020

PURPOSE OF REPORT

To document approval previously provided by the Local Traffic Committee through an Electronic Meeting for 749D Camden Valley Way, Catherine Fields – Signage, Linemarking and Devices.

MAIN REPORT

A signage and line marking plan has been received by Council for the construction of new roads associated with the subdivision of 749D Camden Valley Way, Catherine Fields, Tranche 34, Stage 4A. The Location is highlighted on **Attachment 1**. This relates to the Development Application number: DA/2019/809/1.

The Engineering Drawing No. 82016098-03-C4545, Rev. A prepared by Cardno Consultants provides details of the proposed signage and line marking (**Attachments 2**). The plan is considered to be in accordance with Austroads, Australian Standards and RMS supplements for the placement of regulatory signage and line marking and it is recommended that LTC supports the proposed measures.

Electronic Meeting Reference	Agreed recommendation of the Local Traffic Committee
2020/29	The Local Traffic Committee recommends that Council, approves regulatory signs and line marking associated with the subdivision of 749D Camden Valley Way, Catherine Fields as shown on the Engineering Drawing No. 82016098-03-C4545, Rev. A subject to:
	 i. The installation being completed by the applicant at their cost; ii. All signage being sign size A; and iii. Street lighting levels for intersection and devices being in accordance with Australian Standard AS/NZS 1158, subject to further Council approval of the lighting design.

This recommendation was supported unanimously by the four voting members.

This recommendation has been resolved by a Council Officer under Delegated Authority.

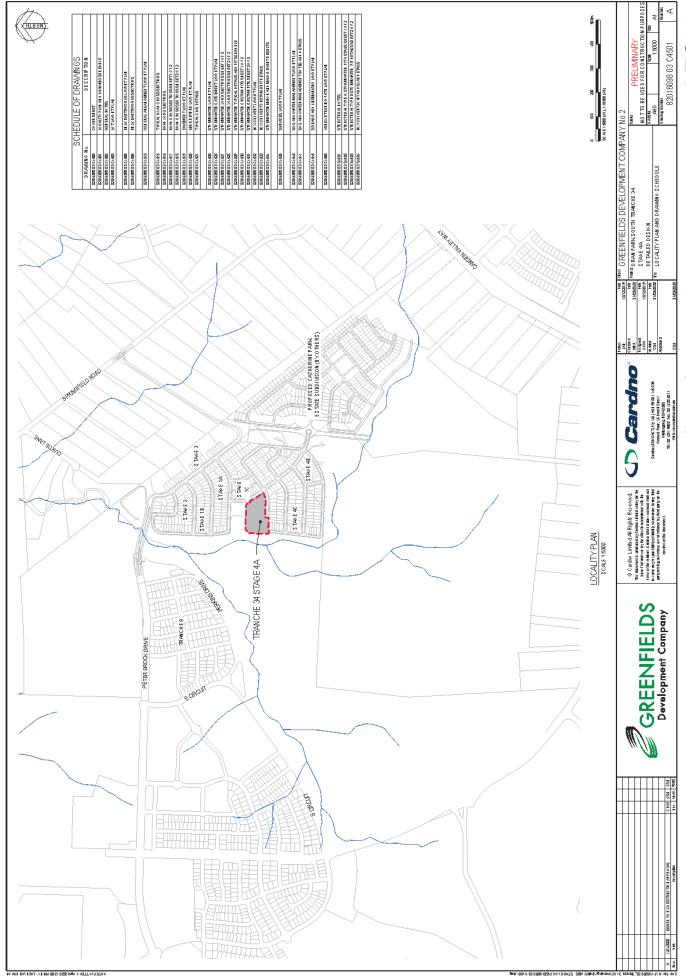


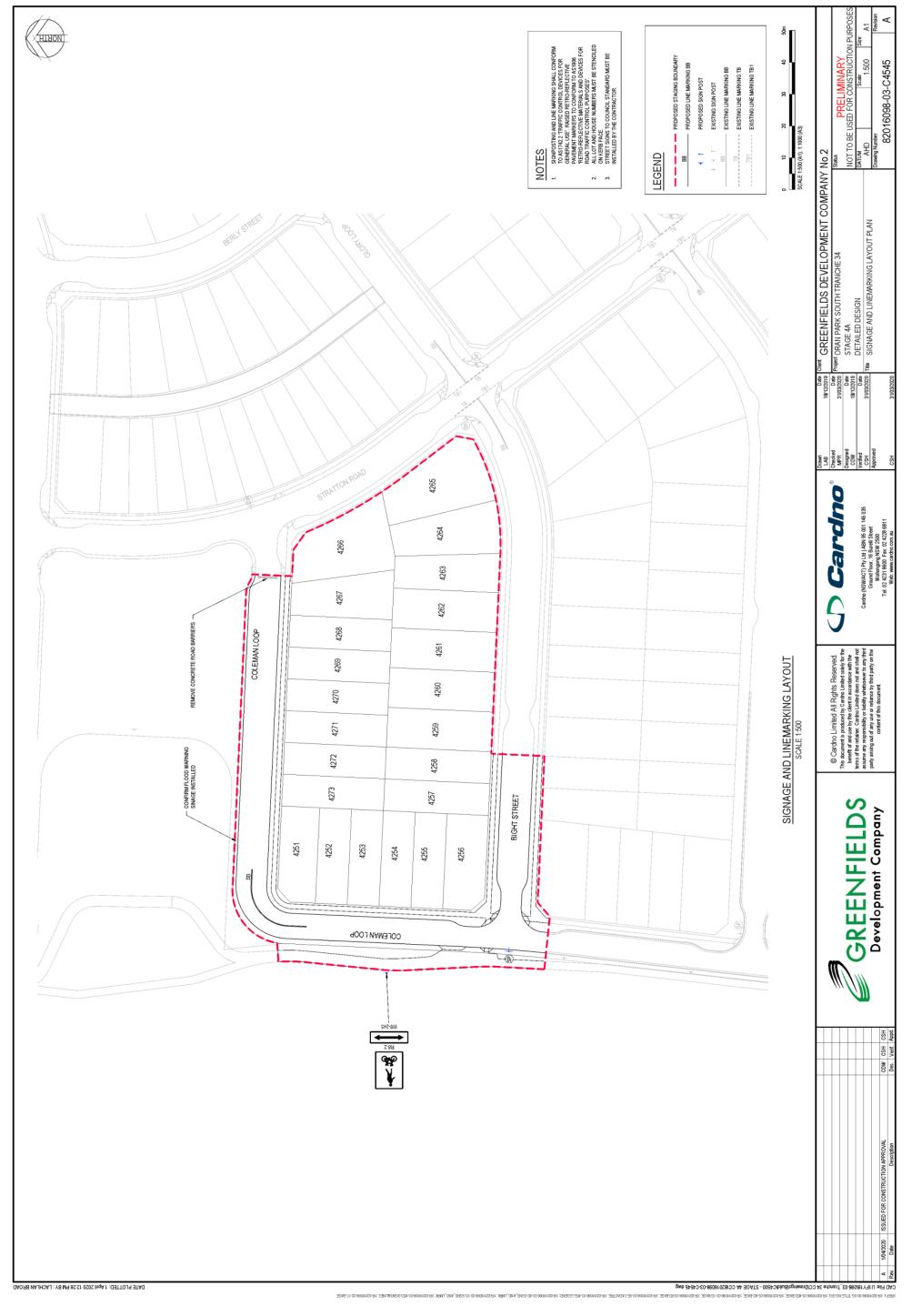
RECOMMENDED

That Council receives and notes the report on 749D Camden Valley Way, Catherine Fields – Signage, Linemarking and Devices.

- 1. Attachment 1 749D Camden Valley Way, Catherine Fields
- 2. Attachment 2 749D Camden Valley Way, Catherine Fields









LTC15

SUBJECT: 168 HEATH ROAD, LEPPINGTON - SIGNAGE, LINEMARKING AND

DEVICES

FROM: Manager Traffic, Depot & Building Services

TRIM #: 20/228456

ELECTRONIC MEETING ITEM DATE: 12 June 2020

PURPOSE OF REPORT

To document approval previously provided by the Local Traffic Committee through an Electronic Meeting for 168 Heath Road, Leppington – Signage, Linemarking and Devices.

MAIN REPORT

A signage and line marking plan has been received by Council for the construction of new roads associated with the subdivision of 168 Heath Road, Leppington. The Location is highlighted on **Attachment 1**. This relates to the Development Application number: DA/2018/927/1.

The Engineering Drawing No. 1771, Rev. D prepared by ADW Johnson Consultants provides details of the proposed signage and line marking (**Attachments 2**). The plan is considered to be in accordance with Austroads, Australian Standards and RMS supplements for the placement of regulatory signage and line marking and it is recommended that LTC supports the proposed measures.

Electronic Meeting Reference	Agreed recommendation of the Local Traffic Committee
2020/30	The Local Traffic Committee recommends that Council, approves regulatory signs and line marking associated with the subdivision of 168 Heath Road, Leppington as shown on the Engineering Drawing No. 1771, Rev. D subject to: i. The installation being completed by the applicant at their cost;
	 ii. All signage being sign size A; and iii. Street lighting levels for intersection and devices being in accordance with Australian Standard AS/NZS 1158, subject to further Council approval of the lighting design.

This recommendation was supported unanimously by the four voting members.

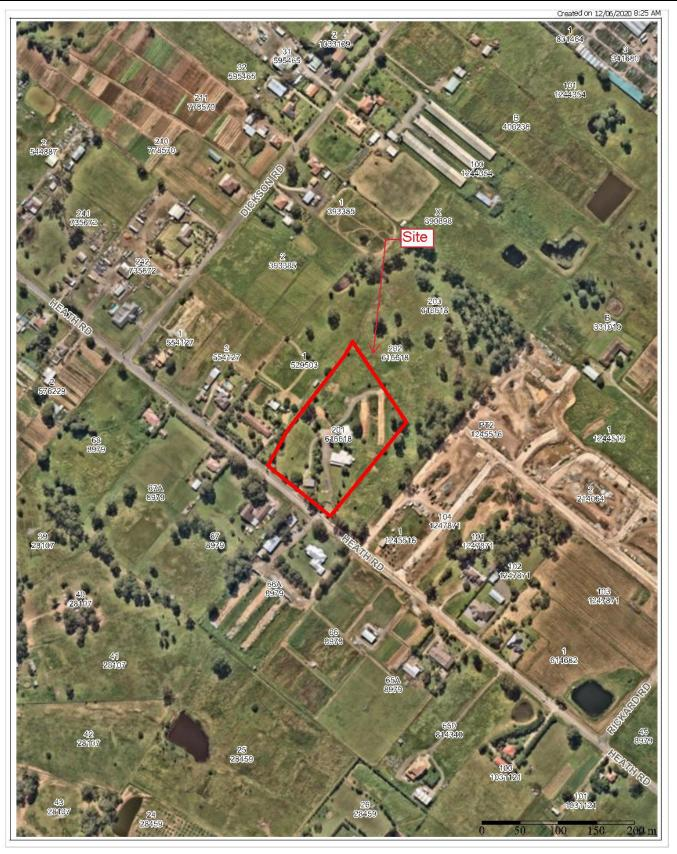
This recommendation has been resolved by a Council Officer under Delegated Authority.



RECOMMENDED

That Council receives and notes the report on 168 Heath Road, Leppington – Signage, Linemarking and Devices.

- 1. Attachment 1 168 Heath Road, Leppington
- 2. Attachment 2 168 Heath Road, Leppington



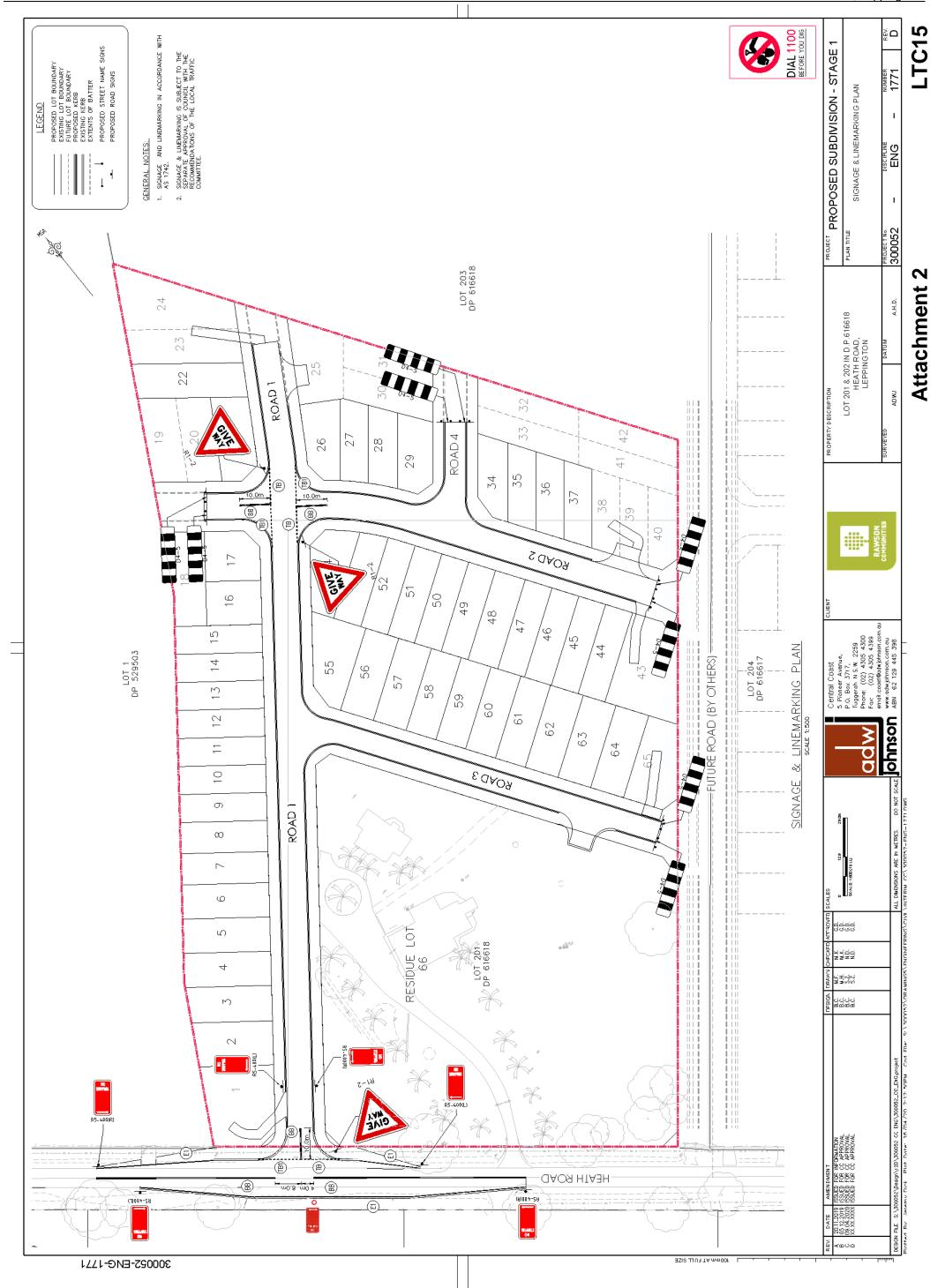


Subject Site



Camden Council 70 Central Ave ORAN PARK N SW 2570 Telephone: 02 4654 7777 Fax: 02 4654 7829 Email: mail@camden.nsw.gov.au

Map Scale: Projection: Date: 1:4514 GDA94 / MGA zone 56 12/06/2020 8:25 AM DISCLAIMER: This map has been prepared from Council records by the Land Information Section. If you intend to rely on this information you should have it verified first. Camden Council accepts no responsibility for any errors or omissions. This map should not be reproduced without the permission of Camden Council.





LTC16

SUBJECT: METIS LANE, ELDERSLIE - SIGNAGE, LINEMARKING AND DEVICES

FROM: Manager Traffic, Depot & Building Services

TRIM #: 20/228491

ELECTRONIC MEETING ITEM DATE: 15 June 2020

PURPOSE OF REPORT

To document approval previously provided by the Local Traffic Committee through an Electronic Meeting for Metis Lane, Elderslie – Signage, Linemarking and Devices.

MAIN REPORT

A signage and line marking plan has been received by Council for the construction of Metis Lane associated with the subdivision of Elderslie, Stage 6. The Location is highlighted on **Attachment 1**. This relates to the Development Application number: DA/2017/1167/1.

The Engineering Drawing No. 22032, Issue. A prepared by Proust & Gardner Consultants provides details of the proposed signage and line marking (**Attachments 2**). The plan is considered to be in accordance with Austroads, Australian Standards and RMS supplements for the placement of regulatory signage and line marking and it is recommended that LTC supports the proposed measures.

Electronic Meeting Reference	Agreed recommendation of the Local Traffic Committee
2020/31	The Local Traffic Committee recommends that Council, approves regulatory signs and line marking associated with the construction of Metis Lane, Elderslie as shown on the Engineering Drawing No. 22032, Issue. A subject to: i. The installation being completed by the applicant at their cost; ii. All signage being sign size A; and iii. Street lighting levels for intersection and devices being in accordance with Australian Standard AS/NZS 1158, subject to further Council approval of the lighting design.

This recommendation was supported unanimously by the four voting members.

This recommendation has been resolved by a Council Officer under Delegated Authority.



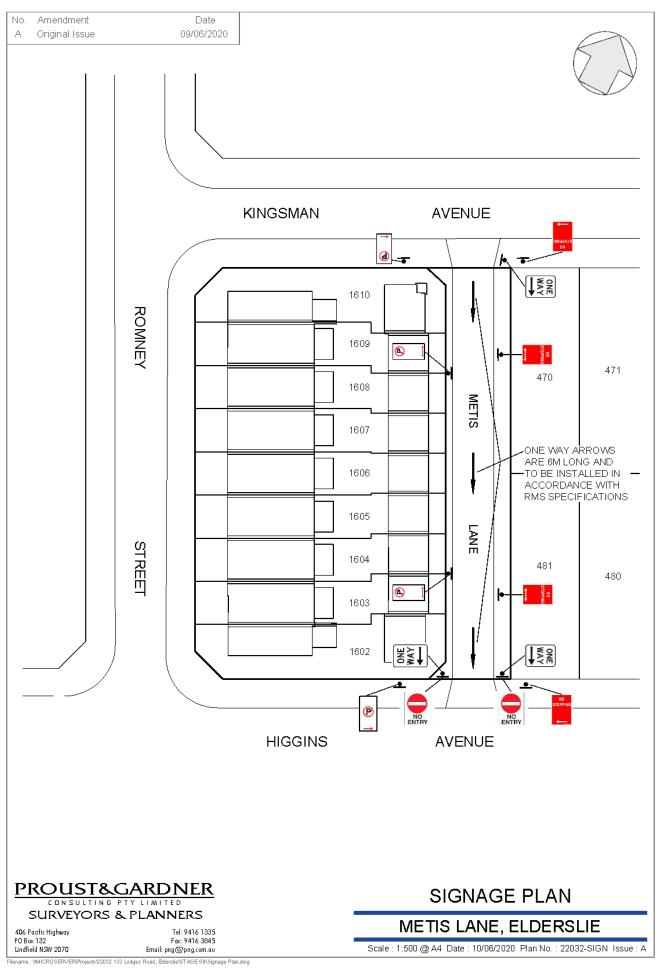
RECOMMENDED

That Council receives and notes the report on Metis Lane, Elderslie – Signage, Linemarking and Devices.

- 1. Attachment 1 Metis Lane
- 2. Attachment 2 Metis Lane

Attachment 1







LTC17

SUBJECT: 36 & 46 RICKARD ROAD AND 35 & 45 BYRON ROAD, LEPPINGTON -

SIGNAGE, LINEMARKING AND DEVICES

FROM: Manager Traffic, Depot & Building Services

TRIM #: 20/228526

ELECTRONIC MEETING ITEM DATE: 26 June 2020

PURPOSE OF REPORT

To document approval previously provided by the Local Traffic Committee through an Electronic Meeting for 36 & 46 Rickard Road and 35 & 45 Byron Road, Leppington - Signage, Linemarking and Devices.

MAIN REPORT

Signage and line marking plans have been received by Council for the construction of new roads associated with the subdivision of 36 & 46 Rickard Road and 35 & 45 Byron Road, Leppington. The Location is highlighted on **Attachment 1**. This relates to the Development Application number: DA/2017/1570/1.

The Engineering Drawing No. 026-17C-CC-S1-0601, Rev. E and 026-17C-CC-S2-0601, Rev. E prepared by Craig & Rhodes Consultants provides details of the proposed signage and line marking (**Attachments 2**). The plans are considered to be in accordance with Austroads, Australian Standards and RMS supplements for the placement of regulatory signage and line marking and it is recommended that LTC supports the proposed measures.

Electronic Meeting Reference	Agreed recommendation of the Local Traffic Committee
2020/32	The Local Traffic Committee recommends that Council, approves regulatory signs and line marking associated with the subdivision of 36 & 46 Rickard Road and 35 & 45 Byron Road, Leppington as shown on the Engineering Drawing No. 026-17C-CC-S1-0601, Rev. E and 026-17C-CC-S2-0601, Rev. E subject to:
	 i. The installation being completed by the applicant at their cost; ii. All signage being sign size A; and iii. Street lighting levels for intersection and devices being in accordance with Australian Standard AS/NZS 1158, subject to further Council approval of the lighting design.

This recommendation was supported unanimously by the four voting members.



This recommendation has been resolved by a Council Officer under Delegated Authority.

RECOMMENDED

That Council receives and notes the report on 36 & 46 Rickard Road and 35 & 45 Byron Road, Leppington - Signage, Linemarking and Devices.

- 1. Attachment 1 Rickard Road & Byron Road
- 2. Attachment 2 Rickard Road & Byron Road

D.A. 2017/1556/1 C.C.

101 D.P.602786 AND LOTS 44A, 44B & 43A D.P.8979 & 36 RICKARD ROAD AND 35 & 45 BYRON ROAD LEPPINGTON

CONSTRUCTION CERTIFICATE

CIVIL WORKS - STAGE

PROPOSED SUBDIVISION OF

SCHOOL STANDES SCHOOL S Attachment 1

CONSTRUCTION CERTIFICATE

SITE OF WORKS

LOCALITY PLAN
NOT TO SCALE

38 RICKARD NLI HOPE DM PTY LTD CAMDEN COUNCIL

PROPOSED SUBDIVISION OF LOT 101 DP 602786 AND LOTS 44A, 44B & 43A DP 8979 36-46 RICKARD RD & 35-45 BYRON RD, LEPPINGTON

DIAL HOO

BEEN CRAIGS


D.A. 2017/1570/1 C.C.

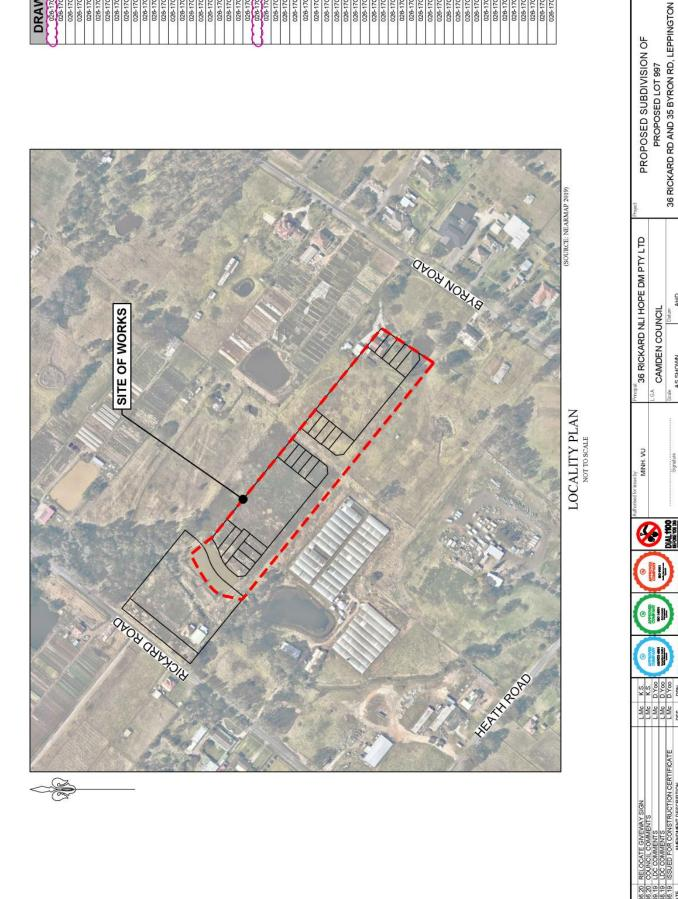
Attachment 1

CONSTRUCTION CERTIFICATE

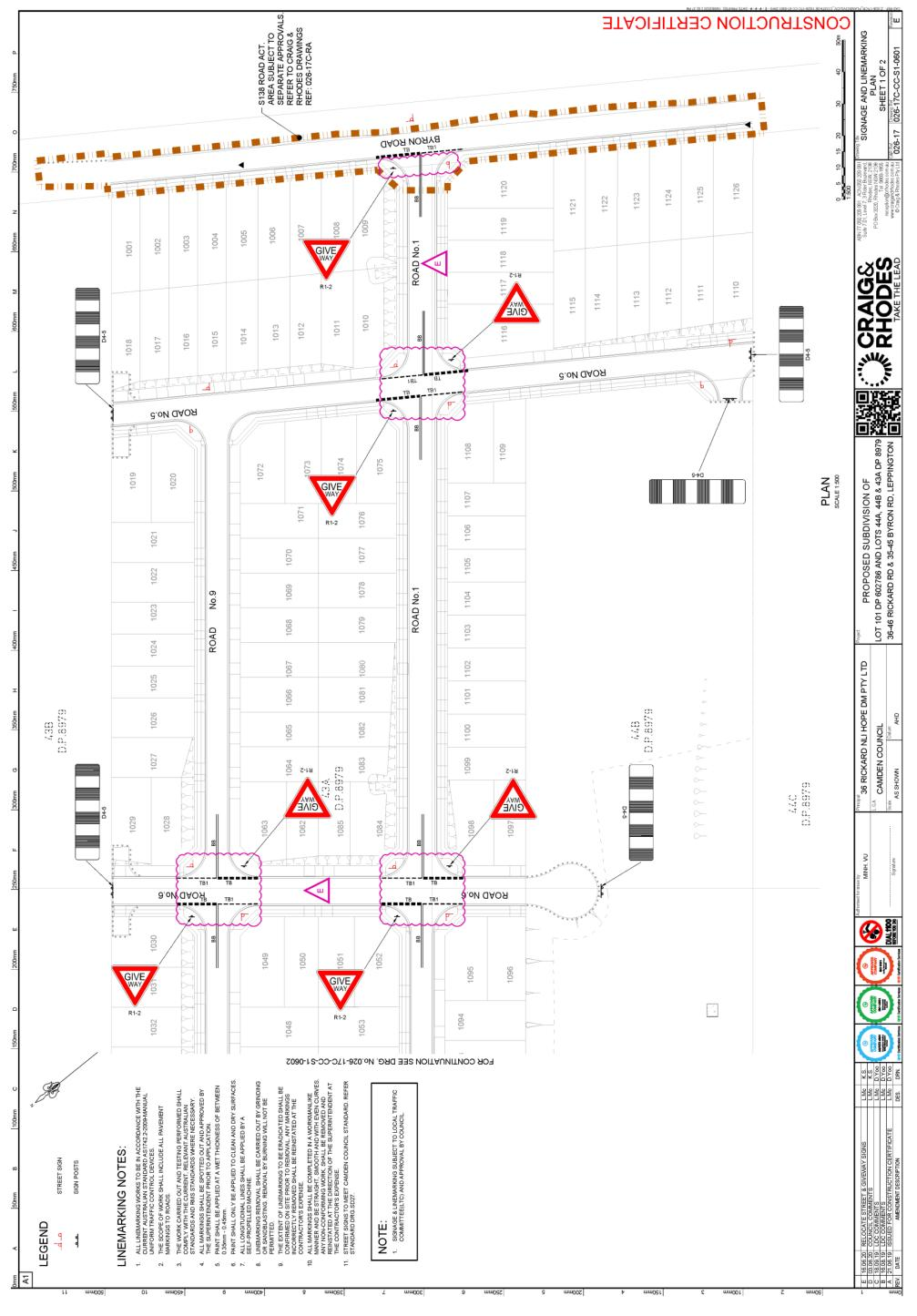
PROPOSED SUBDIVISION OF PROPOSED LOT 997 36 RICKARD ROAD AND 35 BYRON ROAD LEPPINGTON

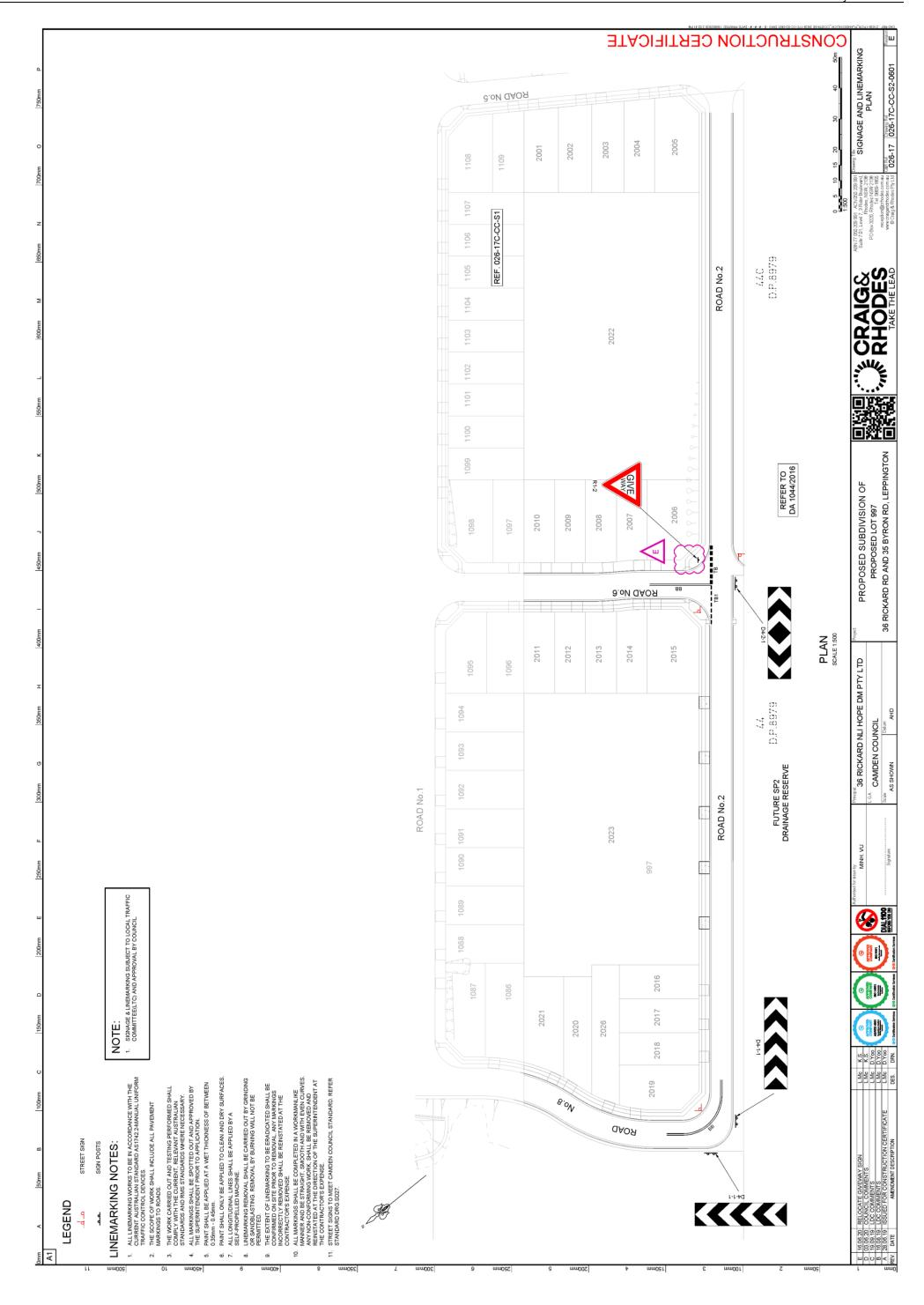
CIVIL WORKS - STAGE 2 CONSTRUCTION CERTIFICATE





This is the report submitted to the Local Traffic Committee held on 4 August 2020 - Page 80







LTC₁₈

SUBJECT: BROUGHTON STREET / MENANGLE ROAD, CAMDEN - COVID

TESTING CENTRE SPECIAL EVENT TRAFFIC MANAGEMENT PLAN

FROM: Manager Traffic, Depot & Building Services

TRIM #: 20/228791

ELECTRONIC MEETING ITEM DATE: 26 June 2020

PURPOSE OF REPORT

To document approval previously provided by the Local Traffic Committee through an Electronic Meeting for Broughton Street / Menangle Road, Camden - COVID Testing Centre Special Event Traffic Management Plan.

MAIN REPORT

A Traffic Management Plan has been received by Council to manage traffic associated with the COVID testing centre at 12 Broughton Street, Camden. Evidence of Public Liability Insurance has also been supplied. We are classifying this activity as a "Special Event". To also assist, Busabout has agreed to direct bus services via Park Street rather than Broughton Street, if needed on any particular day.

The proposal is to hold waiting vehicles on the western side of Menangle Road along the side boundary of No. 2 Broughton Street, whilst the clinic is in operation. Certified traffic controllers will then direct drivers to the clinic where testing is undertaken whilst remaining in their vehicle.

Observations by Council staff indicate that the road space on Menangle Road is sufficient but spikes in attendance (particularly if there are local COVID outbreaks) may result in this arrangement needing to be reviewed. Council officers will continue to monitor the situation and engage with the local community. It is proposed that this arrangement is rolled out from Saturday 27th June 2020 for an initial 3-month period.

Electronic Meeting Reference	Agreed recommendation of the Local Traffic Committee
2020/33	The Local Traffic Committee recommends that Council gives concurrence to the Traffic Management Plan for the operation of the COVID testing centre at 12 Broughton Street, Monday to Friday 8.30am to 5.00pm and on Saturday and Sunday 10.30am to 2.00pm, from Saturday 27 th June to Sunday 27 th September 2020, subject to:
	 i. The event being classified as Class 4, under the RMS Guide to Traffic and Transport Management for Special Events, Version 3.4; ii. Traffic management arrangements shall be implemented in



- accordance with the approved Special Event Traffic Management Plans and associated certified Traffic Control Plans:
- iii. Suspension of parking along Menangle Road along the side boundary of No. 2
- iv. The organisers providing proof of a minimum \$20 million Public Liability Insurance Policy; and
- v. The implementation being completed by the applicant at their cost.

This recommendation was supported unanimously by the four voting members.

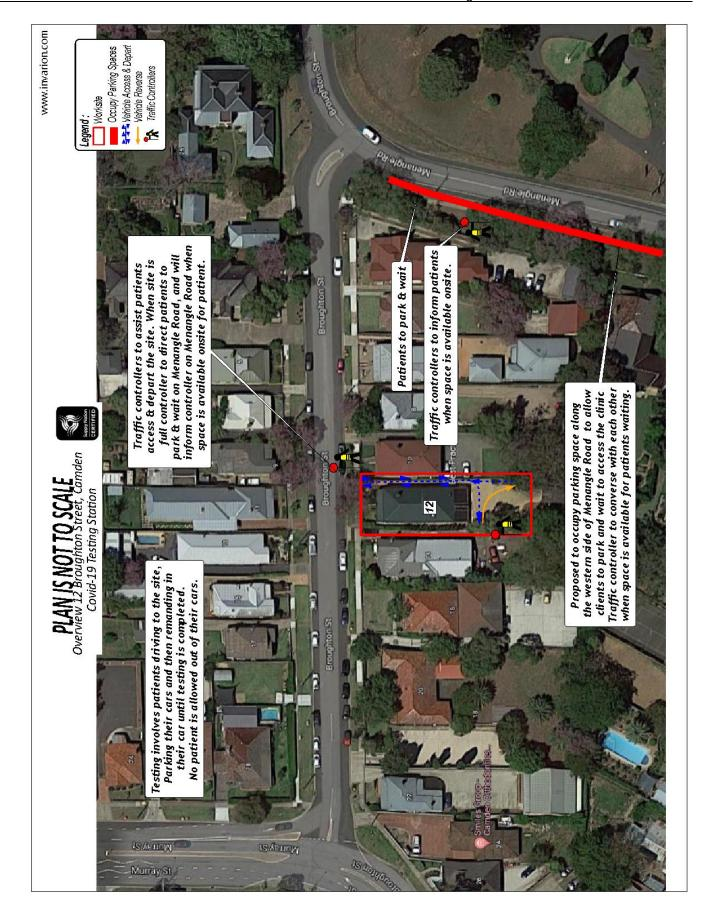
This recommendation has been resolved by a Council Officer under Delegated Authority.

RECOMMENDED

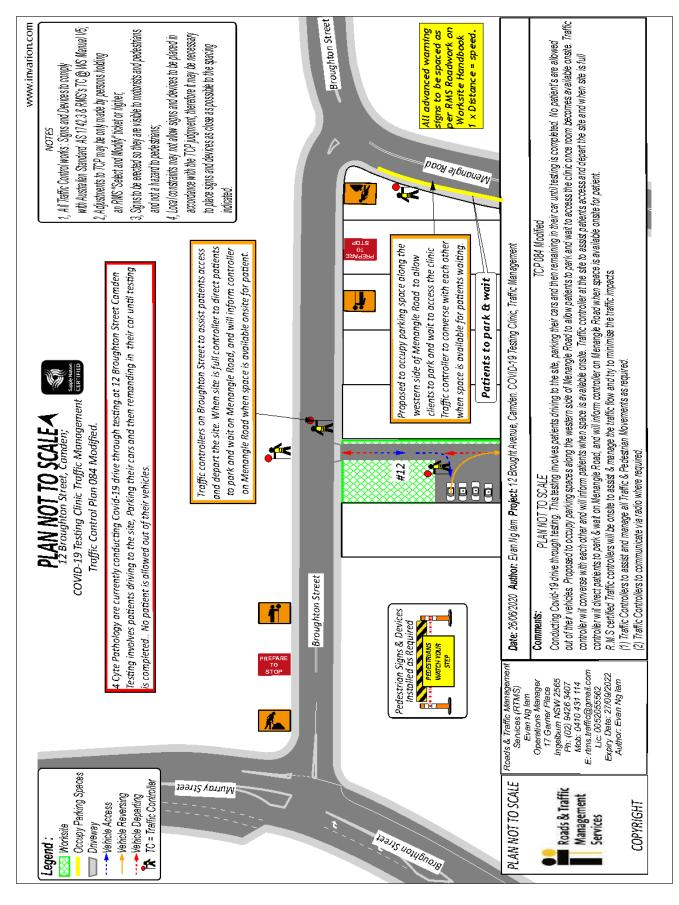
That Council receives and notes the report on Broughton Street / Menangle Road, Camden - COVID Testing Centre Special Event Traffic Management Plan.

- 1. Attachment 1 12 Broughton Street Camden COVID-19 Site
- 2. Attachment 2 12 Broughton Street Camden COVID-19 Site











LTC19

SUBJECT: PLEASANT CIRCUIT, GLEDSWOOD HILLS - SIGNAGE,

LINEMARKING AND DEVICES

FROM: Manager Traffic, Depot & Building Services

TRIM #: 20/228824

ELECTRONIC MEETING ITEM DATE: 17 April 2020

PURPOSE OF REPORT

To document approval previously provided by the Local Traffic Committee through an Electronic Meeting for Pleasant Circuit, Gledswood Hills - Signage, Linemarking and Devices.

MAIN REPORT

A signage and line marking plan has been received by Council for the construction of new roads associated with the subdivision of Gledswood Hills, Stage 6A and 6B. The Location is highlighted on **Attachment 1**. This relates to the Development Application number: DA/2019/903/1.

The Engineering Drawing No.701, Rev.1 (Project number:X14150.07) prepared by Calibre Consultants provides details of the proposed signage and line marking (**Attachments 2**). The plan is considered to be in accordance with Austroads, Australian Standards and RMS supplements for the placement of regulatory signage and line marking and it is recommended that LTC supports the proposed measures.

Electronic Meeting Reference	Agreed recommendation of the Local Traffic Committee
2020/34	The Local Traffic Committee recommends that Council, approves regulatory signs and line marking associated with the subdivision of Gledswood Hills, Stage 6A and 6B as shown on the Engineering Drawing No. 701, Rev.1 (Project number:X14150.07) subject to:
	 i. The installation being completed by the applicant at their cost; ii. All signage being sign size A; and iii. Street lighting levels for intersection and devices being in accordance with Australian Standard AS/NZS 1158, subject to further Council approval of the lighting design.

This recommendation was supported unanimously by the four voting members.



This recommendation has been resolved by a Council Officer under Delegated Authority.

RECOMMENDED

That Council receives and notes the report on Pleasant Circuit, Gledswood Hills - Signage, Linemarking and Devices.

- 1. Attachment 1 Gledswood Hills Stage 6A & 6B
- 2. Attachment 2 Gledswood Hills Stage 6A & 6B

GLEDSWOOD HILLS - STAGES 6A & 6B

ROAD AND DRAINAGE DESIGN

calibregroup.com

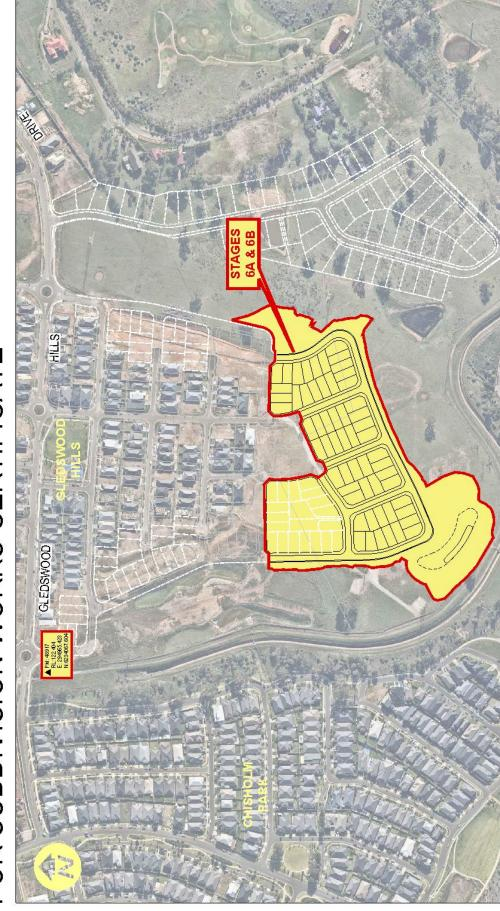
4

EDINENT-KEROSION CONTROL H BASIN CATCHMENT PI DA

4

VOOD HILLS - STAGES 6A & 6B DRAINAGE DESIGN GLEDSW ROAD AND FOR SUBDIVISION

NORKS CERTIFICATE



LGA CAMDEN COUNCIL LOT 501 D.P. 1196628 LOT 41 D.P. 1247205

LOCALITY PLAN N.T.S.





DOO No.:

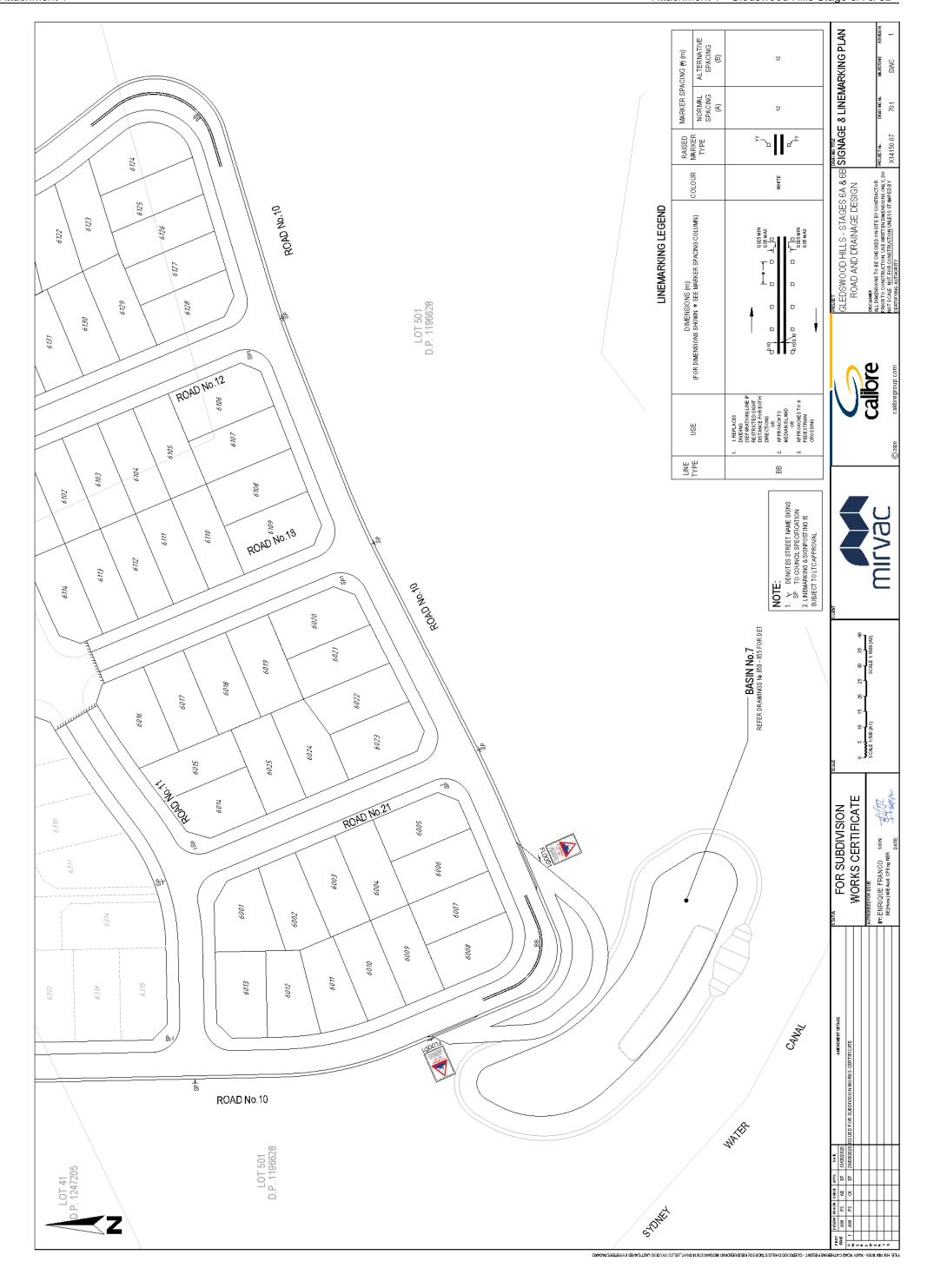
REVISION DATE: 28/05/2020

MILESTONE: SWC

X14150.07 6A & 6B

Attachment 1

This is the report submitted to the Local Traffic Committee held on 4 August 2020 - Page 91







LTC20

SUBJECT: 18 HEATH ROAD, LEPPINGTON - SIGNAGE, LINEMARKING AND

DEVICES

FROM: Manager Traffic, Depot & Building Services

TRIM #: 20/228967

ELECTRONIC MEETING ITEM DATE: 3 July 2020

PURPOSE OF REPORT

To document approval previously provided by the Local Traffic Committee through an Electronic Meeting for 18 Heath Road, Leppington - Signage, Linemarking and Devices.

MAIN REPORT

A signage and line marking plan has been received by Council for the construction of new roads associated with the subdivision of 18 Heath Road, Leppington. The Location is highlighted on **Attachment 1**. This relates to the Development Application number: DA/2018/9251/1.

The Engineering Drawing No. 300178118.02.CC801, Rev. F prepared by SMEC Consultants provides details of the proposed signage and line marking (**Attachments 2**). The plan is considered to be in accordance with Austroads, Australian Standards and RMS supplements for the placement of regulatory signage and line marking and it is recommended that LTC supports the proposed measures.

Electronic Meeting Reference	Agreed recommendation of the Local Traffic Committee
2020/35	The Local Traffic Committee recommends that Council, approves regulatory signs and line marking associated with the subdivision of 18 Heath Road, Leppington as shown on the Engineering Drawing No. 300178118.02.CC801, Rev. F subject to:
	 i. The installation being completed by the applicant at their cost; ii. All signage being sign size A; and iii. Street lighting levels for intersection and devices being in accordance with Australian Standard AS/NZS 1158, subject to further Council approval of the lighting design.

This recommendation was supported unanimously by the four voting members.

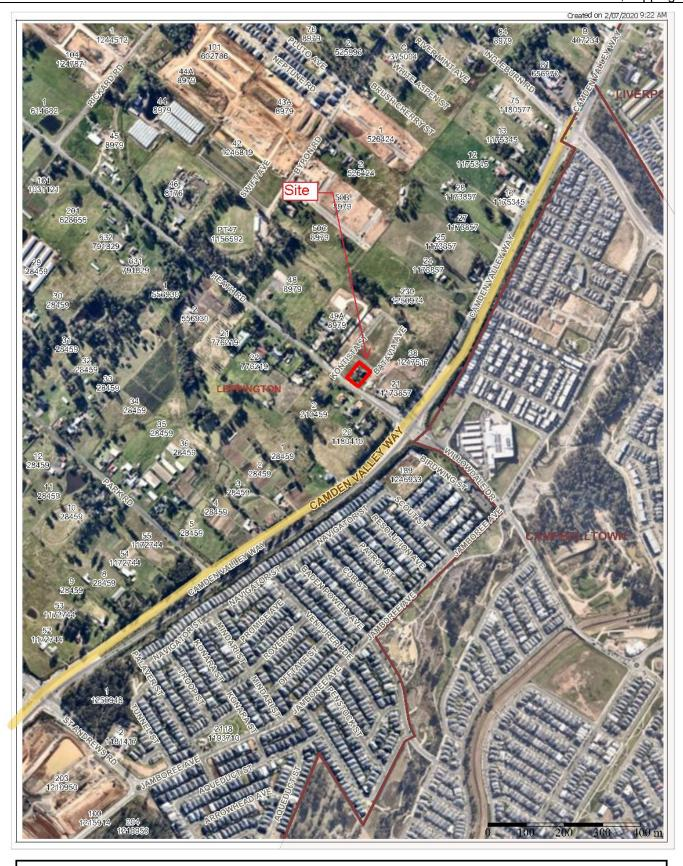


This recommendation has been resolved by a Council Officer under Delegated Authority.

RECOMMENDED

That Council receives and notes the report on 18 Heath Road, Leppington - Signage, Linemarking and Devices.

- 1. Attachment 1 18 Heath Road, Leppington
- 2. Attachment 2 18 Heath Road, Leppington





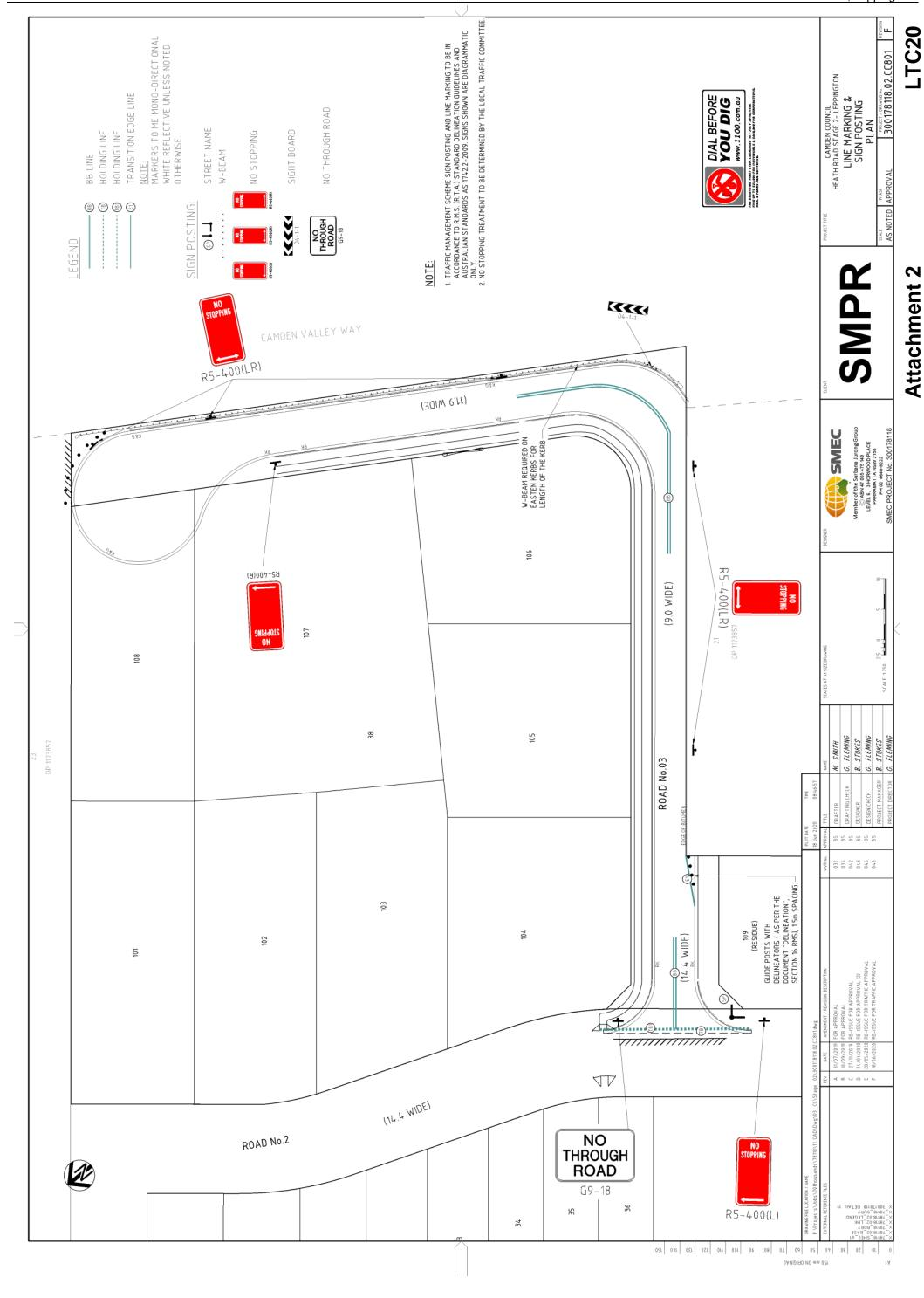


Subject Site



Camden Council 70 Central Ave OR AN PARK NSW 2570 Telephone: 02 4854 7777 Fax: 02 4854 7829 Email: mail@oamden.nsw.gov.au

Map Scale: Projection: Date: 1:9028 GDA94 / MGA zone 56 2/07/2020 9:22 AM DISCLAIMER: This map has been prepared from Council records by the Land Information Section. If you intend to rely on this information you should have it verified first. Camden Council accepts no responsibility for any errors or omissions. This map should not be reproduced without the permission of Camden Council.





LTC21

SUBJECT: INGLEBURN ROAD AND HEATH ROAD, LEPPINGTON - SPEED LIMIT

CHANGE

FROM: Manager Traffic, Depot & Building Services

TRIM #: 20/229019

ELECTRONIC MEETING ITEM DATE: 10 July 2020

PURPOSE OF REPORT

To document approval previously provided by the Local Traffic Committee through an Electronic Meeting for the Speed Limit Change on Ingleburn Road and Heath Road, Leppington.

MAIN REPORT

This report is an Informal Item to advise the Local Traffic Committee of the upcoming changes to current speed limits on Ingleburn Road and Heath Road, Leppington.

Following a request from Camden Council to review current speed limits on Ingleburn Road and Heath Road, Transport for NSW (formally RMS) carried out a detailed review. As a result, Council has been advised by Transport for NSW that the speed limit on Ingleburn Road and Heath Road, Leppington will be reduced from 80km/h to 70km/h in both directions between Eastwood Road and Camden Valley Way (Attachment 1). The reduced 70 km/h speed limit is based on the recent developments along Ingleburn Road and Heath Road. The new speed limit is expected to bring significant road safety benefits to the residents and road users in this area.

Transport for NSW expects the new speed limit signs to be installed from 17 July 2020.

Electronic Meeting Reference	Agreed recommendation of the Local Traffic Committee
2020/36	That the report be noted.

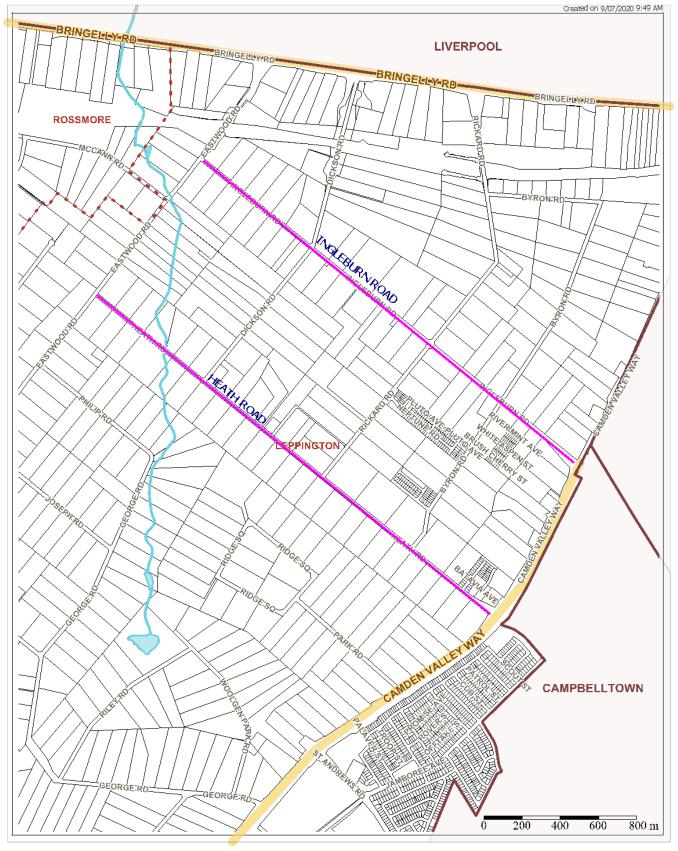
RECOMMENDED

That Council receives and notes the report on Ingleburn Road and Heath Road, Leppington - Speed Limit Change.

ATTACHMENTS

1. Attachment 1 - Speed Limit Change - Ingleburn Road and Heath Road







DISCLAIMER: This map has been prepared from Council records by the Land Information Section. If you intend to rely on this information you should have it verified first. Camden Council accepts no responsibility for any errors or omissions. This map should not be reproduced without the permission of Camden Council.



LTC22

SUBJECT: HENRIETTA DRIVE, SPRING FARM - SIGNAGE, LINEMARKING AND

DEVICES

FROM: Manager Traffic, Depot & Building Services

TRIM #: 20/229103

ELECTRONIC MEETING ITEM DATE: 10 July 2020

PURPOSE OF REPORT

To document approval previously provided by the Local Traffic Committee through an Electronic Meeting for Henrietta Drive, Spring Farm - Signage, Linemarking and Devices.

BACKGROUND

Speed cushions are proposed on Henrietta Drive to reduce vehicle speeds on the approach to the bend at Ingham Street.

MAIN REPORT

The southern section of Henrietta Drive connects with Ingham Street at the bend in the road as shown in **Attachment 1**. This section of road is 8 metres wide with a dashed centreline and a default speed limit of 50km/h. The road passes through a small reserve in this location.

Skid marks and community feedback indicate that anti-social driver behaviour occurs at this location. It is therefore considered that speed cushions may be an appropriate measure to encourage drivers to slow down when approaching and driving away from the road curve. A solar powered streetlight is also proposed to ensure the cushions are visible at night. There would be minimal impact on residential properties as the light and speed cushion are bounded by the reserve.

Consultation was undertaken with owner and occupiers adjacent to the reserve. Two responses were received. One respondent requested additional speed cushions near the intersection with Java Street. At this stage it is not recommended to implement additional cushions, as Council is in the process of developing a project to further embellish the reserve. Another submission supported the proposal however requested that the speed cushions be shifted away from their property to minimise impact of associated noise. The respondent has been advised that the cushions are not proposed directly outside their property, but rather it was just an advisory warning sign, and that the speed cushions would be situated approximately 40 metres from their property boundary.

FINANCIAL AND ASSET MANAGEMENT IMPLICATIONS

There are no financial implications as a result of these works. The project will be funded from within the existing budget for the 2020/21 financial year, at an estimated cost of \$9,000.



CONCLUSION

It is considered that speed cushions would enhance road safety at the southern end of Henrietta Drive where it meets Ingham Street, and it is recommended that the committee support these facilities.

Electronic Meeting Reference	Agreed recommendation of the Local Traffic Committee
2020/37	The Local Traffic Committee recommends that Council approve the installation of a set of two speed cushions, with associated markings and signage (W3-4 and W5-10) and lighting, in Henrietta Drive, Spring Farm on the approach to Ingham Street.

This recommendation was supported unanimously by the four voting members.

This recommendation has been resolved by a Council Officer under Delegated Authority.


RECOMMENDED

That Council receives and notes the report on Henrietta Drive, Spring Farm - Signage, Linemarking and Devices.

ATTACHMENTS

1. Attachment 1 - Henretta Drive, Spring Farm









Subject Site

Ingham Street, Spring Farm

Camden Council 70 Central Ave ORAN PARK NSW 2570 Telephone: 02 48547777 Fax: 02 48547829 Email: mail@camden.nsw.gov.au

Map Scale: Projection: Date:

1:700 GDA94 / MGA zone 56 15/04/2020 8:51 AM



DISCLAIMER: This map has been prepared from Council records by the Land Information Section. If you intend to rely on this information you should have it verified first. Camden Council accepts no responsibility for any errors or omissions. This map should not be reproduced without the permission of Camden Council.



LOCAL TRAFFIC COMMITTEE

LTC23

SUBJECT: 5 LUFF CLOSE, ORAN PARK - SIGNAGE, LINEMARKING AND

DEVICES

FROM: Manager Traffic, Depot & Building Services

TRIM #: 20/229222

ELECTRONIC MEETING ITEM DATE: 17 July 2020

PURPOSE OF REPORT

To document approval previously provided by the Local Traffic Committee through an Electronic Meeting for 5 Luff Close, Oran Park – Signage, Linemarking and Devices.

MAIN REPORT

A signage and line marking plan has been received by Council for the construction of parking bays associated with the subdivision of 5 Luff Close, Oran Park. The Location is highlighted on **Attachment 1**. This relates to the Development Application number: DA/2019/654/1.

The Engineering Drawing No.703, Rev.6 (Project number: L06002-80) prepared by Calibre Consultants provides details of the proposed signage and line marking (**Attachments 2**). The plan is considered to be in accordance with Austroads, Australian Standards and RMS supplements for the placement of regulatory signage and line marking and it is recommended that LTC supports the proposed measures.

Electronic Meeting Reference	Agreed recommendation of the Local Traffic Committee			
2020/38	The Local Traffic Committee recommends that Council, approves regulatory signs and line marking associated with the subdivision of 5 Luff Close, Oran Park as shown on the Engineering Drawing No. 703, Rev.6 (Project number: L06002-80) subject to:			
	 i. No Stopping sign (r5-400(L)) on the western end of Marcus Lane Way be changed to No Stopping sign (r5-400(R)); ii. No Stopping sign (r5-400(L&R)) on the southeast corner of Marcus Lane Way and Seton Street be removed; iii. No Parking "Wedding or Funeral Vehicles excepted" sign (r5-455) on the eastern end of Marcus Lane Way be changed to No Parking (r5-40) sign; iv. The installation being completed by the applicant at their cost; v. All signage being sign size A; and vi. Street lighting levels for intersection and devices being in accordance with Australian Standard AS/NZS 1158, subject to further Council approval of the lighting design. 			



This recommendation was supported unanimously by the four voting members.

This recommendation has been resolved by a Council Officer under Delegated Authority.

RECOMMENDED

That Council receives and notes the report on 5 Luff Close, Oran Park – Signage, Linemarking and Devices.

ATTACHMENTS

- 1. Attachment 1 5 Luff Close, Oran Park
- 2. Attachment 2 5 Luff Close, Oran Park

ORAN PARK DEVELOPMENT

CHURCH SITE MARCUS LOANE WAY

calibregroup.com

PARK DEVELOPMENT SITE MARCUS LOANE WAY

APPLICATION & CONSTRUCTION CERTIFICATES

SOIL & WATTER MANAGEMENT NOTES & DETAILS
SITE SECTIONS LONGSECTION & JOINT DETAILS
CARPARK SETOUT & LONGSECTION & TYP TREE PIT DETAILS ENGINEERING PLAN 301 SOIL & EROSION & ENGINEERING 302 SOIL & WATER MANAGEMENT NO 001 GENERAL NOTES AND LEGEND ROADWORKS PLANS 701 TRAFFIC CONTROL PLAN 702 PAVEMENT PLAN (703 SIGNAGE & LINEMARKING DRAWING LIST No. Drawing Title GENERAL 000 COVER SHEET

> LGA CAMDEN COUNCIL CATHERINERIE MARCUS LOANE WAY PARKING CHURCH SITE SSM 175276 R.L. 91,895 SSM 175275 R.L. 93.15



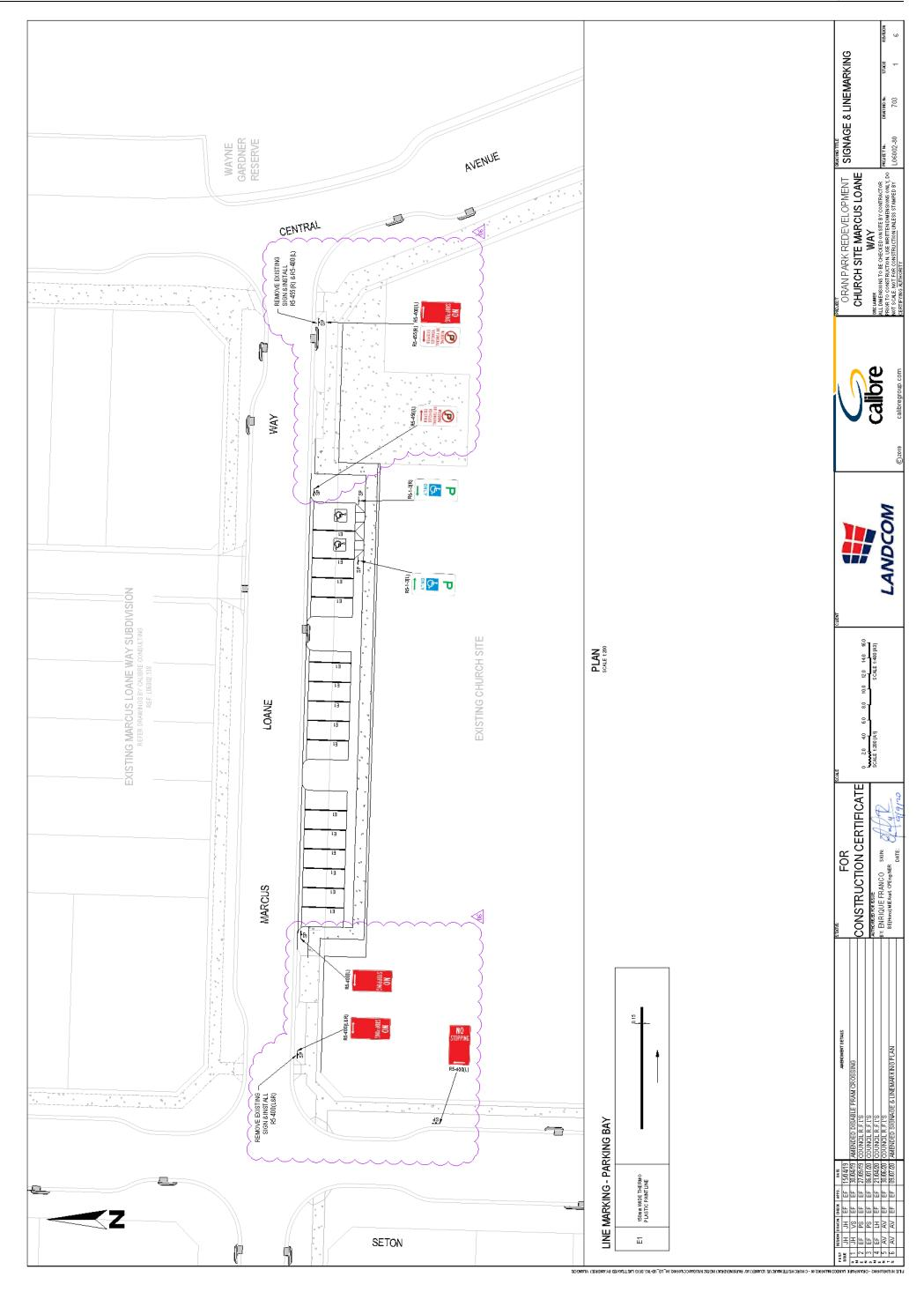
LOT 1601 D.P. 1153030

LOCALITY PLAN



Attachment 1

Mestone: Reuision Date:
DA/CC 09/07/2020





LOCAL TRAFFIC COMMITTEE

LTC24

SUBJECT: RICKARD ROAD, LEPPINGTON - LEPPINGTON TEMPORARY CAR

PARK - SIGNAGE AND MARKING PLAN

FROM: Manager Traffic, Depot & Building Services

TRIM #: 20/229245

ELECTRONIC MEETING ITEM DATE: 24 July 2020

PURPOSE OF REPORT

To document approval previously provided by the Local Traffic Committee through an Electronic Meeting for Rickard Road, Leppington - Leppington Temporary Car Park - Signage and Marking Plan.

MAIN REPORT

Transport for NSW is proposing to construct a new multi deck carpark over a portion of the existing commuter carpark, resulting in the temporary loss of approximately 250 commuter parking spaces on the western side of Rickard Road, for a period of approximately two years.

Council has agreed to support the project by constructing a temporary commuter carpark on the eastern side of Rickard Road, funded by Transport for NSW. This also incorporates a new roundabout on Rickard Road proposed to be in situ until the road is upgraded to its final form, the planning for which is underway by Council. The Location is highlighted on **Attachment 1**.

The Engineering Drawing No.2020-006, Amendment P3 prepared by Council provides details of the proposed signage and line marking (**Attachments 2**) associated with the proposed temporary roundabout on Richard Road. The plan is considered to be in accordance with Austroads, Australian Standards and RMS supplements for the placement of regulatory signage and line marking and it is recommended that LTC supports the proposed measures.

Electronic Meeting Reference	Agreed recommendation of the Local Traffic Committee
2020/39	The Local Traffic Committee recommends that Council, approves regulatory signs and line marking associated with the construction of a temporary roundabout on Rickard Road, in the vicinity of Leppington station as shown on the Engineering Drawing No. No.2020-006, Amendment P3.

This recommendation was supported unanimously by the four voting members.

This recommendation has been resolved by a Council Officer under Delegated Authority.



RECOMMENDED

That Council receives and notes the report on Rickard Road, Leppington - Leppington Temporary Car Park - Signage and Marking Plan.

ATTACHMENTS

- 1. Attachment 1 Leppington Carpark
- 2. Attachment 2 Leppington Carpark





Subject Site

Camden Council
70 Central Ave
ORAN PARK NSW 2570
Telephone: 02 4654 7777
Fax: 02 4654 7829
Email: mail@camden.nsw.gov.au

Map Scale: 1:9028 Projection: GDA94 / MGA zone 56 Date: 31/07/2020 8:33 AM DISCLAIMER: This map has been prepared from Council records by the Land Information Section. If you intend to rely on this information you should have it verified first. Camden Council accepts no responsibility for any errors or omissions. This map should not be reproduced without the permission of Camden Council.

Attachment 2

