

Local Traffic Committee Business Paper

Committee Meeting 15 November 2016

Council Office 70 Central Avenue Oran Park



LOCAL TRAFFIC COMMITTEE 15 November 2016

Dear Sir/Madam

You are advised that the next Local Traffic Committee is scheduled for 15 November 2016, commencing at 9.30am at Council Office, 70 Central Avenue, Oran Park.

Local Traffic Committee members are issued with a full set of business papers of proposed items with supportive information where required. Site inspections are recommended to help minimise the Committee's business and improve member's understanding of the issues reported in this Agenda.

Should you require and further information prior to the meeting please contact Council's Traffic Engineer Mr Sophak Eng (4645 5026).

Your sincerely

VINCE CAPALDI DIRECTOR COMMUNITY INFRASTRUCTURE

Background

The Roads and Maritime Services (RMS) is legislated as the Authority responsible for the control of traffic on all NSW Roads. In order to deal with the large number and range of traffic related matters, RMS has delegated certain aspects of the control of traffic on local roads to Council (under the Transport Administration Act 1988). To exercise this delegation, Councils must establish a Local Traffic Committee (LTC) and obtain the advice of the RMS and NSW Police.

Role of the Committee

The LTC is primarily a technical review and advisory committee which considers the technical merits of proposals and ensures that current technical guidelines are considered. It provides recommendations to Council on traffic and parking control matters and the provision of traffic control facilities and prescribed traffic control devices for which Council has delegated authority. The Committee also advises on traffic matters arising from development applications (regulatory signage and line marking only), special events and road safety issues.

Committee Delegations

The LTC has no decision-making powers. Council must refer all traffic related matters to the Local Traffic Committee prior to exercising its delegated functions. Matters related to State Roads or functions that have not been delegated to Council must be referred directly to the RMS or relevant organisation.

The Committee provides recommendations to Council. Council is not bound by the advice of its LTC. Council can choose not to proceed with a recommendation of the Local Traffic Committee by not endorsing it at a Council Meeting where the minutes are presented.

Should Council wish to act contrary to the advice of the Committee or if that advice is not supported unanimously by the Committee members, Council must write to both the RMS and NSW Police, who may then choose to appeal to the Regional Traffic Committee within 14 days.

Committee Membership

The LTC is made up of four formal voting members. The members are as follows:

- one representative of Council as nominated by Council;
- one representative of the NSW Police from each Local Area Command (LAC) within the LGA;
- one representative from the RMS; and
- the local State Member(s) of Parliament (MP) or their nominee.

Where the Council area is represented by more than one MP or covered by more than one Police LAC, representatives are only permitted to vote on matters within their electorate or LAC.

The role of the four voting members is to:

- review the information provided to the committee.
- advise whether or not the technical justification of facilities meet the relevant guidelines and standards (facilities include lines, signs and devices).
- ensure that the recommendations conform to the matters being referred to and should be recommended for Council to endorse.

In relation to this:

- I. The council representatives and Local Members of Parliament (or representative) typically consider the interests of Council and its constituents. Both representatives on the Committee provide valued local knowledge.
- II. The Road and Maritime Services (RMS) representative provides advice on compliance of the matters with regards to various standards and guidelines.
- III. The NSW Police representative provides input on implications for the road network, particularly where a proposal may affect road safety.

The Committee may also have additional informal (non-voting) advisors. These may include:

- Council Officers
- Chamber of Commerce representatives
- Bus Operator representatives
- Other representatives as determined from time to time.

The informal advisors are not required to attend every LTC meeting. Their attendance is only necessary when items appear on the Agenda which affect their area of expertise or responsibility. The informal advisors are not entitled to a vote.

Please note there is no public gallery for these meetings.

LTC Business Paper

Council is responsible for preparing an LTC agenda and circulates to all formal members and informal advisors of the committee approximately one week prior to the meeting. This will allow members to fully consider the issues and determine their response on each item.

Council encourages each member of the LTC to undertake a site visit prior to considering any proposal. Site visits may be undertaken individually or organised with Council's Traffic Engineer(s).

COMMON ABBREVIATIONS

BCA Building Code of Australia
CC Construction Certificate

CLEP Camden Local Environmental Plan

CP Contributions Plan

CRSO Community Road Safety Officer

DA Development Application
DCP Development Control Plan
DDCP Draft Development Control Plan

DPI Department of Planning & Infrastructure

DoT NSW Department of Transport
EEP Enhanced Enforcement Programs
EIA Environmental Impact Assessment
EIS Environmental Impact Statement

EP&A Act Environmental Planning & Assessment Act

GLS Graduated Licensing Scheme
LEP Local Environmental Plan
LAP Local Approvals Policy

LBR Log Book Run

LGA Local Government Area LTC Local Traffic Committee

MACROC Macarthur Regional Organisation of Councils
MYDAP Macarthur Young Drivers Assistance Program

PAMP Pedestrian Access and Mobility Plan

REP Regional Environmental Plan

RMS Roads & Maritime Services (incorporating former Roads & Traffic

Authority)

RTA Roads and Traffic Authority of NSW (now part of RMS)

RTC Regional Traffic Committee

SEPP State Environmental Planning Policy

SETMP Special Event Transport Management Plan

SRA State Rail Authority "Rail Corp"

SREP Sydney Regional Environmental Plan

SSP School Safety Program TCP Traffic Control Plan

TIA Traffic Impact Assessment TMP Traffic Management Plan

TfNSW Transport for New South Wales, also commonly referred to as the

NSW Department of Transport

WSROC Western Sydney Regional Organisation of Councils



ORDER OF BUSINESS - LOCAL TRAFFIC COMMITTEE

Present Apologies	3
Confirm a 2016.	and adopt Minutes of the Local Traffic Committee Meeting held 18 October
Local Tra	ffic Committee Tuesday 15 November 2016
LTC01	Business Arising From The Committee's Last Report5
MATTER	S OUTSTANDING
LTC02	Status Of Local Traffic Committee Recommendations And Actions 6
SIGNS, L	INES & DEVICES
LTC03	Elizabeth Street, Camden - Roundabout At The Intersection With Mitchell Street7
LTC04	Telopea Circuit, Mount Annan - No Stopping Restrictions10
LTC05	Edward Street, Camden - 15 Minute Timed Parking Restrictions At Macarthur Disability Services Centre12
LTC06	Camden Valley Way, Elderslie - Traffic Signals At The Macarthur Road Intersection16
LTC07	Patherton Place And Stuckey Place, Narellan Vale - Give Way And Centreline Treatments20
LTC08	Camden Acres Drive, Elderslie - Give Way And Centrelines At Intersection With Lodges Road25
LTC09	Seton Street, Oran Park - Give Way Treatment28
LTC10	Oran Park Drive And Peter Brock Drive, Oran Park - Additional Bus Stops31
LTC11	Bourne Ridge, Oran Park - Give Way Treatments35
PERMAN	IENT ITEMS
LTC12	Permanent Items
ELECTR	ONIC MEETING ITEMS
LTC13	Firth Avenue, Oran Park - Signage, Linemarking And Devices40
LTC14	Camden Valley Way, Catherine Field - Signage, Linemarking And Devices Associated With Subdivision Of Nos. 719, 721, 729 And 735 44
LTC15	Longview Road, Gledswood Hills - The Hermitage Stage 24B Subdivision - Signage, Linemarking And Devices49



Longview Road, Gledswood Hills - The Hermitage Stage 11 Subdivision Signage, Linemarking And Devices	. 53
Emerald Hills Drive, Leppington - Emerald Hills Estate Signage Linemarking And Devices	. 58
Peter Brock Drive, Oran Park - Signage, Linemarking And Devices Between Oran Park Drive And South Circuit (East)	. 63
Oran Park South Development Tranche 31 Stage 2 - Signage, Linemarking And Devices	. 72
Crest Way, Beattie Street And Kerillian Street, Gledswood Hills - Signage, Linemarking And Devices	. 76
Pioneer Street, Gregory Hills - No Stopping Restrictions	. 80
Rochford Road, Gledswood Hills - Signage, Linemarking And Devices	. 84
Australian Red Cross Blood Service Donormobile Vehicle - Temporary Suspension Of Parking Bays In 2017	. 88
White Ribbon Day Community Breakfast - Temporary Suspension Of Parking Bays On Oxley Street	. 91
Turner Road, Currans Hill - No Stopping Restrictions Associated With The Development Of Lot 105 Turner Road	. 94
	Subdivision Signage, Linemarking And Devices Emerald Hills Drive, Leppington - Emerald Hills Estate Signage Linemarking And Devices Peter Brock Drive, Oran Park - Signage, Linemarking And Devices Between Oran Park Drive And South Circuit (East) Oran Park South Development Tranche 31 Stage 2 - Signage, Linemarking And Devices Crest Way, Beattie Street And Kerillian Street, Gledswood Hills - Signage, Linemarking And Devices Pioneer Street, Gregory Hills - No Stopping Restrictions Rochford Road, Gledswood Hills - Signage, Linemarking And Devices Australian Red Cross Blood Service Donormobile Vehicle - Temporary Suspension Of Parking Bays In 2017 White Ribbon Day Community Breakfast - Temporary Suspension Of Parking Bays On Oxley Street Turner Road, Currans Hill - No Stopping Restrictions Associated With

BUSINESS WITHOUT NOTICE

DATE OF NEXT LOCAL TRAFFIC COMMITTEE MEETING - TUESDAY 20 DECEMBER 2016

INFORMAL ITEMS



LTC01

SUBJECT: BUSINESS ARISING FROM THE COMMITTEE'S LAST REPORT

FROM: Traffic Engineer TRIM #: 16/310895

The Local Traffic Committee report dated 18 October 2016 was presented to the Council meeting on 8 November 2016. Council adopted the Local Traffic Committee's recommendations without amendment.

RECOMMENDED

That the recommendations of the Committee's report dated 18 October 2016 be adopted.



LTC02

SUBJECT: STATUS OF LOCAL TRAFFIC COMMITTEE RECOMMENDATIONS

AND ACTIONS

FROM: Team Leader Infrastructure Planning

TRIM #: 16/310901

Work instructions are being prepared for recommendations of the Local Traffic Committee from the meeting on 18 October 2016, as follows:

- Holdsworth Drive, Narellan Vale No Stopping restrictions;
- Queen Street, Narellan Bus Zone and No Stopping restrictions;
- Elyard Street and Queen Street, Narellan Two hour parking, Loading Zone, and No Parking Restrictions;
- Mount Annan Drive, Mount Annan Edgelines;
- Dairy Street and Central Avenue, Oran Park Time restricted parking;
- Swansona Avenue, Mount Annan Centrelines;
- Cameron Circuit, Harrington Park No Stopping Restrictions and centerlines; and
- Donovan Boulevard, Gregory Hills Bus Stops.

Bus Zones have been installed on South Circuit, Oran Park. Timed parking on John Street, Camden, is subject to Council progressing with construction of a decked car park in Oxley Street.

RECOMMENDED

That the status report on outstanding Local Traffic Committee recommendations and actions be noted.



LTC03

SUBJECT: ELIZABETH STREET, CAMDEN - ROUNDABOUT AT THE

INTERSECTION WITH MITCHELL STREET

FROM: Team Leader Infrastructure Planning

TRIM #: 15/348356

PURPOSE OF REPORT

To seek Local Traffic Committee concurrence for regulatory signage and line marking associated with the construction of a roundabout at the Mitchell Street/Elizabeth Street intersection, Camden.

BACKGROUND

Council has accepted grant funding from the Infrastructure Investment Black Spot Programme to develop a roundabout in Elizabeth Street to address crash patterns. Signs, lines and devices associated with this facility is the subject of this report.

MAIN REPORT

Council has accepted grant funding from the Federal Government's Infrastructure Investment Black Spot Programme to install a roundabout at the intersection of Elizabeth Street and Mitchell Street, Camden, to address specific crash patterns.

Public consultation on this facility was undertaken in April 2016 with 212 property owners and 283 Occupiers. 4 responses were received with no objections. However one respondent did not believe there was a need for a roundabout at this location.

Signage, linemarking and devices are identified on the Drawing Number 110177/CC410 (see **Attachment 1**) prepared by J Wyndam Prince on behalf of Council.

FINANCIAL IMPLICATIONS

The design and construction of this project is fully funded by the Infrastructure Investment Black Spot Programme which has granted an extension for completion by the end of December 2016.

CONCLUSION

A roundabout has been designed at the intersection of Elizabeth Street and Mitchell Street, Camden, to address the crash history at this location. Appropriate signage and linemarking has been incorporated into the design and it is recommended that the Committee supports these treatments.

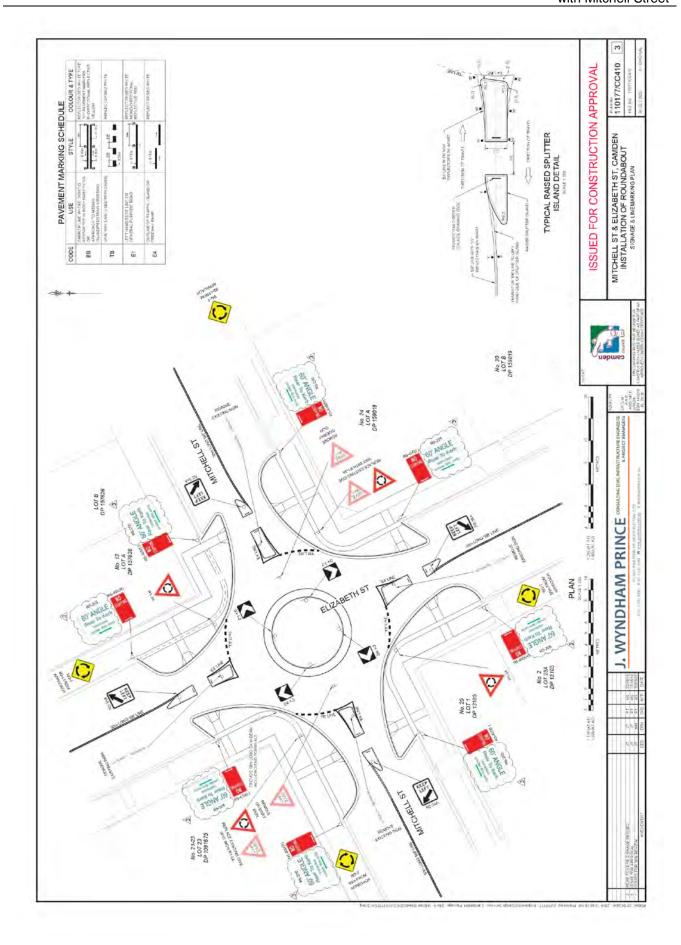


RECOMMENDED

The Local Traffic Committee recommends that Council in Elizabeth Street, Camden, supports the signage, linemarking and devices associated with the design of a roundabout at the intersection with Mitchell Street, as detailed in Drawing Number 110177/CC410.

ATTACHMENTS

1. Engineering Drawing - Elizabeth Street, Camden - Roundabout at the Intersection with Mitchell Street





LTC04

SUBJECT: TELOPEA CIRCUIT, MOUNT ANNAN - NO STOPPING RESTRICTIONS

FROM: Manager Infrastructure Planning

TRIM #: 16/309407

PURPOSE OF REPORT

To seek Local Traffic Committee concurrence for the installation of No Stopping restrictions in Telopea Circuit, Mount Annan, on the boundary with Telopea Reserve.

BACKGROUND

Changes are proposed to parking controls in Telopea Circuit, Mount Annan, in order to enhance maneuverability of vehicles and cater for emergency access.

MAIN REPORT

The section of Telopea Circuit adjacent to Telopea Reserve measures 5.4m in width, which makes it difficult for vehicles to maneuver into and out of driveways when vehicles are parked opposite. In response to concerns raised by the community, restricting parking along the roadway adjacent to the boundary of Telopea Reserve would cater for enhanced access to and from driveways, improved traffic flow and cater for emergency access to the reserve.

Consultation has been undertaken with affected owners and occupiers. Four responses were received with three supporting the proposal and one response against the proposal.

FINANCIAL AND ASSET MANAGEMENT IMPLICATIONS

It is proposed that the cost be funded from the RMS Block Grant (Traffic Facilities Component) for the 2016/17 financial year.

CONCLUSION


It is considered that the No Stopping restrictions would cater for emergency access to the Reserve and would enhance traffic flow and access to and from driveways.

RECOMMENDED

The Local Traffic Committee recommends that Council in Telopea Circuit, Mount Annan, adjacent to Telopea Reserve, approves the installation of 110 metres of No Stopping restrictions (R5-400 signage).

ATTACHMENTS

1. Telopea Circuit, Mount Annan - No Stopping Restrictions





LTC05

SUBJECT: EDWARD STREET, CAMDEN - 15 MINUTE TIMED PARKING

RESTRICTIONS AT MACARTHUR DISABILITY SERVICES CENTRE

FROM: Manager Infrastructure Planning

TRIM #: 16/16338

PURPOSE OF REPORT

To seek Local Traffic Committee concurrence for the installation of timed parking restrictions in Edward Street, Camden.

BACKGROUND

Following a request from Macarthur Disability Services (MDS) for a provision of a drop off and pick up facility outside the MDS Centre in Edward Street, it is proposed that a 15 minute parking zone be installed to address this issue.

MAIN REPORT

Council has been liaising with the MDS in Camden for a provision of a drop off and pick up facility for MDS's customer transportation van on Edward Street, outside the MDS Centre. It was advised that vehicles are often parked outside the MDS Centre, making it difficult for the transportation van to drop off or pick up people from the centre. Due to the needs of the MDS clients, it is less practical to drop off or pick them up further from the centre (**Attachment 1** shows a locality map).

Council undertook consultation with local owners and occupiers proposing a parking bay for people with disabilities. However, the feedback received was that this would be less effective at encouraging a turnover of users of the facility.

Council therefore undertook a second consultation, proposing to install 15 minute parking restrictions (R5-15 signage) (Mon-Fri 8am - 6.30pm & Sat 8am - 12.30pm) directly outside the Macarthur Disability Services (MDS) Centre on Edward Street. Although it has been reported that drop off and pick up mainly occurs at the start and end of the working day, it also occurs throughout the day.

The MDS and local businesses in the vicinity of the proposal were invited to provide feedback and no responses were received.

FINANCIAL AND ASSET MANAGEMENT IMPLICATIONS

The estimated cost of the recommended work is \$1,500. It is proposed that the cost be funded from the RMS Block Grant (Traffic Facilities Component) for the 2016/17 financial year. Long term maintenance of the sign posting will be funded through the RMS Block Grant.

CONCLUSION

Concerns have been raised about drop off and pick up arrangements at the Macarthur Disability Services (MDS) Centre in Edward Street, Camden, and it is recommended



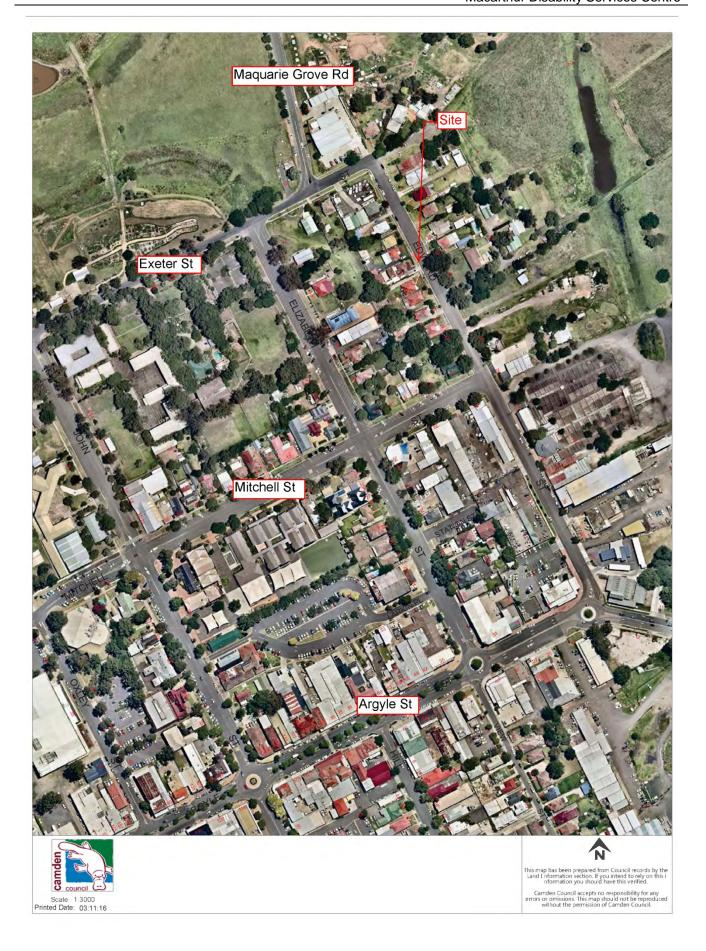
that the Committee supports the implementation of 15 minute timed parking restrictions throughout the day in front of the MDS property, to encourage turnover of usage.


RECOMMENDED

The Local Traffic Committee recommends that Council approves 15 minute parking restrictions (Mon-Fri 8am - 6.30pm & Sat 8am - 12.30pm) (R5-15 signage), in Edward Street, Camden, outside the Macarthur Disability Services Centre.

ATTACHMENTS

- Locality Plan Edward Street, Camden 15 Minute Timed Parking Restrictions at Macarthur Disability Services Centre
- 2. Edward Street, Camden 15 Minute Timed Parking Restricitions at Macarthur Disability Services Centre





This is the report submitted to the Local Traffic Committee held on 15 November 2016 - Page 15



LTC06

SUBJECT: CAMDEN VALLEY WAY, ELDERSLIE - TRAFFIC SIGNALS AT THE

MACARTHUR ROAD INTERSECTION

FROM: Team Leader Infrastructure Planning

TRIM #: 15/354050

PURPOSE OF REPORT

To seek Local Traffic Committee concurrence for the installation of signage, line marking and devices associated with new traffic signals at the intersection of Camden Valley Way and Macarthur Road, Elderslie.

BACKGROUND

Council is undertaking an upgrade of the intersection of Camden Valley Way and Macarthur Road incorporating traffic signals. The purpose of this report is to seek concurrence from the Local Traffic Committee for the installation of signage, line marking and devices associated with these works.

MAIN REPORT

The Camden to Narellan Corridor Upgrade is made up of a number of separate projects between Camden and Narellan, designed to improve road network operation, journey times, safety and travel reliability for residents, employees and visitors in the area.

Recent studies have indicated that the intersection of Camden Valley Way, Macarthur Road and Argyle Street in Elderslie requires traffic lights to manage existing and future traffic. On behalf of Camden Council, J Wyndham Prince has undertaken a detailed design of traffic signals at the intersection, incorporating:

- realignment of the northern end of Macarthur Road;
- two through lanes with one lane merging in each direction left and right turning lanes on Camden Valley Way, with lane linemarking;
- concrete median islands with Keep Left (R2-3) signage;
- a refuge island crossing with kerb extensions further to the south on Macarthur Road, with Keep Left (R2-3) signs and hazard markers (D4-1-2);
- kerbside parking restrictions (R5-400 signage); and
- shared path signage (R8-2) and linemarking.

The traffic signal plan has been submitted by Roads and Maritime Services Traffic Signals Unit and the feedback received has been addressed in the design process. The layout of the signals themselves is subject to final approval by the Traffic Signals Unit.

Signage and linemarking plans (Plan Numbers 9910-RF-002 Issue E and 9910-RF-003 Issue E) have been prepared by J. Wyndham Prince as detailed in **Attachment 1**.



Community notification was undertaken in early 2016.

FINANCIAL AND ASSET MANAGEMENT IMPLICATIONS

The intersection upgrade is being funded through an award from the Western Sydney Infrastructure Plan Local Roads Package accepted by Council on 22 March 2016. Council is also making a funding contribution from the Section 94 Contribution Plan as already identified in the 2015/16 budget.

CONCLUSION

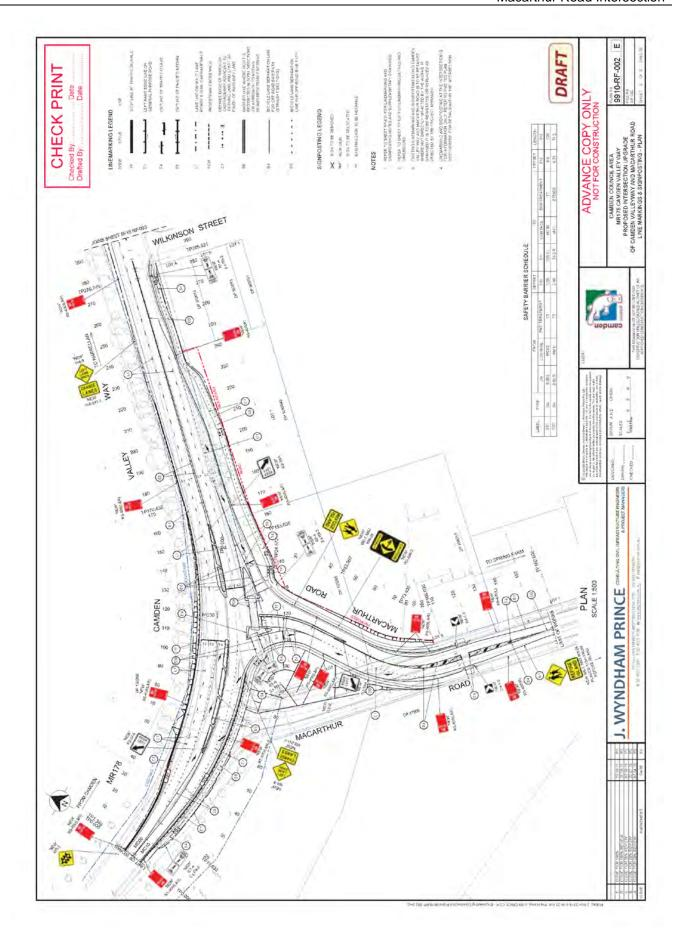
Detailed design has been undertaken for the upgrade of the intersection of Camden Valley Way and Macarthur Road and it is recommended that the Committee supports the associated signage, linemarking and devices.


RECOMMENDED

The Local Traffic Committee recommends that Council, at the intersection of Camden Valley Way, Macarthur Road and Argyle Street, Elderslie, approves the signage, linemarking and devices associated with the upgrade of the intersection and installation of traffic signals as per Plan Numbers 9910-RF-002 Issue E and 9910-RF-003 Issue E.

ATTACHMENTS

 Engineering Drawings - Camden Valley Way, Elderslie - Traffic Signals at the Macarthur Road Intersection







LTC07

SUBJECT: PATHERTON PLACE AND STUCKEY PLACE, NARELLAN VALE -

GIVE WAY AND CENTRELINE TREATMENTS

FROM: Traffic Engineer

TRIM #: 16/72019

PURPOSE OF REPORT

To seek Local Traffic Committee concurrence for the installation of signs and line marking at two intersections along Patherton Place, Narellan Vale.

BACKGROUND

Concerns have been raised regarding driver behaviour at intersections in Patherton Place and Stuckey Place. Measures to address the issues are the subject of this report.

MAIN REPORT

Following community concerns received by Council, an investigation has been undertaken at intersections in Patherton Place and Stuckey Place in Narellan Vale. This confirmed the geometry of existing non-standard T-intersections was a factor resulting in some motorists not giving way at the intersections and entering the intersection at speed.

To address this issue Council is proposing to install (see **Attachment 1**):

- Give Way signs (R1-2) and linemarking (TB/TB1); and
- Double barrier (BB) linemarking on the approaches.

A similar treatment has been successfully installed nearby at the intersection of Stuckey Place and Lady Anne Way.

Consultation has been undertaken with affected owners and occupiers. No responses were received.

FINANCIAL AND ASSET MANAGEMENT IMPLICATIONS

It is proposed that the cost be funded from the RMS Block Grant (Traffic Facilities Component) for the 2016/17 financial year.

CONCLUSION

Concerns have been raised about driver behaviour at various intersections in Narellan and it is recommended that the Committee supports additional traffic control measures to address this issue.




RECOMMENDED

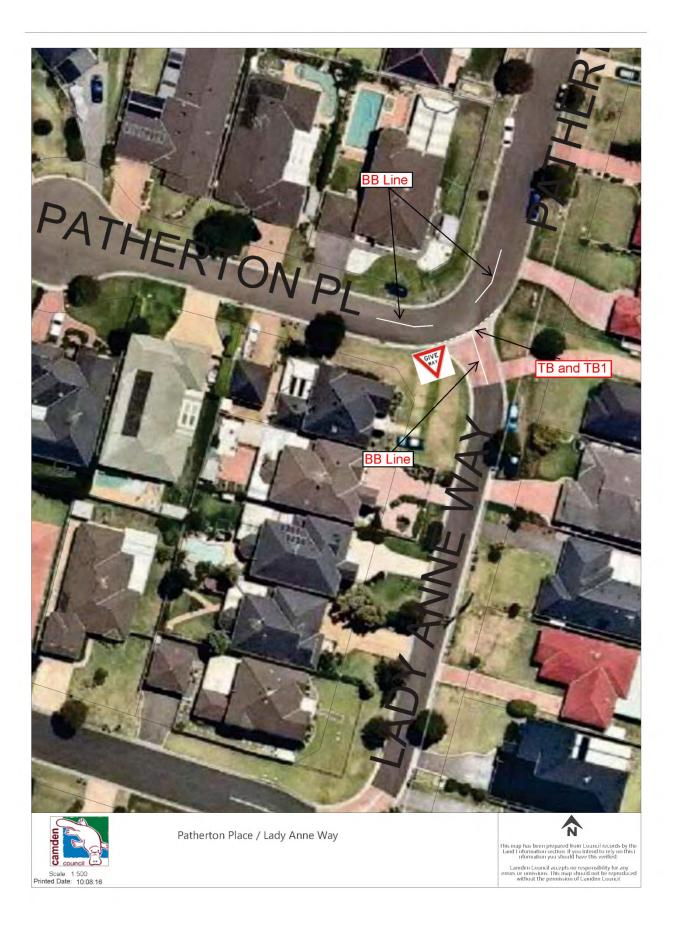
The Local Traffic Committee recommends that Council, in Narellan Vale, approves Give Way signage (R1-2) and line marking (TB and TB1) at double barrier line marking (BB) at the following intersections:

- i. Patherton Place / Lady Anne Place;
- ii. Patherton Place / Melaleuca Road; and
- iii. Stuckey Place / Kent Road.

ATTACHMENTS

- 1. Patherton Place and Stuckey Place, Narellan Vale Give Ways and Centrelines
- 2. Patherton Place and Stuckey Place, Narellan Vale Give Ways and Centrelines
- 3. Patherton Place and Stuckey Place, Narellan Vale Give Ways and Centrelines









LTC08

SUBJECT: CAMDEN ACRES DRIVE, ELDERSLIE - GIVE WAY AND

CENTRELINES AT INTERSECTION WITH LODGES ROAD

FROM: Manager Infrastructure Planning

TRIM #: 16/301352

PURPOSE OF REPORT

To seek Local Traffic Committee concurrence for the installation of signs and line marking at the intersection of Camden Acres Drive with Lodges Road, Elderslie.

BACKGROUND

Council has been advised of concerns regarding road safety at the intersection of Camden Acres Drive with Lodges Road, Elderslie. Traffic control measures are proposed which is the subject of this report.

MAIN REPORT

Following concerns received from the community, an investigation was undertaken by Council of the intersection of Camden Acres Drive with Lodges Road. This confirmed that the existing road layout is a factor resulting in some motorists not giving way on Camden Acres Drive and entering the intersection at speed. The issue is exacerbated by the relatively high volume of through traffic on Lodges Road.

To address this issue, Council is proposing to install the following measures (see **Attachment 1**):

- Give Way signage (R1-2) and line marking (TB/TB1) on Camden Acres Drive;
- A short length of Double barrier line marking (BB) to delineate around the front of the existing island on Camden Acres Drive; and
- Continuity line marking (C1) for 27 metres on Lodges Road to delineate the continuation of the edgelines.

FINANCIAL AND ASSET MANAGEMENT IMPLICATIONS

It is proposed that the cost be funded from the RMS Block Grant (Traffic Facilities Component) for the 2016/17 financial year at an approximate cost of \$2,000.

CONCLUSION

Concerns have been raised about driver behaviour on Camden Acres Drive at the intersection with Lodges Road, and it is recommended that the Committee supports additional traffic control measures to address this issue.



RECOMMENDED

The Local Traffic Committee recommends that Council on Lodges Road, Elderslie, at the intersection with Camden Acres Drive, approves Give Way signage (R1-2) and line marking (TB/TB1), double barrier line marking (BB) and continuity line marking (C1).

ATTACHMENTS

 Camden Acres Drive, Elderslie - Give Way and Centrelines at Intersection with Lodges Road





LTC09

SUBJECT: SETON STREET, ORAN PARK - GIVE WAY TREATMENT

FROM: Team Leader Infrastructure Planning

TRIM #: 16/310402

PURPOSE OF REPORT

To seek Local Traffic Committee concurrence for the installation of Give Way treatments at the intersection of Seton Street and Marcus Loane Way, Oran Park.

BACKGROUND

A four-way intersection in Oran Park requires control to manage priority. This report details signage and linemarking to achieve that.

MAIN REPORT

Greenfields Development Company opened up the western end of Marcus Loane Way with Bond Street in June 2016, following the relocation of the display village. As such the four-way intersection of Marcus Loane Way and Seton Street requires formal traffic control to determine priority.

Give Way signs (R1-2) and linemarking (TB and TB1) and 10 metres of double barrier line are proposed on the Seton Street legs as shown in **Attachment 1**. This is due to the crest along Marcus Loane Way with pronounces crown though the intersection. As such, visibility is more limited on the Seton Street approaches.

The works will have no impact on on-street parking which is already physically restricted at the intersection by kerb extensions.

FINANCIAL AND ASSET MANAGEMENT IMPLICATIONS

The estimated cost of the recommended signage and line marking is \$800. It is proposed that the cost be funded from the RMS Block Grant (Traffic Facilities Component) for the 2016/17 financial year. Long term maintenance of the sign posting will be funded through the RMS Block Grant.

CONCLUSION

To manage priority at a four way intersection of Seton Street and Marcus Loane Way in Oran Park, it is recommended that the Committee supports Give Way controls on the Seton Street legs.




RECOMMENDED

The Local Traffic Committee recommends that Council in Seton Street, Oran Park, on the approaches to Marcus Loane Way, approves:

- (i) Give Way signs (R1-2) and associated line marking (TB and TB1); and
- (ii) Double barrier (BB) line marking for 10 metres.

ATTACHMENTS

1. Seton Street, Oran Park - Give Way Treatment



This is the report submitted to the Local Traffic Committee held on 15 November 2016 - Page 30



LTC10

SUBJECT: ORAN PARK DRIVE AND PETER BROCK DRIVE, ORAN PARK -

ADDITIONAL BUS STOPS

FROM: Manager Infrastructure Planning

TRIM #: 16/316684

PURPOSE OF REPORT

To seek Local Traffic Committee concurrence for the installation of new bus stops in Oran Park.

BACKGROUND

Council has been liaising with Busabout and Greenfields Development Company concerning provision of new bus stops for the 896 bus service between Oran Park and Campbelltown.

MAIN REPORT

The 896 bus route was extended through the Oran Park precinct from early 2016. To facilitate the above bus routes, Council is proposing the Bus Zones (R5-20 signage) 30 metres in length at the following locations as shown in **Attachment 1**:

- Peter Brock Drive, Oran Park North side, adjacent to Buckingham Loop and Goss Loop and south side, adjacent to Richards Loop, Grand Prix Park and Webber Loop;
- Charles McIntosh Parkway, Cobbitty North and south sides, west of The Northern Road; and
- Oran Park Drive, Oran Park West side, south of South Circuit and adjacent to Webber Loop.

Further, it is also proposed to formalise a bus stop on Central Avenue, Oran Park in the vicinity of Anglicare Retirement Village for Interline bus 850 & 858 services.

Bus Zones are also proposed in the Catherine Field precinct at the following locations:

 Oran Park Drive, Oran Park – North side east of intersection with Catherine Park Drive and west of intersection with Camden Valley Way.

FINANCIAL AND ASSET MANAGEMENT IMPLICATIONS

It is proposed that the bus stop signage and concreting would be funded by Greenfields Development Company within the area of the Voluntary Planning Agreement and through contribution plans for Oran Park and Catherine Field precincts, at other locations.



CONCLUSION

Bus stops are required to support new bus services in the Oran Park precinct and it is recommended that the Committee supports this proposal.

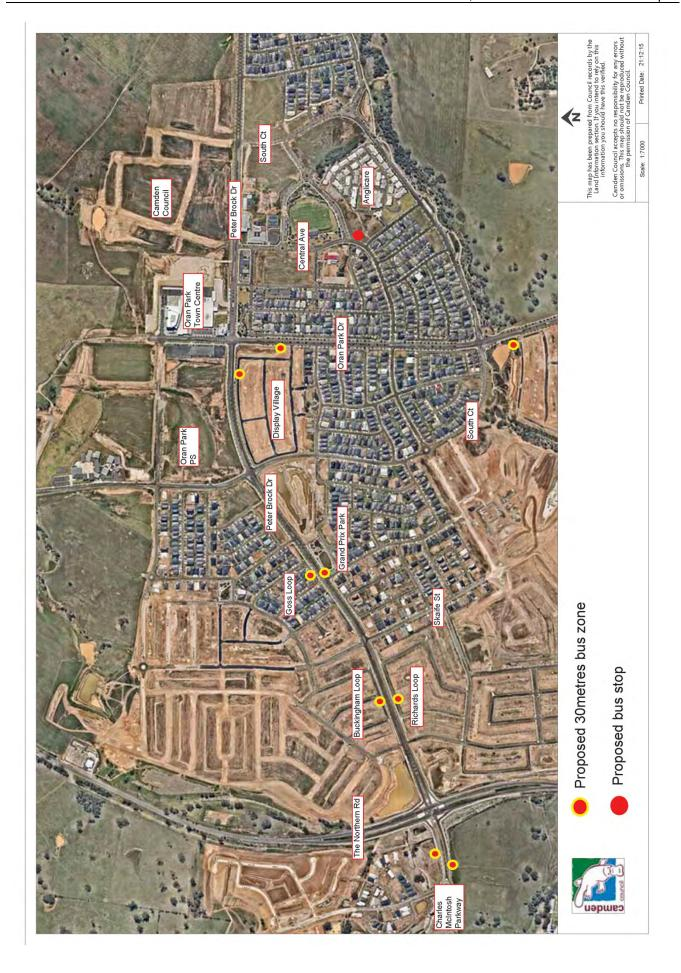
RECOMMENDED

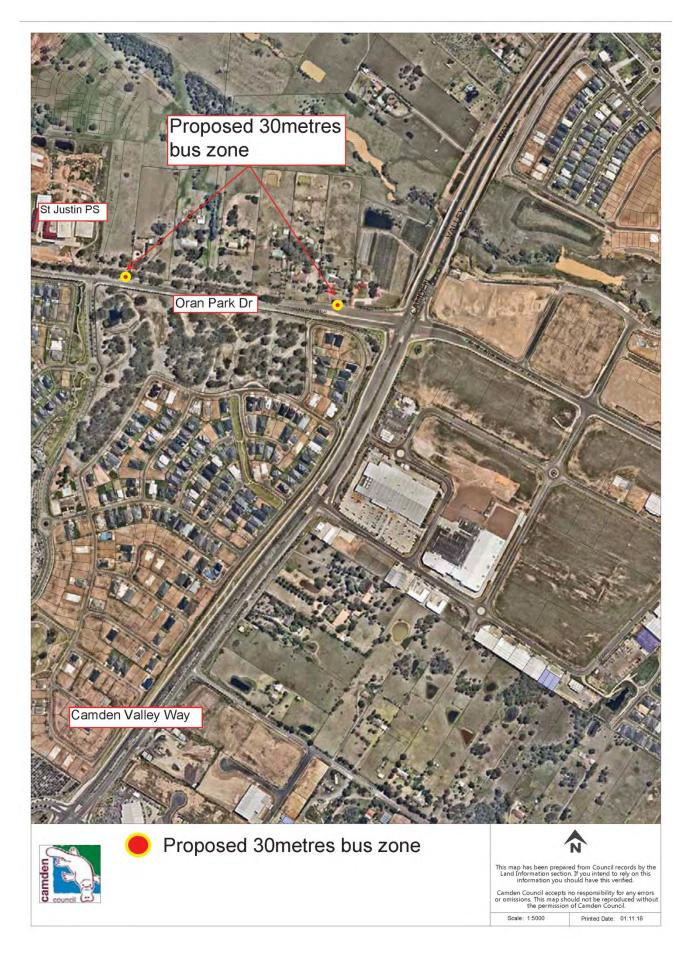
The Local Traffic Committee recommends that Council, in Oran Park and Catherine Fields precincts approves Bus Zones (R5-20 signage) and bus stops at:

- i. Peter Brock Drive, Oran Park North side, adjacent to Buckingham Loop and Goss Loop and south side, adjacent to Richards Loop, Grand Prix Park and Webber Loop;
- ii. Charles McIntosh Parkway, Cobbitty North and south sides, west of The Northern Road;
- iii. Oran Park Drive, Oran Park West side, south of South Circuit and adjacent to Webber Loop;
- iv. Oran Park Drive, Oran Park North side, east of intersection with Catherine Park Drive and west of intersection with Camden Valley Way; and
- v. Central Avenue south side adjacent to the retirement village (bus stop only).

ATTACHMENTS

1. Oran Park Drive and Peter Brock Drive, Oran Park - Additional Bus Stops







LTC11

SUBJECT: BOURNE RIDGE, ORAN PARK - GIVE WAY TREATMENTS

FROM: Manager Infrastructure Planning

TRIM #: 16/317490

PURPOSE OF REPORT

To seek Local Traffic Committee concurrence for the installation of Give Way signs and their associated markings at various locations in Oran Park.

BACKGROUND

Concerns have been raised regarding the priority control at several intersections in Oran Park. The proposed traffic control is the subject of this report.

MAIN REPORT

A number of new roads were constructed in Oran Park as part of Tranche 4, Stage 2 and Tranche 5, Stage 5 of Oran Park Development in 2013. Greenfields Development Company is planning to install a final road pavement seal for these roads to fulfill their Development Consents.

Further to these works, it is proposed that priority control be installed at several intersections as shown in **Attachment 1** to provide clearer priority.

At four-way intersections in Bourne Ridge, Give Way signage (R1-2) and linemarking (TB/TB1) together with 10 metre lengths of double barrier (BB) lines are proposed on the side roads at Geoghegan Circuit/Cray Street and at Goss Loop/Jones Street. At the intersection of Steward Street and Bourne Ridge they are proposed on Bourne Ridge.

These measures are also proposed on Evans Street at the modified t-intersection with Carden Street due to the unclear priority.

The works will have no impact on on-street parking which is already physically restricted at the intersection by kerb extensions.

FINANCIAL AND ASSET MANAGEMENT IMPLICATIONS

It is proposed that the cost of works be funded by Greenfields Development Company.

CONCLUSION

Concerns have been raised about priority controls at a number of intersections in Oran Park and it is recommended that the Committee supports the measures proposed.



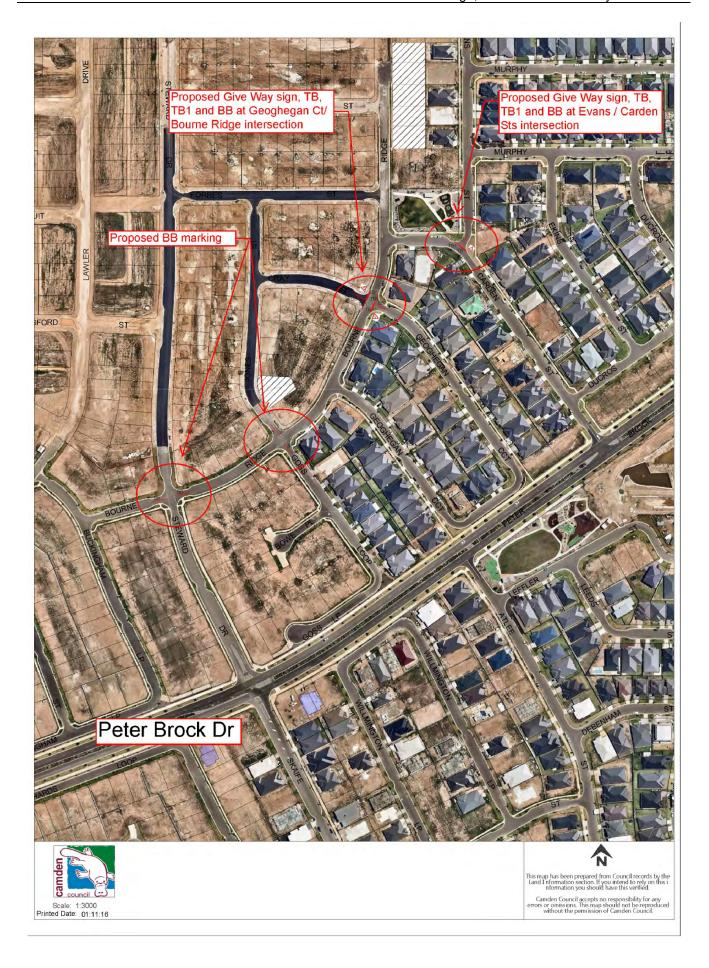
RECOMMENDED

The Local Traffic Committee recommends that Council, in the vicinity of Bourne Ridge, Oran Park approves the installation of:

- i. Give Way signage (R1-2) and linemarking (TB/TB1) with 10 metres of double barrier (BB) lines on Geoghegan Circuit, Cray Street, Goss Loop and Jones Street at the approaches to Bourne Ridge;
- ii. Give Way signage (R1-2) and linemarking (TB/TB1) with 10 metres of double barrier (BB) lines on Bourne Ridge on the approaches to Steward Street; and
- iii. Give Way signage (R1-2) and linemarking (TB/TB1) with 10 metres of double barrier (BB) lines on Evans Street at the intersection with Carden Street.

ATTACHMENTS

1. Bourne Ridge, Oran Park - Give Way Treatments





LTC12

SUBJECT: PERMANENT ITEMS

FROM: Team Leader Infrastructure Planning

TRIM #: 16/310905

(i) Bike Plan

The Cycling Advisory Group met on 10 March 2016. An update of work underway on the Bike Plan was discussed at the meeting. A draft has been prepared for public exhibition.

2017/18 Program

Council made the following submissions:

- Cawdor Road Sheathers Lane to Camden High School Shared Path design pending; and
- Shared Path Signage and Linemarking LGA-wide pending.

(ii) Pedestrian Access Mobility Plan (PAMP)

2016/17 Program

The footpath construction program is underway in 2016/17 with paths completed in Hilder Street and Banksia Road. Consultations are underway in a number of other locations in Elderslie and Camden.

Council is progressing the following pedestrian projects in 2016/17 match funded by the Transport for NSW Active Transport Program and Safer Roads Program:

- Murray Street Pedestrian Crossing design underway; and
- Cawdor Road Pedestrian Refuge (Currans Hill) complete.

2017/18 Program

Council made the following submissions:

- Crookston Avenue Pedestrian Refuge pending;
- Waterworth Drive Pedestrian Refuge Upgrade pending; and
- William Mannix Avenue Pedestrian Refuge Upgrade pending.

(iii) Black Spot Identification/Evaluation/Treatment

2016/17 Program

Council has secured Federal Funding for the following projects. Design is currently underway:



- Deepfields Road, Catherine Field shoulder and intersection upgrades; and
- Burragorang Road/Cawdor Road, Cawdor intersection upgrade.

2017/18 Program

Council made the following submissions:

- Wire Lane/Crookston Avenue intersection works pending;
- Catherine Field Road Shoulder Treatments pending; and
- Welling Drive/Waterworth Drive/Henrietta Street roundabout upgrade pending.

(iv) Upcoming Major Works/Events

Location	Date (s)	Major Works/Event
Bringelly Road	Ongoing	Bringelly Road Upgrade
		(RMS project)
The Northern Road	Ongoing	The Northern Road
		Upgrade (RMS project)
Narellan Road	Ongoing	Narellan Road Upgrade
		(RMS project)
Oran Park Drive	Ongoing	Duplicating (Developer
		project - Hickson)
Argyle Street, Camden	19 November 2016	Light Up Camden Festival
Argyle Street, Camden	26 January 2017	Australia Day Parade

RECOMMENDED

That items (i) to (iv) be noted.



LTC13

SUBJECT: FIRTH AVENUE, ORAN PARK - SIGNAGE, LINEMARKING AND

DEVICES

FROM: Manager Infrastructure Planning

TRIM #: 16/316360

ELECTRONIC MEETING ITEM DATE: 25 July 2016

PURPOSE OF REPORT

To document concurrence previously provided by the Local Traffic Committee through an Electronic Meeting for the extension of Firth Avenue, Oran Park from Tranche 31 Stage 1 Development to Perkins Drive, Oran Park. The location is highlighted on **Attachment 1**. This is related to DA number 2015/1030.

MAIN REPORT

A signage and line marking plan has been received by Council for the extension of Firth Avenue, Oran Park from Tranche 31 Stage 1 Development to Perkins Drive, Oran Park. The location is highlighted on **Attachment 1**. This is related to DA number 2015/1030.

The Engineering Drawing No. 702 Rev. 3 prepared by Calibre Consulting, provides details of the proposed signage, line marking and devices (**Attachment 2**). The plan is considered to be in accordance with Austroads, Australian Standards and RMS supplements for the placement of regulatory signage and line marking subject to No Stopping restrictions in Firth Avenue be extended to meet the existing No Stopping restrictions in Perkins Drive as shown on a marked up plan.

Electronic Meeting	Agreed recommendation of the Local Traffic Committee
Reference	
2016/47	The Local Traffic Committee recommends that Council approves the regulatory signs, line marking and devices on Firth Avenue, Oran Park as shown on the Engineering Drawing No. 702, Rev.3 subject to:
	 i. No Stopping restrictions on Firth Avenue be extended into Perkins Drive to meet the existing No Stopping restrictions in Perkins Drive,
	ii. The installation being completed by the applicant at its cost;
	iii. All signage being size A;
	iv. Street lighting levels for devices being in accordance with Australian Standard AS/NZS 1158, subject to further Council approval of the lighting design; and
	 v. Speed zoning and speed limits signage plan be prepared and referred to Roads and Maritime Services (RMS) for review and approval.



This recommendation was supported unanimously by the four voting members.

This recommendation has been resolved by a Council Officer under Delegated Authority.

RECOMMENDED

That Council receives and notes the report.

- 1. Locality Plan Firth Avenue, Oran Park Signage, Linemarking and Devices
- 2. Engineering Drawing Firth Avenue, Oran Park Signage, Linemarking and Devices



DRAN PARK SOUTH DEVELOPMENT

FOR CONSTRUCTION CERTIFICATE

CREEK CROSSING



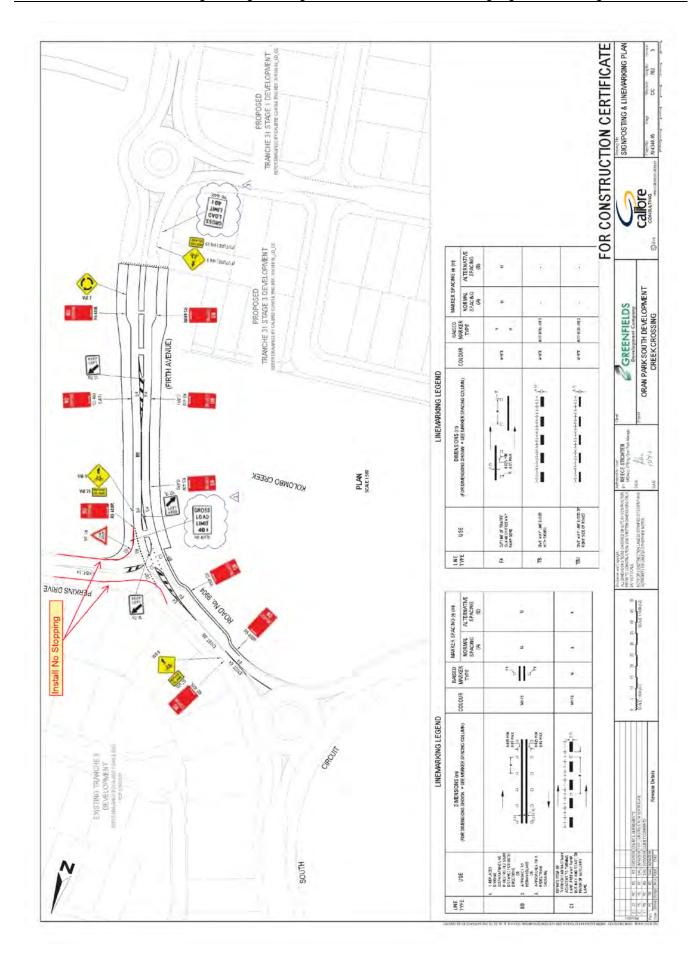














LTC14

SUBJECT: CAMDEN VALLEY WAY, CATHERINE FIELD - SIGNAGE,

LINEMARKING AND DEVICES ASSOCIATED WITH SUBDIVISION OF

NOS. 719, 721, 729 AND 735

FROM: Manager Infrastructure Planning

TRIM #: 16/291242

ELECTRONIC MEETING ITEM DATE: 12 August 2016

PURPOSE OF REPORT

To document concurrence previously provided by the Local Traffic Committee through an Electronic Meeting for the construction of new roads associated with a subdivision at 719, 721, 729 and 735 Camden Valley Way, Catherine Field.

MAIN REPORT

Signage and line marking plans have been received by Council for the construction of new roads associated with a subdivision at 719, 721, 729 and 735 Camden Valley Way, Catherine Field. This is related to DA number 2015/1134. The proposed development is to create 92 residential lots, 11 residue lots and 1 drainage reserve lot.

The location is highlighted on **Attachment 1**, accessed from a new left-in, left out intersection off the western side of Camden Valley Way. This section of Camden Valley Way is a State Road under the control of Roads and Maritime Services.

Engineering Drawing No. 073-15C-CC-451, Rev. C and 073-15C-CC-452 Rev. C prepared by Craig & Rhodes, provide details of the proposed signage, line marking and device (**Attachment 2**). The plans are considered to be in accordance with Austroads, Australian Standards and RMS supplements for the placement of regulatory signage and line marking subject to:

- Give Way signage (R1-2) and linemarking (TB and TB1) and double barrier (BB) lines at the intersection of Road No. 7 & Road No. 1, Road No. 6 and Road No. 1, Road No. 4 and Road No. 1 and Road No. 5 and Road No. 1 being removed;
- No Stopping restrictions (R4-500 signage) be installed on one side of Road No.
 3 for the whole length; and
- Signage, marking and device at the intersection of Camden Valley Way and Road No. 1 be referred to RMS for review and approval.

Electronic Meeting Reference	Agreed recommendation of the Local Traffic Committee
2016/48	The Local Traffic Committee recommends that Council approves the regulatory signs, line marking and devices in the vicinity of Camden Valley Way as shown on the Engineering Drawing No. 073-15C-CC-451, Rev. C and 073-15C-CC-452 Rev. C subject to:



- i. Give Way sign, TB, TB1 and BB line at the intersection of Road No. 7 and Road No. 1, Road No. 6 and Road No. 1, Road No. 4 and Road No. 1 and Road No. 5 and Road No. 1 being removed;
- ii. No Stopping restrictions being installed on one side of Road No. 3 for the whole length;
- iii. The installation being completed by the applicant at its cost;
- iv. Signage, marking and device at the intersection of Camden Valley Way and Road No. 1 being referred to RMS for review and approval;
- v. All signage being sign size A;
- vi. Street lighting levels for devices being in accordance with Australian Standard AS/NZS 1158, subject to further Council approval of the lighting design; and
- vii. Speed zoning and speed limits signage plan be prepared and referred to Roads and Maritime Services (RMS) for review and approval.


This recommendation was supported unanimously by the four voting members.

This recommendation has been resolved by a Council Officer under Delegated Authority.

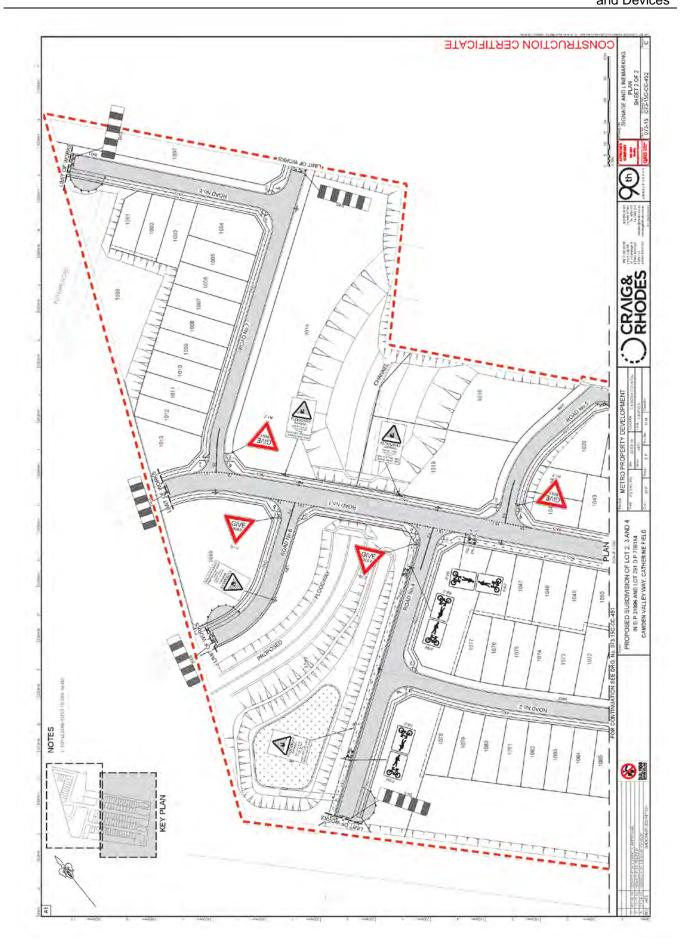
RECOMMENDED

That Council receives and notes the report.

- Locality Plan Camden Valley Way, Catherine Field Signage, Linemarking and Devices
- 2. Engineering Drawings Camden Valley Way, Catherine Field Signage, Linemarking and Devices









LTC15

SUBJECT: LONGVIEW ROAD, GLEDSWOOD HILLS - THE HERMITAGE STAGE

24B SUBDIVISION - SIGNAGE, LINEMARKING AND DEVICES

FROM: Manager Infrastructure Planning

TRIM #: 16/292629

ELECTRONIC MEETING ITEM DATE: 25 August 2016

PURPOSE OF REPORT

To document concurrence previously provided by the Local Traffic Committee through an Electronic Meeting for the construction of new roads associated with the development of The Hermitage. The location is highlighted on **Attachment 1**. This relates to the development of 2 Longview Road, Gledswood Hills (The Hermitage - stage 24B).

MAIN REPORT

Signage and line marking plans have been received by Council for the construction of new roads associated with the development of The Hermitage. The location is highlighted on **Attachment 1**. This relates to the development of 2 Longview Road, Gledswood Hills (The Hermitage - stage 24B).

The Engineering Drawing No. TR24-CI-505-AA007442CC Stage 24B Issue 02 prepared by Arcadis, provides details of the proposed signage and line marking (**Attachment 2**). The plans (subject to incorporating the marked up amendments) are considered to be in accordance with Austroads, Australian Standards and RMS supplements for the placement of regulatory signage and line marking.

Electronic Meeting	Agreed recommendation of the Local Traffic Committee
Reference	
2016/49	The Local Traffic Committee recommends that Council approves the regulatory signs, line marking and devices in Gledswood Hills (in the vicinity of Longview Road) as shown on the Engineering Drawing No. TR24-CI-505- AA007442CC Stage 24B Issue 02 subject to:
	 The Give Way signs (R1-2) and associated line marking (TB and BB) at the intersections with Rochford Road (as marked on the plan) being removed;
	ii. The installation being completed by the applicant at its cost;
	iii. Street lighting levels for devices being in accordance with Australian Standard AS/NZS 1158, subject to further Council approval of the lighting design; and
	iv. Speed zoning and speed limits signage plan being referred to Roads and Maritime Services (RMS) for review and approval.



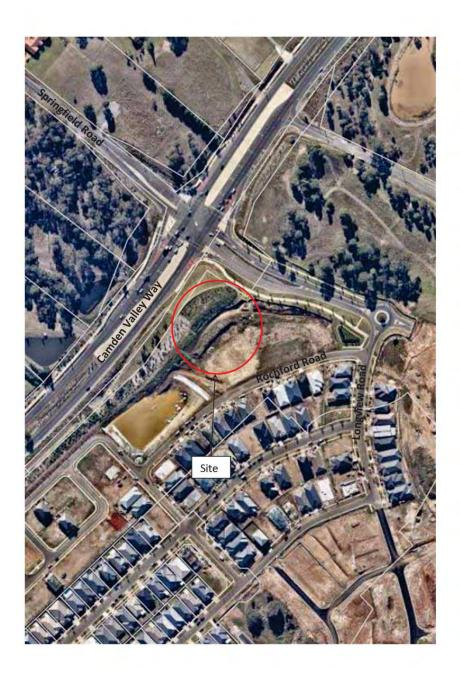
This recommendation was supported unanimously by the four voting members.

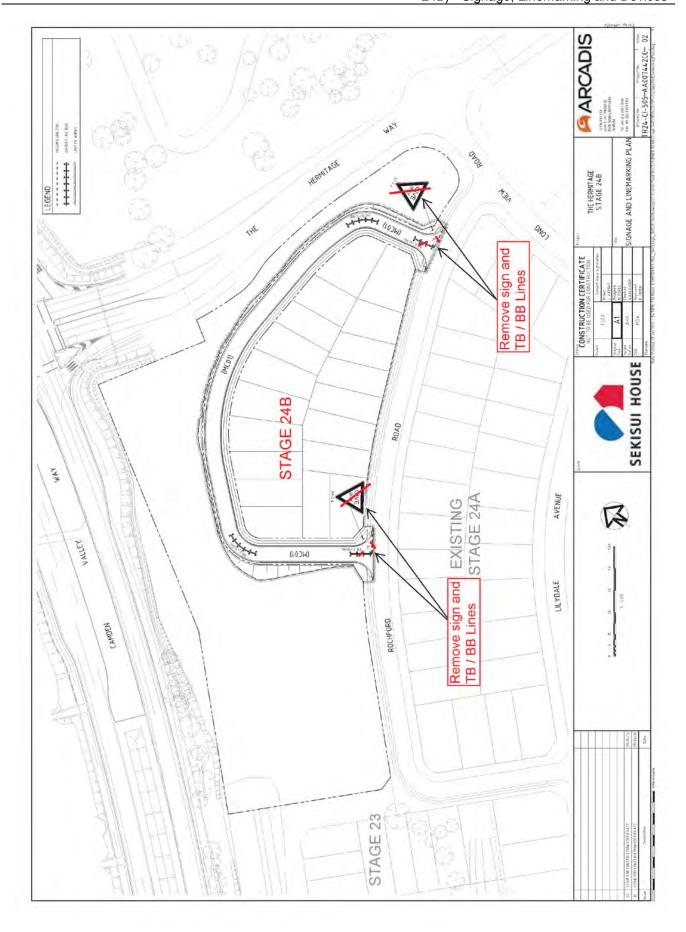
This recommendation has been resolved by a Council Officer under Delegated Authority.

RECOMMENDED

That Council receives and notes the report.

- 1. Locality Plan 2 Longview Road, Gledswood Hills (The Hermitage, Stage 24B) Signage, Linemarking and Devices
- 2. Engineering Drawing 2 Longview Road, Gledswood Hills (The Hermitage, Stage 24B) Signage, Linemarking and Devices







LTC16

SUBJECT: LONGVIEW ROAD, GLEDSWOOD HILLS - THE HERMITAGE STAGE

11 SUBDIVISION SIGNAGE, LINEMARKING AND DEVICES

FROM: Manager Infrastructure Planning

TRIM #: 16/315168

ELECTRONIC MEETING ITEM DATE: 29 August 2016

PURPOSE OF REPORT

To document concurrence previously provided by the Local Traffic Committee through an Electronic Meeting for the construction of new roads associated with the development of The Hermitage, Stage 11A & 11B. The location is highlighted on **Attachment 1**. This relates to the development number DA/2015/311.

MAIN REPORT

Signage and line marking plans have been received by Council for the construction of new roads associated with the development of The Hermitage, Stage 11A & 11B. The location is highlighted on **Attachment 1**. This relates to the development number DA/2015/311.

The Engineering Drawing No. TR11-C1-505-AA007442CC Issue 3 and TR11-C1-506-AA007442CC Issue 4 prepared by Arcadis, provides details of the proposed signage and line marking (**Attachment 2**). The plans are considered to be in accordance with Austroads, Australian Standards and RMS supplements for the placement of regulatory signage and line marking.

Council has requested the Give Way signs (R1-2), TB, TB1 and BB markings at the intersections of Road03/Tarrawara Avenue, Road06/Long View Road and Road02/Long View Avenue be removed.

Electronic Meeting Reference	Agreed recommendation of the Local Traffic Committee
2016/50	The Local Traffic Committee recommends that Council approves the regulatory signs, line marking and devices in Gledswood Hills (in the vicinity of Longview Road) as shown on the Engineering Drawing No. TR11-C1-505-AA007442CC Issue 3 and TR11-C1-506-AA007442CC Issue 4 subject to:
	 i. Give Way sign (R1-2), TB, TB1 and BB marking at the intersections of Road03/Tarrawara Avenue, Road06/Long View Road and Road02/Long View Avenue being removed;
	ii. The installation being completed by the applicant at its cost;
	iii. Street lighting levels for devices being in accordance with Australian Standard AS/NZS 1158, subject to further Council approval of the lighting design; and



iv. Speed zoning and speed limits signage plan being referred to Roads and Maritime Services (RMS) for review and approval.

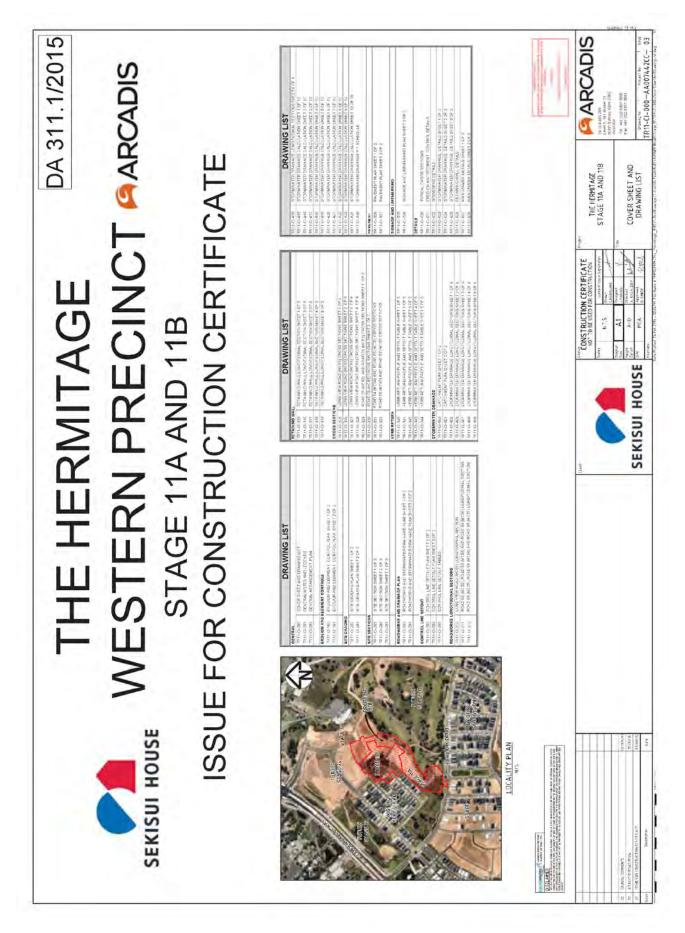
This recommendation was supported unanimously by the four voting members.

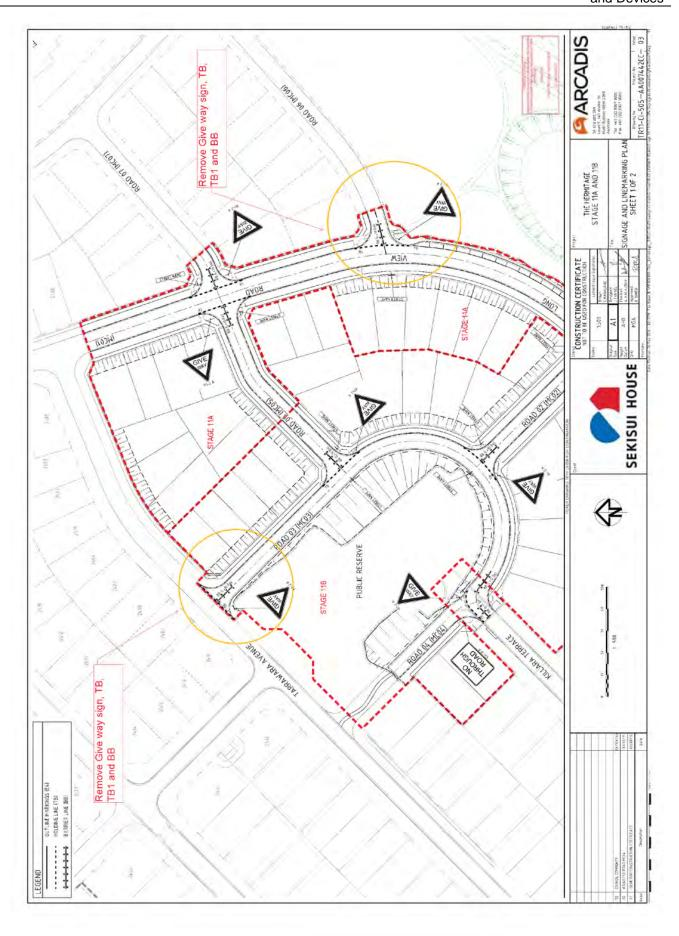
This recommendation has been resolved by a Council Officer under Delegated Authority.

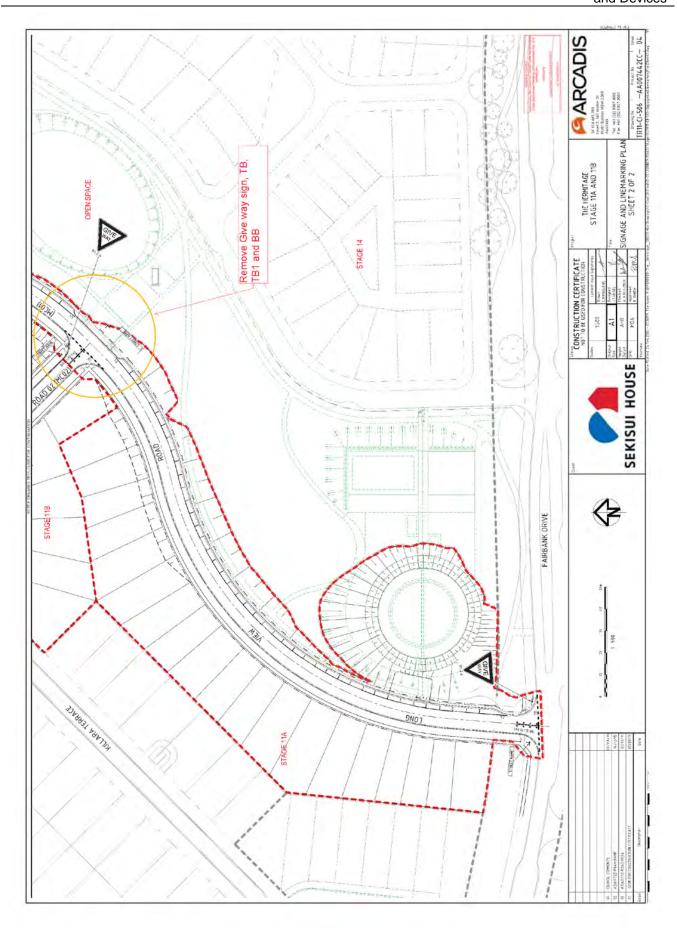
RECOMMENDED

That Council receives and notes the report.

- Locality Plan Longview Road, Gledswood Hills Signage, Linemarking and Devices
- 2. Engineering Drawings Longview Road, Gledswood Hills Signage, Linemarking and Devices









LTC17

SUBJECT: EMERALD HILLS DRIVE, LEPPINGTON - EMERALD HILLS ESTATE

SIGNAGE LINEMARKING AND DEVICES

FROM: Manager Infrastructure Planning

TRIM #: 16/315015

ELECTRONIC MEETING ITEM DATE: 14 September 2016

PURPOSE OF REPORT

To document concurrence previously provided by the Local Traffic Committee through an Electronic Meeting for the construction of new roads associated with the development of Emerald Hills Estate.

MAIN REPORT

Signage and line marking plans have been received by Council for the construction of new roads associated with the development of Emerald Hills Estate. The location is highlighted on **Attachment 1**. This relates to the development of 1150 Camden Valley Way, Leppington (DA/2014/1048).

The Engineering Drawing No. NA50613004-025-CI-1080 Revision 6 prepared by Cardno, provides details of the proposed signage and line marking (**Attachment 2**). The plans are considered to be in accordance with Austroads, Australian Standards and RMS supplements for the placement of regulatory signage and line marking.

Electronic Meeting Reference	Agreed recommendation of the Local Traffic Committee
2016/51	The Local Traffic Committee recommends that Council approves the regulatory signs, line marking and devices in Emerald Hills (in the vicinity of Raby Road) as shown on the Engineering Drawing No. NA50613004-025-CI-1080 Revision 6 subject to:
	i. The installation being completed by the applicant at its cost;
	ii. All signage being size A;
	iii. Street lighting levels for devices being in accordance with Australian Standard AS/NZS 1158, subject to further Council approval of the lighting design; and
	iv. Speed zoning and speed limits signage plan be referred to Roads and Maritime Services (RMS) for review and approval.

This recommendation was supported unanimously by the four voting members.


This recommendation has been resolved by a Council Officer under Delegated Authority.

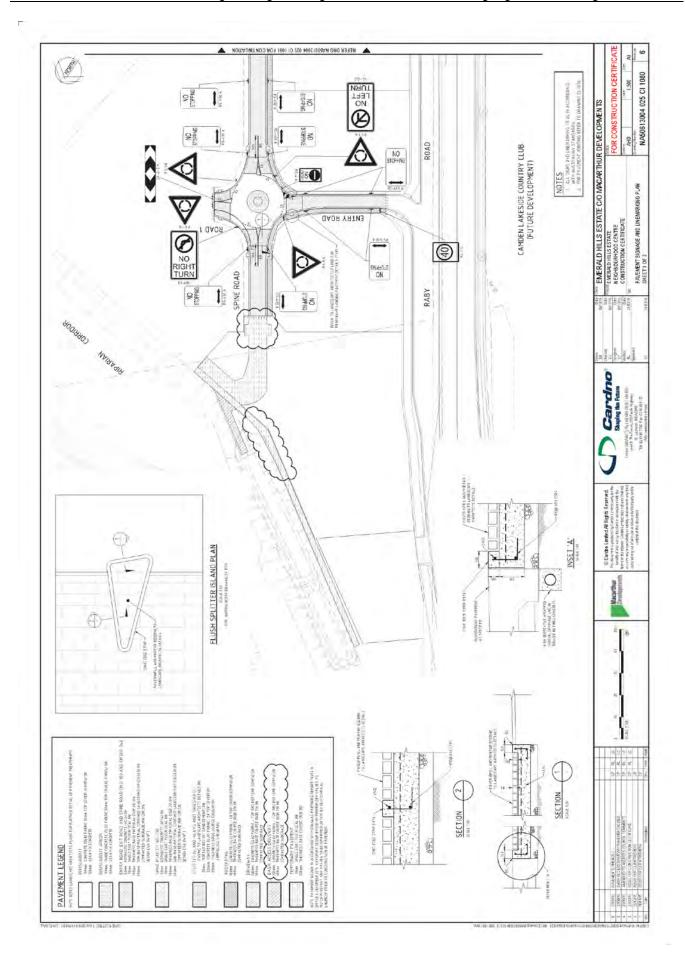


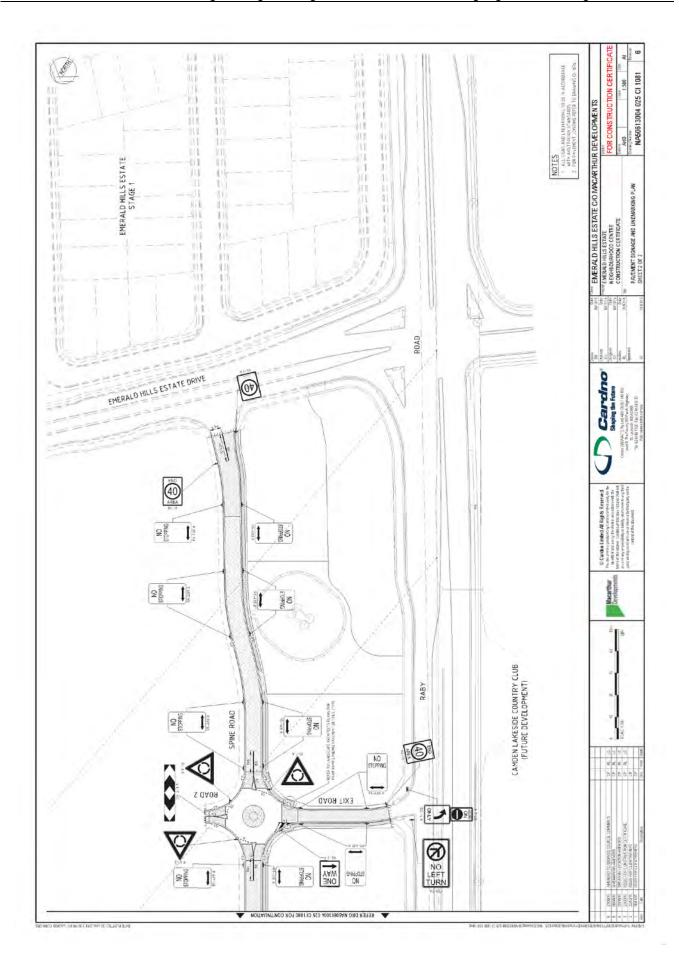
RECOMMENDED

That Council receives and notes the report.

- 1. Locality Plan Emerald Hills Estate Signage, Linemarking and Devices
- 2. Engineering Drawing Emerald Hills Estate Signage, Linemarking and Devices









LTC18

SUBJECT: PETER BROCK DRIVE, ORAN PARK - SIGNAGE, LINEMARKING AND

DEVICES BETWEEN ORAN PARK DRIVE AND SOUTH CIRCUIT

(EAST)

FROM: Manager Infrastructure Planning

TRIM #: 16/314093

ELECTRONIC MEETING ITEM DATE: 15 September 2016

PURPOSE OF REPORT

To document concurrence previously provided by the Local Traffic Committee through an Electronic Meeting for the construction of new roads associated with the development of Oran Park.

MAIN REPORT

Signage, line marking and devices plans have been received by Council for the construction of new roads associated with the development of Oran Park Town Centre. The location is highlighted on **Attachment 1.** The Engineering Drawing No. 701 Rev 1, Drawing No. 702 Rev 1, Drawing No. 703 Rev 1 and Drawing No. 704 Rev 1, prepared by Calibre Consulting provides details of the proposed signage, line marking and devices (**Attachment 1**). The plans are considered to be in accordance with Austroads, Australian Standards and RMS supplements for the placement of regulatory signage and line marking. In addition Council has required Bus Zone signs (R5-20) to be provided as per marked up plans.

It should be noted that the Peter Brock Drive / Central Avenue intersection and Peter Brock Drive / South Circuit intersection are planned to be signalised in the near future. Therefore signage and marking proposed at these intersections, directly associated with the traffic signals, will be approved through the traffic signal approval process.

Electronic	Agreed recommendation of the Local Traffic Committee	
Meeting		
Reference		
2016/52	The Local Traffic Committee recommends that Council approves the regulatory signs, line marking and devices on Peter Brock Drive and Oran Park Drive as shown on the Engineering Drawing No. 701 Rev 1, Drawing No. 702 Rev 1, Drawing No. 703 Rev 1 and Drawing No. 704 Rev 1, subject to:	
	 i. Bus Zone signs (R5-20) being installed on Peter Brock Drive as per marked up plan; 	
	ii. The installation being completed by the applicant at its cost;	
	iii. All signage being size A;	
	iv. Street lighting levels for devices being in accordance with Australian Standard AS/NZS 1158, subject to further Council approval of the lighting design; and	



v. Speed zoning and speed limits signage plan be referred to Roads and Maritime Services (RMS) for review and approval.

This recommendation was supported unanimously by the four voting members.

This recommendation has been resolved by a Council Officer under Delegated Authority.

RECOMMENDED

That Council receives and notes the report.

ATTACHMENTS

 Locality Plan and Engineering Drawings - Peter Brock Drive, Oran Park -Signage, Linemarking and Devices

000

PA

ORAN PARK ESTATE MAJOR WORKS



ORAN PARK ESTATE MAJOR WORKS

FOR GREENFIELDS DEVELOPMENT COMPANY






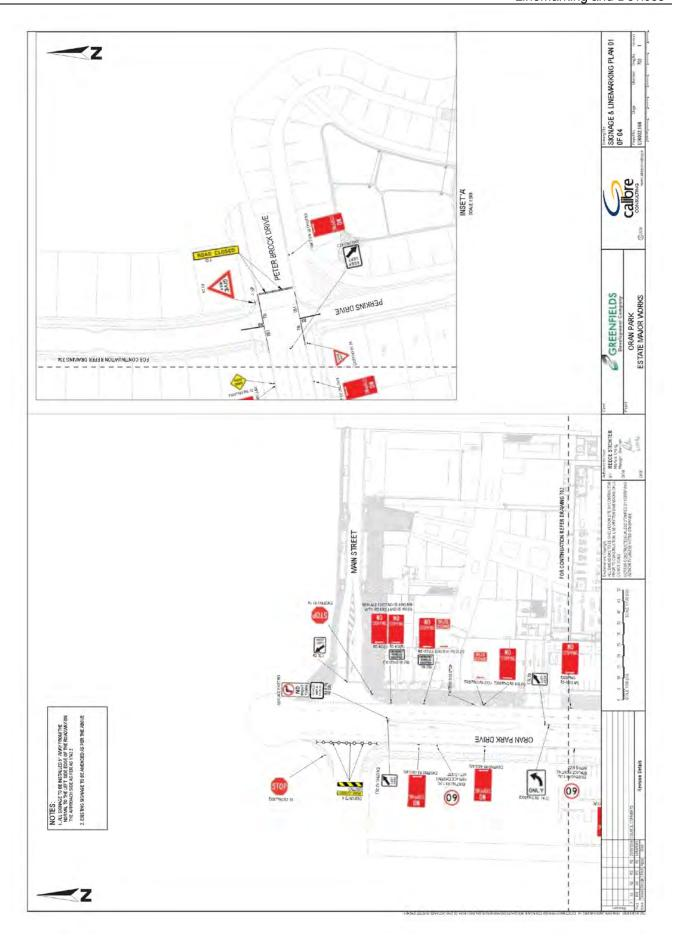


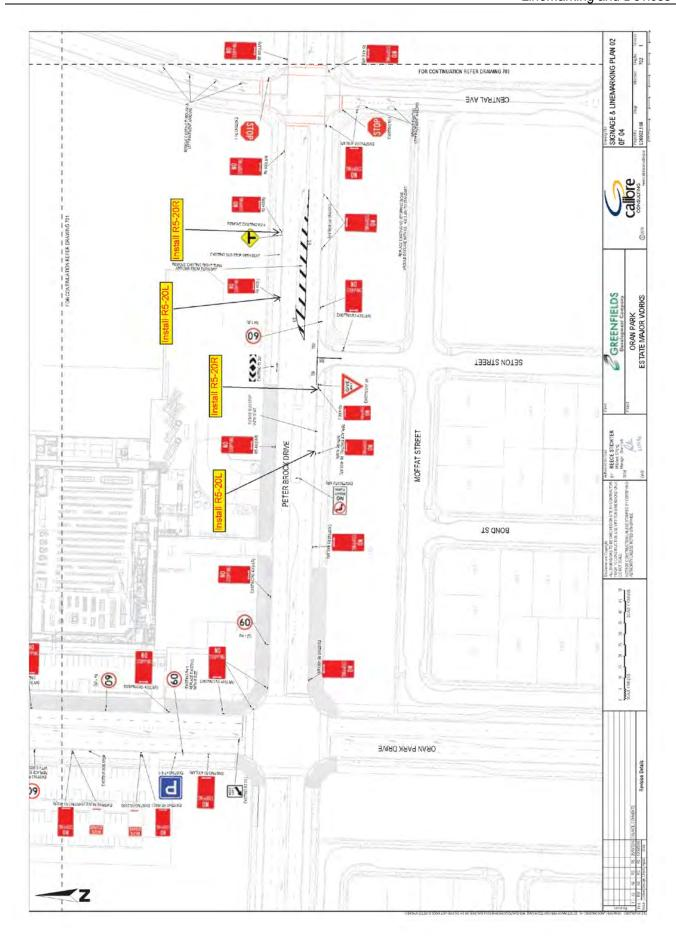


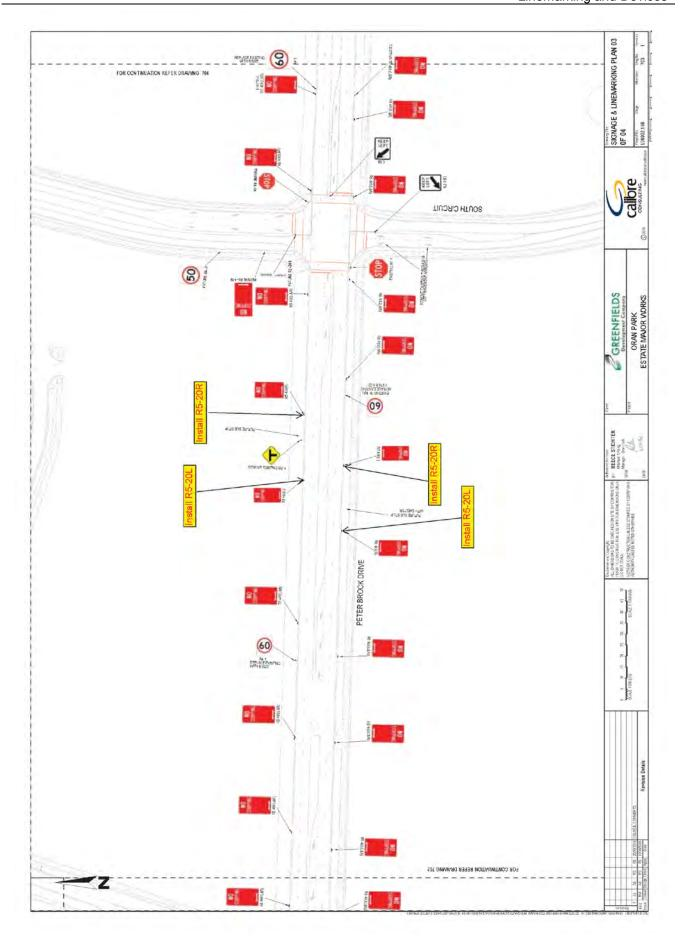
Consider and the control of the cont

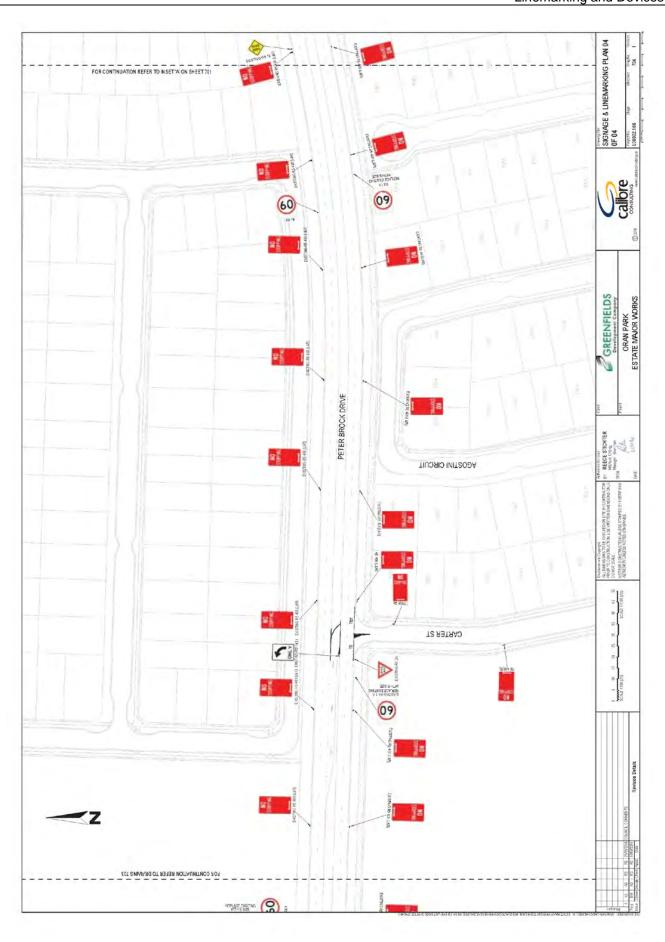














LTC19

SUBJECT: ORAN PARK SOUTH DEVELOPMENT TRANCHE 31 STAGE 2 -

SIGNAGE. LINEMARKING AND DEVICES

FROM: Manager Infrastructure Planning

TRIM #: 16/316542

ELECTRONIC MEETING ITEM DATE: 10 October 2016

PURPOSE OF REPORT

To document concurrence previously provided by the Local Traffic Committee through an Electronic Meeting for the construction of new roads associated with the development of Oran Park South.

MAIN REPORT

Signage and line marking plans have been received by Council for the construction of new roads associated with the development of Oran Park South. This is related to DA number 2015/1197. The location is highlighted on **Attachment 1**.

The Engineering Drawing No. 702 Revision 0 prepared by Calibre Consulting, provides details of the proposed signage and line marking (**Attachment 2**). The plans are considered to be in accordance with Austroads, Australian Standards and RMS supplements for the placement of regulatory signage and line marking.

Electronic Meeting Reference	Agreed recommendation of the Local Traffic Committee
2016/53	The Local Traffic Committee recommends that Council approves the regulatory signs, line marking and devices associated with Oran Park South development east of Oran Park Drive and south of South Circuit as shown on the Engineering Drawing No. 702, Rev. 0 subject to:
	i. The installation being completed by the applicant at its cost;
	ii. All signage being size A; and
	iii. Street lighting levels for devices being in accordance with Australian Standard AS/NZS 1158, subject to further Council approval of the lighting design.

This recommendation was supported unanimously by the four voting members.

This recommendation has been resolved by a Council Officer under Delegated Authority.

RECOMMENDED



- Locality Plan Oran Park South Development Signage, Linemarking and Devices
- 2. Engineering Drawing Oran Park South Development Signage, Linemarking and Devices

DRAN PARK SOUTH DEVELOPMENT RANCHE 31 STAGE 2

FOR CONSTRUCTION CERTIFICATE





LOT 1 D.P.1215390 D.A. 1197/2015

ORAN PARK SOUTH DEVELOPMENT

100











LTC20

SUBJECT: CREST WAY, BEATTIE STREET AND KERILLIAN STREET,

GLEDSWOOD HILLS - SIGNAGE, LINEMARKING AND DEVICES

FROM: Manager Infrastructure Planning

TRIM #: 16/313181

ELECTRONIC MEETING ITEM DATE: 17 October 2016

PURPOSE OF REPORT

To document concurrence previously provided by the Local Traffic Committee through an Electronic Meeting for the construction of new roads associated with the development of Gledswood Hills.

MAIN REPORT

Signage and line marking plans have been received by Council for the construction of new roads associated with the development of Gledswood Hills. This is related to DA number 2015/1431. The location is highlighted on **Attachment 1**.

The Engineering Drawing No. 702 Revision 03 prepared by Calibre Consulting, provides details of the proposed signage and line marking (**Attachment 2**). The plans are considered to be in accordance with Austroads, Australian Standards and RMS supplements for the placement of regulatory signage and line marking.

Electronic Meeting Reference	Agreed recommendation of the Local Traffic Committee
2016/54	The Local Traffic Committee recommends that Council approves the regulatory signs, line marking and devices on Crest Way, Beattie Street and Kerillian Street, Gledswood Hill, as shown on the Engineering Drawing No. 702 Revision 03 subject to: i. The installation being completed by the applicant at its cost; ii. All signage being size A; and iii. Street lighting levels for devices being in accordance with Australian Standard AS/NZS 1158, subject to further Council approval of the lighting design.

This recommendation was supported unanimously by the four voting members.

This recommendation has been resolved by a Council Officer under Delegated Authority.

RECOMMENDED



- 1. Locality Plan Crest Way, Beattie Street and Kerillian Street Gledswood Hills Signage, Linemarking and Devices
- 2. Engineering Drawing Crest Way, Beattie Street and Kerillian Street Gledswood Hills Signage, Linemarking and Devices



Sheet List Table

GLEDSWOOD VILLAGE STAGE 2 RABY ROAD ROAD DRAINAGE & DESIGN

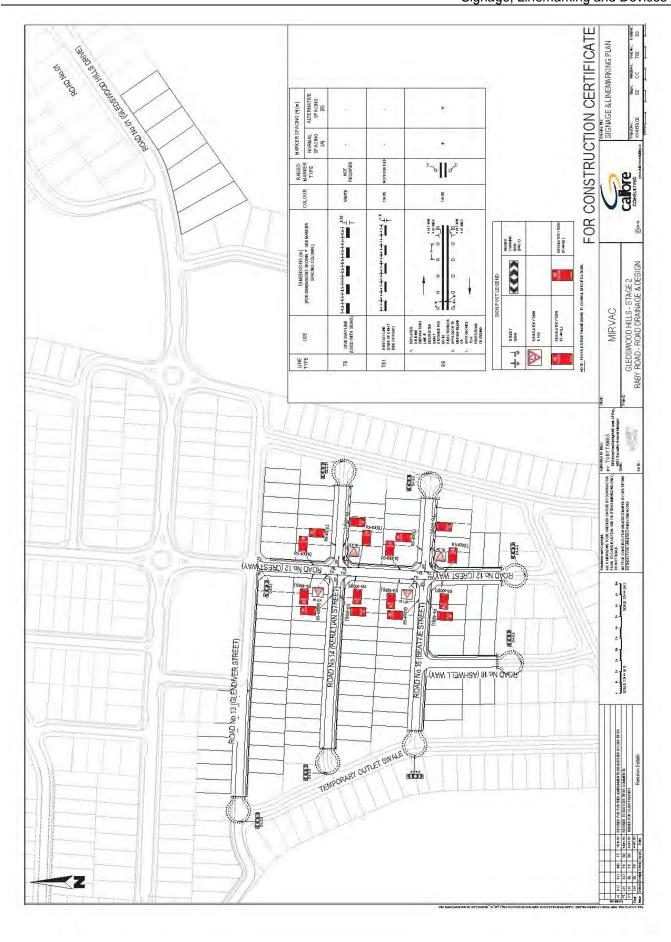
FOR DEVELOPMENT APPLICATION













LTC21

SUBJECT: PIONEER STREET, GREGORY HILLS - NO STOPPING

RESTRICTIONS

FROM: Manager Infrastructure Planning

TRIM #: 16/313284

ELECTRONIC MEETING ITEM DATE: 17 October 2016

PURPOSE OF REPORT

To document concurrence previously provided by the Local Traffic Committee through an Electronic Meeting for the construction of a section of Pioneer Street associated with the development of residential subdivision at 79 & 85 Turner Road, Gregory Hills.

MAIN REPORT

A signage and line marking plan has been received by Council for the construction of a section of Pioneer Street, associated with the development of a residential subdivision at 79 & 85 Turner Road, Gregory Hills. The location is highlighted on **Attachment 1**.

The Engineering Drawing No. 1775C_CC_451 Revision G, prepared by Craig & Rhodes Consulting provides details of the proposed No Stopping restrictions on the western side of Pioneer Street (**Attachment 2**). This proposal is to comply with the requirement of bush fire prone land. The plan is considered to be in accordance with Austroads, Australian Standards and RMS supplements for the placement of regulatory signage.

Electronic Meeting Reference	Agreed recommendation of the Local Traffic Committee
2016/55	The Local Traffic Committee recommends that Council approves the proposed No Stopping signs (R5-400) on Pioneer Street as shown on Engineering Drawing No. 1775C_CC_451 Revision G subject to: i. The installation being completed by the applicant at its cost;
	ii. All signage being size A; and iii. Street lighting levels for devices being in accordance with Australian
	Standard AS/NZS 1158, subject to further Council approval of the lighting design.

This recommendation was supported unanimously by the four voting members.


This recommendation has been resolved by a Council Officer under Delegated Authority.

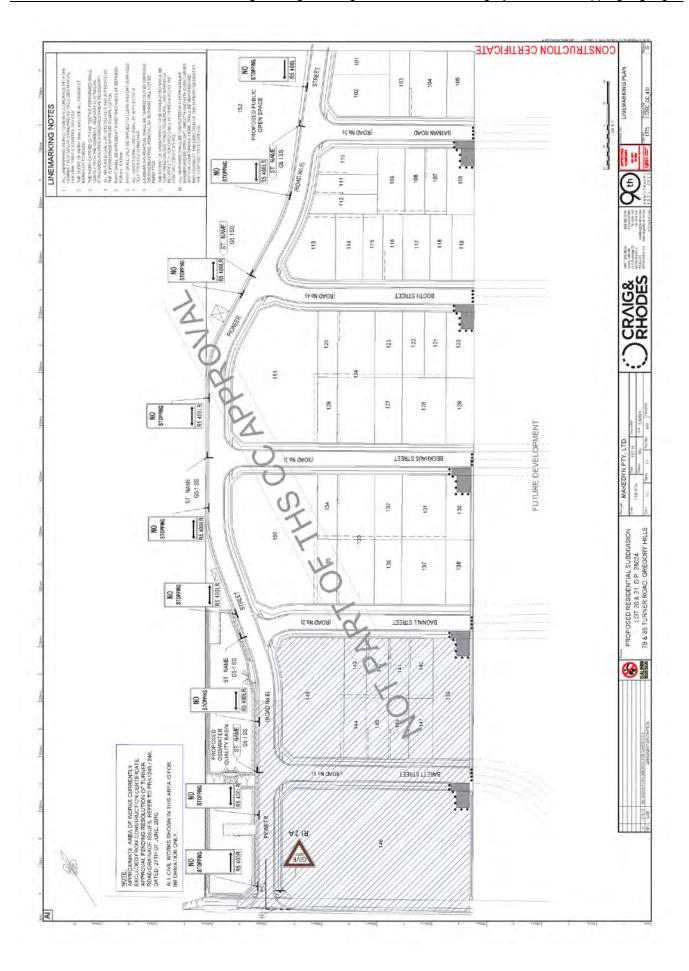


RECOMMENDED

That Council receives and notes the report.

- 1. Locality Plan Pioneer Street, Gregory Hills No Stopping Signage
- 2. Engineering Drawing Pioneer Street, Gregory Hills No Stopping Signage







LTC22

SUBJECT: ROCHFORD ROAD, GLEDSWOOD HILLS - SIGNAGE, LINEMARKING

AND DEVICES

FROM: Manager Infrastructure Planning

TRIM #: 16/313328

ELECTRONIC MEETING ITEM DATE: 17 October 2016

PURPOSE OF REPORT

To document concurrence previously provided by the Local Traffic Committee through an Electronic Meeting for the construction of new road associated with the development of Gledswood Hills Stage 24B. This is related to DA number 2015/1438. The location is highlighted on **Attachment 1**.

MAIN REPORT

A signage and line marking plan has been received by Council for the construction of a new road associated with the development of Gledswood Hills Stage 24B. This is related to DA number 2015/1438. The location is highlighted on **Attachment 1**.

The Engineering Drawing No.TR24-C1-505 Revision 04 prepared by Arcadis Consulting, provides details of the proposed Double Barrier lines on the curves on Road MC01 (**Attachment 2**). The plan is considered to be in accordance with Austroads, Australian Standards and RMS supplements for the placement of regulatory signage and line marking.

Electronic Meeting Reference	Agreed recommendation of the Local Traffic Committee
2016/56	The Local Traffic Committee recommends that Council approves the proposed Double Barrier lines on Road MC01, just north of Rochford Road, Gledwoods Hill as shown on the Engineering Drawing No. TR24-C1-505 Revision 04 subject to:
	 i. The installation being completed by the applicant at its cost; and ii. Street lighting levels for devices being in accordance with Australian Standard AS/NZS 1158, subject to further Council approval of the lighting design.

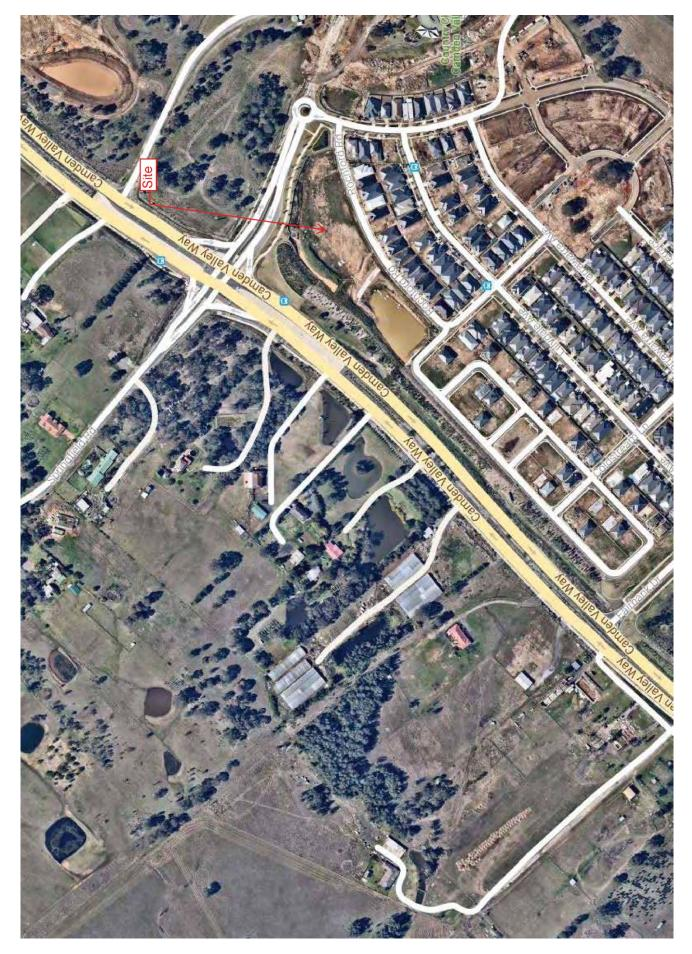
This recommendation was supported unanimously by the four voting members.

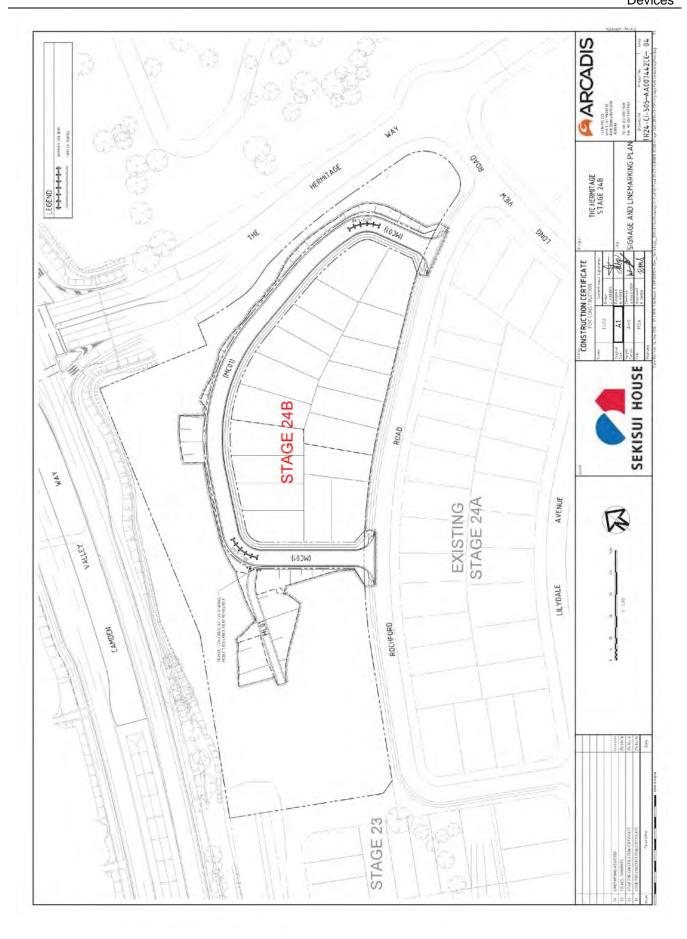
This recommendation has been resolved by a Council Officer under Delegated Authority.

RECOMMENDED



- Locality Plan Rochford Road, Gledswood Hills Signage, Linemarking and Devices
- 2. Engineering Drawing Rochford Road, Gledswood Hills Signage, Linemarking and Devices







LTC23

SUBJECT: AUSTRALIAN RED CROSS BLOOD SERVICE DONORMOBILE

VEHICLE - TEMPORARY SUSPENSION OF PARKING BAYS IN 2017

FROM: Manager Infrastructure Planning

TRIM #: 16/316555

ELECTRONIC MEETING ITEM DATE: 25 October 2016

PURPOSE OF REPORT

To document concurrence previously provided by the Local Traffic Committee through an Electronic Meeting for the Australian Red Cross Blood Service to park their vehicle for visits in 2017.

MAIN REPORT

The Australian Red Cross Blood Service operates a mobile blood donor service using a large walk-in vehicle and trailer. As per previous years, the Blood Service is proposing to use seven 90 degree angle parking spaces on the south-west side of the Oxley/Mitchell Streets Car Park (adjacent to Woolworths) to set up the service (see **Attachment 1**). The dates proposed for the Donormobile visits in 2017 are:

Visit 1: Monday 13 February - Friday 17 February 2017;

Visit 2: Monday 8 May - Friday 12 May 2017;

Visit 3: Monday 31 July - Friday 4 August 2017; and

Visit 4: Monday 30 October - Friday 3 November 2017.

The vehicle has successfully operated in this location in the past. The timing may coincide with the upcoming construction of the decked car park at the Civic Centre, however, it is not considered that the proposal would have a significant impact on parking provision or traffic operation in the areas. It is therefore recommended that concurrence is given to the application, subject to conditions.

Electronic	Agreed recommendation of the Local Traffic Committee
Meeting	
Reference	
2016/57	The Local Traffic Committee recommends that Council:
	 i. gives concurrence for the temporary suspension of seven parking spaces on the south-west side of the Oxley/Mitchell Streets Car Park, Camden, on:
	 Monday 13 February - Friday 17 February 2017; Monday 8 May - Friday 12 May 2017; Monday 31 July - Friday 4 August 2017; and Monday 30 October - Friday 3 November 2017.
	ii. The applicant must provide evidence of current Public Liability Insurance, value to \$20 million;
	iii. The applicant is to notify Council of any variation on the approved



date and conditions of approval and obtain a revised approval on this matter:

- iv. concurrence is subject to traffic aisles within the car parks being kept clear at all times for the duration of the mobile blood donor service being set up and operational within the car parks;
- v. concurrence is subject to the applicant advising adjacent businesses of the dates in 2017 when the car parks will be utilised by the Blood Service, at least seven days prior to the first visit; and
- vi. concurrence is subject to the applicant organising, installing and removing all barriers and signs associated with the temporary suspension of parking spaces on the approved dates.

This recommendation was supported unanimously by the four voting members.

This recommendation has been resolved by a Council Officer under Delegated Authority.

RECOMMENDED

That Council receives and notes the report.

ATTACHMENTS

1. Locality Plan - Australian Red Cross Blood Service Donormobile Vehicle

Oxley / Mitchell Streets Car Park, Camden





LTC24

SUBJECT: WHITE RIBBON DAY COMMUNITY BREAKFAST - TEMPORARY

SUSPENSION OF PARKING BAYS ON OXLEY STREET

FROM: Manager Infrastructure Planning

TRIM #: 16/316582

ELECTRONIC MEETING ITEM DATE: 25 October 2016

PURPOSE OF REPORT

To document concurrence previously provided by the Local Traffic Committee through an Electronic Meeting for the suspension of on-street parking spaces on Oxley Street to facilitate the Camden White Ribbon Breakfast.

MAIN REPORT

A request has been received for the suspension of on-street parking spaces on Oxley Street to facilitate the Camden White Ribbon Breakfast on 30 November 2016.

The White Ribbon Breakfast will be held in the Camden Civic Centre to raise awareness of domestic violence and its impact on our community. Council is proposing to suspend 30 metres of 1P parking on the eastern side of Oxley Street to park two (2) Council waste trucks displaying campaign messaging from 6am to 8am (see **Attachment 1**).

It is not considered that the proposal would have a significant impact on parking provision or traffic operation in the area. It is therefore recommended that concurrence is given to the application, subject to conditions.

Electronic Meeting Reference	Agreed recommendation of the Local Traffic Committee
2016/58	That the Local Traffic Committee recommends that Council in Oxley Street, Camden, outside Camden Civic Centre:
	 approves temporary suspension of 30 metres of parking spaces on the eastern side on Wednesday 30 November 2016 from 6am to 8am; and
	 ii. is responsible for organising, installing and removing all barriers and signs associated with the temporary suspension of parking spaces on the approved date.

This recommendation was supported unanimously by the four voting members.

This recommendation has been resolved by a Council Officer under Delegated Authority.




RECOMMENDED

That Council receives and notes the report.

ATTACHMENTS

1. Locality Plan - White Ribbon Day Community Breakfast - Temporary Suspension of Parking Bays on Oxley Street





LTC25

SUBJECT: TURNER ROAD, CURRANS HILL - NO STOPPING RESTRICTIONS

ASSOCIATED WITH THE DEVELOPMENT OF LOT 105 TURNER

ROAD

FROM: Manager Infrastructure Planning

TRIM #: 16/322167

ELECTRONIC MEETING ITEM DATE: 6 November 2015

PURPOSE OF REPORT

To document concurrence previously provided by the Local Traffic Committee through an Electronic Meeting for the placement of No Stopping restrictions associated with the development of LOT 105 Turner Road, Currans Hill.

MAIN REPORT

A signage plan has been received by Council for the installation of No Stopping Restrictions along the site frontage for the proposed Childcare Centre development at LOT 105 Turner Road, Currans Hill (**Attachment 1** shows a locality map and **Attachment 2** shows proposed signage).

The proposed restriction is to ensure the kerbside is clear at all times for vehicles exiting the site and at the intersection as intended by the consent condition.

The plan is considered to be in accordance with Austroads, Australian Standards and RMS supplements for the placement of regulatory signage and line marking. It is recommended that the Committee supports the proposed measure.

Electronic	Agreed recommendation of the Local Traffic Committee
Meeting	
Reference	
2016/59	The Local Traffic Committee recommends that Council approves, on
	Turner Road and Ascot Drive, Currans Hill, installation of No
	Stopping signage (R5-400) along the site frontage of Lot 105 Turner
	Road as detailed in the Signage Plan prepared by Jalenco Homes
	Pty LTD dated 11/2015 subject to the installation being completed by
	the applicant at their cost.

This recommendation was supported unanimously by the four voting members.

This recommendation has been resolved by a Council Officer under Delegated Authority.

RECOMMENDED



- 1. Locality Plan Turner Road, Currans Hill No Stopping Restrictions Associated with the Development of Lot 105 Turner Road
- 2. Proposed Signage Turner Road, Currans Hill No Stopping Restrictions Associated with the Development of Lot 105 Turner Road



