

Camden Council Business Paper

Ordinary Council Meeting 24 November 2015

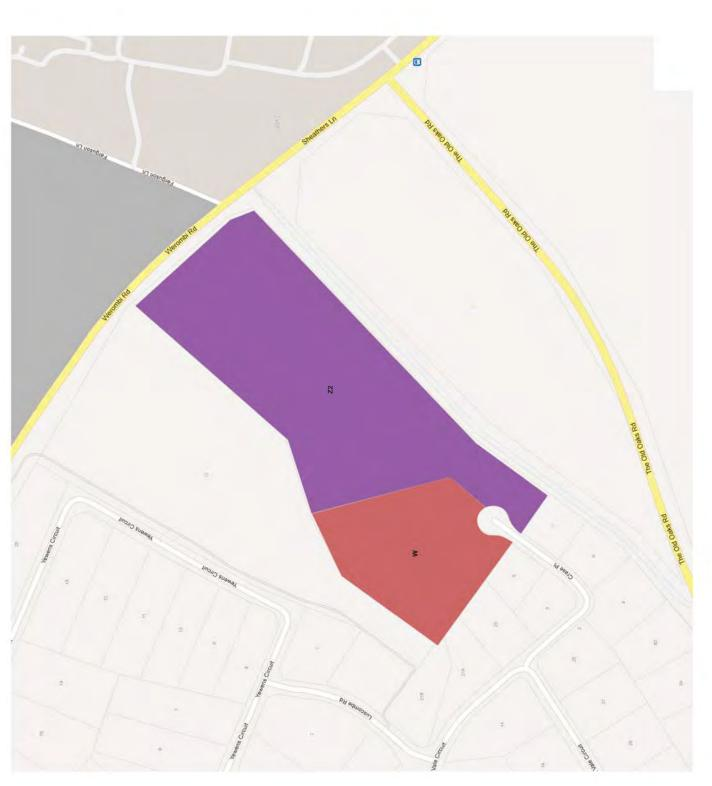
ORD08 Proposed Amendments to Camden LEP 2010 (No 32) and Camden DCP 2011 - Lot 24 DP 1086823 Crase Place Grasmere

PLANNING PROPOSAL APPENDICES



APPENDIX A

Proposed Zoning and Minimum Lot Size provisions



for information issue description 99.01.14
issue date
project
YEMYERE
GRASMERE
COWRRIDGE
HOLDINGS PTY LTD sesue scale scale AS SHOWN AS

project no. 12134

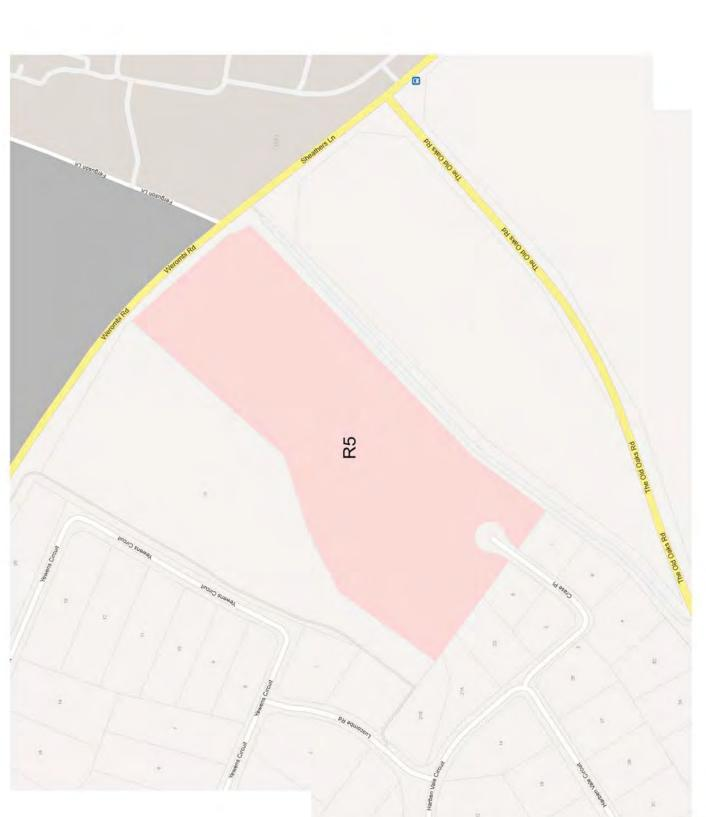























APPENDIX B

Correspondence from Sydney Water





21 May 2013

Clive Hughes 50 Wyuna Avenue Freshwater NSW 2096 Reference: 2011/03754F

10 Crase Place, Grasmere

Dear Clive,

I am writing to advise you that Sydney Water is satisfied with your revised subdivision proposal at Crase Place, Grasmere, submitted for discussion in March 2013.

Sydney Water previously required a standard 400 metre buffer to distance development from our treatment plants. As you are aware, Sydney Water has now adopted a position where we may support development outside of the actual odour impact area, known as 20U contour boundary zone. Sydney Water considers the nature of development, likelihood of odour detection and proximity to the plant when reviewing these proposals.

Although within 400 metres of the West Camden Water Recycling Plant, your planned residential subdivision proposes housing outside of the 20U contour boundary zone.

Sydney Water is satisfied with your plans of March 2013, proposing three low density residential dwellings no closer than 300 metres from the West Camden Water Recycling Plant. Sydney Water considers this proposal an improved outcome for the site and locates housing at a sufficient distance from the treatment plant.

I wish to advise that while the proposed development is outside of the 2OU zone, there may still be instances of detection of odour emissions at this site due to the proximity of the plant.

If you require any further information, please contact David Demer of the Urban Growth Branch on 02 8849 5241 or e-mail david.demer@sydneywater.com.au

Yours sincerely

Adrian Miller

Manager, Growth Strategy

APPENDIX C

Interaction with Sydney Water


APPENDIX C

Summary Tin	Summary Timeline of Events					
Date	Correspondence type	From	0		Outcome	Actioned
1 Aug 2011	E-mail	Clive Hughes	Camden	Seeking relaxation of Council's odour limit - noting that it was imposed by Council and not Sydney Water which would allow a more logical location of the building envelope rather than its current location which is limited in opportunity.	Chris Lalor of Council waiting for Sydney Water representative to return	
8 Aug 2011	E-mail		Sydney Water Richard Schuil	Making enquiries regarding the blanket exclusion zone of 400m around STP with the emphasis on actual wind pattems.		
11 Aug 2011	Phone and confirming e-mail		Sydney Water Rodney MacKenzie	Confirming earlier conversation that the site is due west of the STP and that the prevailing winds are south to north and therefor the site is not in the prevalent direction of winds arising from the STPmay result in a reduction of the odour zone	Confirmed receipt of e-mail	
21 Nov 2011	E-mail		Sydney Water Cassandra Loughlin	• Uggrades to the STP occurred in 2009/10 and further uggrades are scheduled for 2012. • REF for the 2012 uggrade shows that the plume does not touch the subject site. • From 1999 to 2010 5 odour complaints were received and these were during periods when major upgrade works were proposed (FP 53 of REF West Camden Water Recycling Plant Biosolids Treatment Upgrade and Amplification). • If a house were built within the (currently) identified building envelope, then this will impact on the view corridor to the nature reserve for all three property owners. • Any dwelling should be closer to the ridgeline on the south eastern border next to the now the defunct Old Oaks Road.	24 Nov 2011 (CL) Sydney Water - the current approach is to use a combination of odour mitigation techniques and compatible landuses. SW will meet with Council to discuss SW approach to development proposals so that a consistent response is developed. When meeting is held with Council then the proposal will be discussed.	Meeting held with CL on 12 th December 2011
23 Jan 2012	E-mail	Cassandra Loughlin Sydney Water	Clive Hughes	Confirms the reviewed approach of managing impact of odour emissions ie mitigation works associated with compatible landuses. This approach is consistent with OEH guidelines and DPI. OEH – Assessment and management of odour from stationary sources in NSW: technical framework: http://www.environment.nsw.gov.au/air/odour.htm. DPI draft NSW Best Practice Odour Guidelines. Subject to further assessment, the building zone could be relocated to the suggested site however there is unlikely to be any support, at this stage, for rezoning or subdivision of the property.		
4 June 2012	E-mail	Clive Hughes	Sydney Water Cassandra Loughlin	0	Cassandra has left the section that works on developments near treatment plants and Rod has left Sydney Water. The matter has been forwarded to David Demer (on leave). The matter has been referred to Engineering and Environmental Services Group to provide advice/comments	
555	E-mail	Sydney Water David Demer	Clive Hughes	The required buffer from the STP is based on the 2 Odour Unit (20U) contour and Sydney Water will only support compatible land uses such as industrial or farming. The position of the proposed building appears to be outside the 20U contour boundary. If an application is lodged with Camden Council for development, then Sydney Water would make comment then.		
20 Aug 2012	E-mail	Sydney Water David Demer	Clive Hughes	Selected advice from an internal board paper.		

Confirms that a strategy is being implemented to manage odour emissions from wastewater treatment plants through: 1. Odour mitigation works. Sydney Water is proactively managing odour emissions at our treatment plants by: I implementing an Odour Management Strategy to address nuisance odours. Planning and implementing odour mitigation works to meet staging of future residential development. Sydney Water has a program of odour mitigation works to address the current impact of odour at our treatment plants. However, any odour mitigation works to accommodate urban growth will be funded by the benefiting developers. 2. Compatible land uses. To complement the odour mitigation works, Sydney Water will work with planning authorities to negotiate compatible land uses on land around treatment plants. This approach: In complement the odour mitigation works, Sydney Water will work with planning authorities to negotiate compatible land uses on land around treatment plants. This approach: In complement to obe used to its highest potential. Sydney Water's approach to managing odour emissions from wastewater treatment plants is consistent with the draft NSW Best Practice Odour Guidelines and the Technical Framework. Assessment and Management of Odour from Stationary Sources. The Framework is attached and the link to the Guideline is at: http://www.planning.nsw.gov.au/LinkClick.aspx?fileticket=aTHL_ZuG640%3D&tabid=299&language=e	Acknowledges there is a revised odour contour however future upgrades the plant in the future, and the land use being proposed, may lead to future conflicts and therefore Sydney Water does not support subdivision of the site.	Outcome of the meeting with Sydney Water representatives (David Demer. Louisa Vorreiter and Adrian Miller) is that Siteplus will prepare alternate plans which show the housing in an alternative location. It was noted that odour flows downhill and tends to 'pool'. When alternative ideas are prepared, another meeting will be sought with Sydney Water to show an alternate option.	Advice provided by Sydney Water that it is satisfied that development can occur within the 400m contour and outside the 2OU contour on the subject property on the basis that the dwellings are located no closer than 300m to the treatment plant. A copy of the plans and the advice is located in Appendix B of this document.
	Clive Hughes		Clive Hughes
	Sydney Water		Sydney Water
	Letter	Meeting	Letter
	21 st December 2013	2013	21 st May 2013

APPENDIX D

Indicative Subdivision Layout



LEGEND

300M WRP BUFFER ZONE











CAMDEN Copyright of shipline. Fig.	Vew 31 over scaled discreton. Plant 23.	W 2573 Lake procedence over p	6 5034 Is commercement of wo	ement determination pro
U	12	Cambin NS	F 61.2 abs	Beveu
NO OFFICE	g NSW2SOC	DESCRIPTION OF	242274130 placomas	design

	dwn
§ §§§ §§§	des
Pan Adjustment as per Council's request, Lot Signature and Adjustment Readjustment foundary layout Readjustment foundarisment foundarisment foundarisment foundarisment foundarisment foundarisment foundarisment foundarisment foundarism of bushfinsten of thought and tack keep info Adjusted plan to Sydnay Watter Plan Developed for Sydnay Watter	issue description
08.01.14 26.11.13 30.10.13 10.10.13 12.02.13 17.09.13	issue date
О ЕШО ОВА	issue

N NNN NNN de

REVISIONS

project YEWENS ESTATE GRASMERE	client COWBRIDGE HOLDINGS PTY LTD
scale AS SHOWN AT A1	date 14.09.12
(•

OT SIZE	project no. 12134
dwg title MINIMUM LOT SIZE PLAN	dwg no. PM05/06
project YEWENS ESTATE GRASMERE	client COWBRIDGE HOLDINGS PTY LTD

project no. 12134

APPENDIX E Bushfire Assessment

BUSHFIRE HAZARD ASSESSMENT FOR PROPOSED REZONING OF 10 CRASE PLACE, GRASMERE

LOT 24 DP: 1086823

LGA: CAMDEN

OWNER: CLIVE HUGHES

PROJECT MANAGER: SITE PLUS PTY LTD

29 October 2013

Our ref: 995bf





HARRIS ENVIRONMENTAL CONSULTING:

FPA Business Certification number: BPD-BD-26927

ABN 6156 3609 153

ASSESSOR & QUALIFICATIONS

Katherine Harris BPAD – D Certified Practitioner: BPAD-D BPD-PD-26927 Grad Dip Bush Fire Protection, UWS

Grad Dip Bush Fire Protection, UWS Grad Dip Enviro Mang (Herts, Uk), Grad Dip Nat Res (UNE)

Bsc App Sc, Agriculture (HAC)

Kate Hairs



TABLE OF CONTENTS

1. INTR	ODUCTION	. 5
2. ASSI	ESSMENT CRITERIALOCATION AND PROPOSAL	.5
	_ocation	
	Proposal	
	DESCRIPTION	
	Mapped Bushfire Prone Land	
4.2	Гerrain 1	0
	HFIRE HAZARD ASSESSMENT1	
	Methodology1	
	Slope Assessment	
	Access	
	nappropriate Development in Hazardous Areas	
	Water Supply and Utility Services	
5.7 E	Building Construction1	16
7. REF	ERENCES1	8
	<u>FIGURES</u>	
Figure 1	Location of property	.6
Figure 2	Broadscale view of property location	.7
Figure 3	Street map of subject site	.7
Figure 4	Proposal	.8
Figure 5	Bushfire Prone Land	.9
Figure 6	Vegetation Formations within 100m of land identified as suitable for housites1	
Figure 7	APZ Requirements of indicative dwelling footprints1	5
	<u>APPENDICES</u>	
Appendix	I Methodology and process used to determine APZ1	9
Appendix	II Definition of Asset Protection Zones	2



SUMMARY

This Bushfire Hazard Assessment was prepared for the proposed rezoning of Lot 24 in DP 1086823, which is located on bushfire prone land.

This assessment outlines how compliance with Planning for Bushfire Protection (2006) can be achieved to assist in further subdivision design. It identifies the land which meets BAL 12.5 construction and APZ requirements, the key constraints and the general bushfire protection measures required.

Site specific bushfire protection measures are not provided at this stage although this assessment can be used to inform subsequent stages in the development assessment process.



1. INTRODUCTION

This Bushfire Assessment Report has been prepared by Harris Environmental Consulting for the proposed rezoning of Lot 24 DP 1086823, at 10 Crase Pl, Grasmere. This assessment is based on a site assessment carried out on the 23 September 2013.

This assessment has been prepared with all reasonable skill, care and diligence. The writers of this report recognizes the fact that no property and lives can be guaranteed to survive a bushfire attack and this proposal examines ways the risk can be reduced through consideration of the following legislation:

- 1. Rural Fires Act 1997;
- 2. Environmental Planning and Assessment Act 1997;
- 3. Building Code of Australia;
- 4. NSW Rural Fires Services, Planning for Bushfire Protection, 2006;
- Australian Standard AS3959-2009 Construction of buildings in bushfire-prone areas.

Harris Environmental Consulting accepts no responsibility to third parties who use this report or part thereof. This assessment was undertaken using the terms of contract between Site Plus Pty Ltd and Harris Environmental Consulting. The authors allow the intellectual property within the assessment to be used, with the date of assessment acknowledged, and copyright will not be breached.

2. ASSESSMENT CRITERIA

This assessment addresses the bushfire protection requirements of Section 117 Direction 4.4 of *Environmental Planning and Assessment Act 1979*. It applies the Planning Principles for Rezoning to Residential Land in Bushfire Prone Areas from *Planning for Bushfire Protection* 2006 (PBP).

The Planning Principles for Rezoning to Residential Land in Bushfire Prone Areas are applied to the proposed development. These planning principles are listed on page 4 of the *Planning for Bushfire Protection Guidelines*, (NSW Rural Fire Service, 2006). This includes:

- a) Access; does the site have provision for a perimeter road with two way access which delineates the extent of the intended development?
- b) Asset Protection Zones; does the development have provision at the urban bushland interface for the establishment of adequate asset protection zones for future housing?
- c) **Minimum lot depths**; what will be the minimum residential lot depth to accommodate asset protection zones for lots on perimeter roads?
- d) **Perimeter exposed to hazard**; does the development minimise the area of developed land interfacing the hazard?
- e) **Inappropriate development in hazardous areas**; are there any site specific controls needed to address development or placement of combustible materials?



f) Inappropriate placement of combustible materials in asset protection zones; are there any site specific controls needed to prevent the inappropriate placement of combustible materials in asset protection zones?

3. SITE LOCATION AND PROPOSAL

3.1 Location

The general location is shown on Figure 1 and a broad scale aerial photograph is shown in Figure 2. Figure 3 provides a street map.

The subject site (Lot 24 DP 1086823) is located approximately 2 kilometres west of Camden and is accessed off Harben Vale Circuit. The whole south eastern boundary adjoins The Old Oaks Road. The north eastern boundary adjoins Werombi Road. The Camden Sewerage Treatment Plant is located on the other side of Werombi Road directly north east of the site. The northern boundary adjoins a series of water storage dams.

Figure 1 Location of property





Figure 2 Broadscale view of property location



Figure 3 Street map of subject site




3.2 Proposal

Lot 24, DP 1086823 is currently zoned RU1 Rural Landscape under the current Camden Local Environment Plan, and is proposed to be rezoned to R5 - Large Lot Residential. Indicative house lot layouts are identified in Figure 4 below to show how the proposal can comply with bushfire protection requirements. Final details of landscaping and boundaries will be determined when a DA is lodged.

Figure 4 Proposal





4. SITE DESCRIPTION

4.1 Mapped Bushfire Prone Land

The Camden Council map of Bushfire Prone Land (Figure 5) shows a small fraction of the property is mapped as Bushfire Prone Land. The mapped area is in the north east corner. However the site is located on grassland and the adjacent nature strip would be considered Bushfire Prone regardless of whether or not it has been mapped.

Figure 5 Bushfire Prone Land





4.2 Terrain

The subject lot faces the north west. The landform is undulating and slopes gently down towards the drainage line and three large water supply dams on the north westerly boundary. The house sites will be located on land close to the cul-de-sac on the south western side of the subject lot. See Figure 4.

4.3 Vegetation

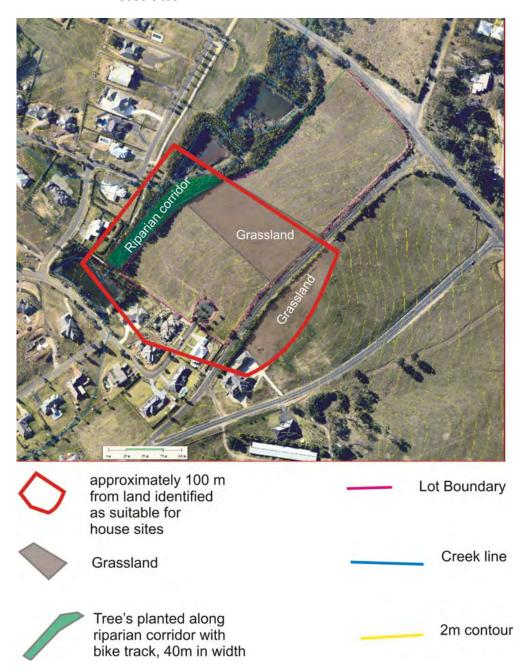
Figure 6 shows the bushfire prone land within 100m of the area identified suitable for dwellings. The dominant vegetation formation is characterised as grassland. The only trees near to the site are located within the nature strip where the creek and water supply dams are, as shown in Photo 1. There is also a bike track within this riparian corridor. For bushfire assessment purposes, the trees in the riparian corridor are considered "Rainforest", as the total width measures approximately 40m and the PBP 2006 page 52, allows "Riparian areas are those areas of vegetation which are no greater than 20m in width and are found on either bank of a river, creek or stream identified on a bush fire prone land map and treated the same as rainforest". These trees are still juvenile as shown in Photo 2.

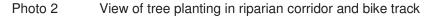
Photo 1 View of grassland and riparian corridor on north western elevation





Figure 6 Vegetation Formations within 100m of land identified as suitable for house sites







5. BUSHFIRE HAZARD ASSESSMENT

5.1 Methodology

A number of related factors determine the nature of the bushfire hazard. These are slope, vegetation type, distance from hazard, access and the regions fire rating index. The Fire Rating Index is determined by the NSW RFS for fire areas and council areas across NSW and assumed for a 1 in 50 year event (Table A2.3, RFS 2006). Camden LGA has an **FDI rating of 100** for a 1 in 50 year event.

Each of these factors has been considered in this assessment.

The assessment of the slopes and vegetation was carried out in accordance with the RFS Guidelines Planning for Bushfire Protection (2006), Appendix II and AS 3959:2009, Section 2.



5.2 Slope Assessment

The effective "slope" is the slope under the vegetation posing the bushfire threat. As fires travel slower down a hill, AS3959:2009 classifies all upslope as "flat".

For this assessment, the slopes that would most significantly influence fire behavior were determined over a distance of 100m from the proposed development. This assessment was undertaken using a digital contour map with 2 metre contour intervals and assessed in the field, using a hand held clinometer.

Table 1 summarises the identified effective slope in accordance with the PBP (2006) to a distance of 100m.

Table 1 Slope and direction

NORTH	SOUTH	EAST	WEST
Downslope	Upslope/Level	Upslope	Downslope
5-10 degrees			5-10 degrees

The subject lot is located on an undulating side slope with a north westerly orientation. This assessment found that the slope influencing bushfire behavior on the north west falls into the PBP (2006) category of "downslope 5-10 degrees". Photo 3 shows the downslope looking directly west from proposed indicative dwelling footprints. The east and south elevations falls into the PBP (2006) category of level/upslope. Photo 4 shows the upslope looking east from indicative dwelling footprints.

Photo 3 View looking west





Photo 4 View looking east



5.3 Defendable space/Asset Protection Zone

The Asset Protection Zone (APZ) provides a defendable space between the asset and the hazard. This ensures minimal separation for safe fire-fighting, reduced radiant heat, reduced embers and smoke.

The primary purpose of the APZ assessment is to determine a compliant (APZ required by Acceptable Solutions within Table A2.4 AS 3959-2009) location for building envelopes.

The building construction standard is based on the determination of the Bushfire Attack Level (BAL) in accordance with AS 3959:2009 'Construction of Buildings in Bushfire Prone Areas'. The BAL is based on known vegetation type (AS3959 – vegetation), effective slope and managed separation distance between the development and the bushfire hazard.

It is assumed that the highest bushfire attack level construction standard will be BAL 12.5. The following describes the BAL setbacks for each elevation:

North West: the BAL 12.5 setback is located 36m from the downslope 5-10 degree "rainforest";

North East: the BAL 12.5 Setback is located along the 300m buffer line and assumes the grassland on the other side of this land could be "managed" as part of a APZ;

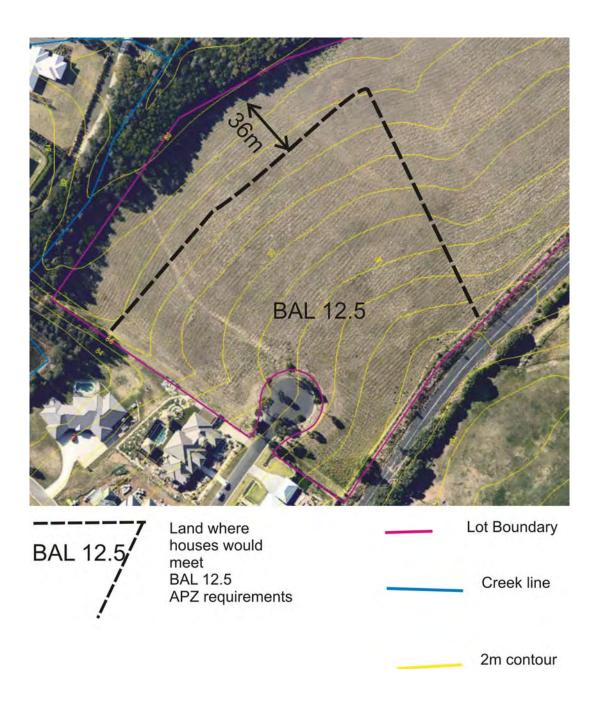
South West: Managed lands so no setback required;

South East: The Old Oaks Road provides an adequate buffer to the "Grassland" so no setback required.



Figure 7 shows BAL 12.5 APZ setbacks of land for the land identified as suitable for housing "

Figure 7 APZ Requirements of indicative dwelling footprints



5.4 Access

The proposed lots are all within 40m from an existing sealed 2-way public road.

5.5 Inappropriate Development in Hazardous Areas

Site specific controls will be required to address the development or placement of combustible materials within the building setbacks that is part of the APZ for lots. This will be based on the Bushfire Protection Measures in Appendix 5 of PBP (RFS, 2006) which includes:

- Avoid planting trees species with rough fibrous bark, or which retain/shed bark in long strips or retain dead material in their canopy.
- Avoid planting deciduous species that may increase fuel at surface/ground level by the fall of leaves.
- Avoid climbing species to walls and pergolas.
- Locate combustible materials such as woodchips/mulch, flammable fuel stores (LPG gas bottles) away from the building.
- Locate combustible structures such as garden sheds, pergolas and materials such as timber furniture away from the building.
- Ensure any vegetation planted around the house is a suitable distance away so these plants do not come into physical contact with the house as they mature.
- The property should be developed to incorporate suitable impervious area surrounding the house, including courtyards, paths and driveways.

5.6 Water Supply and Utility Services

Adequate supply of water is essential for firefighting purposes. In addition, gas and electricity should be located so as not to contribute to the risk of fire or impede the firefighting effort. Water, electricity and gas are to comply with section 4.1.3 of PBP (2006).

5.7 Building Construction

The Australian Standard AS3959:2009 Construction of building in bushfire prone areas provides the relevant construction requirements for buildings in bushfire prone land. The proposed lot layout provides building envelopes for construction standard of BAL12.5.



6. SUMMARY

Based upon an assessment of the plans and information received for the proposal, it is recommended that:

- The APZ setbacks identified in this assessment will be required as a condition of development. The consent authority is required to ensure that a mechanism is established to ensure the setback is enforced.
- Water, electricity and gas are to comply with Section 4.1.3 of PBP (2006).
- Landscaping is to be undertaken in accordance with Appendix 5 of PBP (2006) and managed and maintained in perpetuity.
- Standard of access is to comply with standards for PBP (2006) 4.1.3.



7. REFERENCES

Keith, D. (2004) "Ocean Shores to Desert Dunes" Department of Environment and Conservation, Sydney

NSW Rural Fire Service (2006) Planning for Bushfire Protection. A Guide for Councils, Planners, Fire Authorities, Developers and Home Owners.

NSW Rural Fire Service Standards for asset protection zones. Can be accessed from www.rfs.nsw.gov.au

Standards Australia (2009) AS3959, Construction of buildings in bushfire-prone areas.



Appendix I Methodology and process used to determine APZ

The PBP (2006) provides a methodology to determine the Asset Protection Zone required for residential dwellings. In addition, the Australian standard AS3959-2009 determines the appropriate setback for construction level BAL 29.

The following process was taken to assess the APZ required for this zoning proposal.

Determine vegetation formations

The PBP (2006) requires the assessment to:

- (a) Determine vegetation formations:
 - I. Identify vegetation within 140 metres in all directions;
 - II. Consult Table A2.1 to determine the predominant vegetation type; and
 - III. Select the predominant vegetation formation as described in Table A2.1.

The vegetation formations classified in Table A2.1 of Planning for Bushfire Protection 2006 that could be included in Bushfire Prone Land area:

- Forest (wet and dry schlerophyll)
- Woodland
- Plantations (pine only)
- Forested wetlands
- > Tall heaths
- Freshwater heaths
- Short heaths
- Alpine complex
- Semi-arid woodlands; and
- Rainforest.

However, Bushfire Prone Land does not include:

- a) Vegetation less than 1 ha, or a shape that provides a potential fire run to building
 of less than 50m is considered remnant vegetation, which is considered a
 low hazard. The same APZ and construction standards applied to rainforest are
 applied to remnant vegetation;
 - b) The following are not considered in the assessment:
 - non-vegetated areas including roads, footpaths, cycleways, waterways buildings, rocky outcrops etc; and
 - reduced vegetation including maintained lawns, golf course fairways, playgrounds or sports fields, vineyards, orchards, cultivated ornamental gardens and commercial nurseries.

For this site, the Eucalypt vegetation is found as open forest that is consistent with what is deemed to be **Forest.**

Determine effective slope

The effective slope represents the slope most likely to influence fire behavior. The effective slope between the proposed development site and forest, measured over 100m, is divided into two categories:



- 5-10 degrees
- 10-15 degrees.

The steeper slopes are closer to the development within the southern part of the development. This is because the development is closer to the Megarritys Creek.

Where a large part of the 100m transect included slopes in the 10-15 degree range, it was assumed this was the dominant slope to influence fire behaviour. The land assessed in the 5-10 degree category includes a smaller proportion of slope in the 10-15 degree category, so it was much less likely that this slope would influence fire behaviour.

Determine appropriate fire weather

The Fire Rating Index is determined by the NSW RFS for fire areas and council areas across NSW and assumed for a 1 in 50 year event (Table A2.3, RFS 2006). Wollondilly LGA has an **FDI rating of 100** for a 1 in 50 year event.

Determine appropriate setback

The required Asset Protection Zone setback is calculated using the following Table 2.4.2 from the AS 3959 2009.



Minimum specifications for Asset Protection Zones



Appendix II Definition of Asset Protection Zones

The following summary from RFS (2001) and RFS (2006) is intended to help the owner to understand how the Inner and Outer Protection Zones are to be maintained.

Inner Protection Zone (IPA)

The inner component of an asset protection zone, consisting of an area maintained to minimal fuel loads and comprising a combination of perimeter road, fire trail, rear yard or reserve, so that fire path is not created between the hazard and the building. An IPA should provide a tree canopy of less than 15% and should be located greater than 2 metres from any part of the roofline of a dwelling. Garden beds of flammable shrubs are not to be located under trees and should be no closer than 10 metres from an exposed window or door. Trees should have lower limbs removed up to a height of 2 metres above the ground.

).

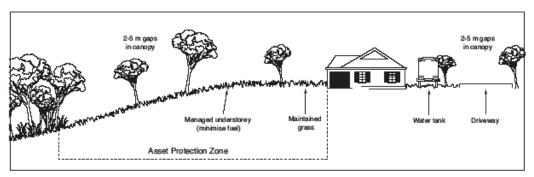


Figure A 2.1 Asset Protection Zone (setback) design



APPENDIX F

Sewer Augmentation Assessment



Infrastructure & Environment

Level 12, 141 Walker Street North Sydney NSW 2060 Australia

Telephone: +61 2 8456-7200 Facsimile: +61 2 8923-6877 www.worleyparsons.com ABN 61 001 279 812

24 January 2014

Ref: 301015-03400

File:

Site Plus Pty Ltd 2a Thomas Street Wollongong NSW 2500

Attention Anne Trezise

Dear Anne

10 CRASE PLACE, GRASMERE (LOT 24 DP 1086823) SEWERAGE SERVICING INVESTIGATION

This letter outlines a preliminary sewerage servicing investigation prepared by WorleyParsons for the proposed residential development at 10 Crase Place, Grasmere (the property), also described as Lot 24 of DP 1086823.

The purpose of this letter is to provide advice to Site Plus Pty Ltd advising whether an appropriate sewerage servicing option is available for the indicative level of development. We understand that this advice will accompany a rezoning application for the property.

1. APPROACH

This sewerage servicing investigation has been developed and presented in the following phases:

- Review of background data and documentation;
- Confirmation of the proposed development layout and type;
- Review of existing sewerage infrastructure in the vicinity of the property, including an estimate of current sewer loading and total available capacity;
- Presentation of an indicative servicing option involving connection to a Sydney Water gravity sewer sewerage system that discharges to West Camden Water Recycling Plant (WRP).

2. SITE LOCATION

The subject property is located at the end of Crase Place, Grasmere in the Camden Local Government Area (LGA). The property is bound by Werombi Road to the north, The Old Oaks Road to the east, existing residential development to the south and an unnamed watercourse to the west. The West Camden WRP is located to the north-east of the site (refer to **Figure 1**).



Extent of the property at 10 Crase Place, Grasmere

(Image from http://maps.six.nsw.gov.au/ (15/10/13))

3. PROPOSED DEVELOPMENT

Site Plus is currently preparing a rezoning application for the property to accommodate up to four low density residential dwellings outside the 300 metre odour control buffer for West Camden WRP. The indicative layout of these dwellings is shown below in Figure 2.



Figure 2: Indicative proposed development layout





The indicative development layout presented in **Figure 2** has been derived from an iterative process. Following the upgrade of West Camden WRP, a layout had initially been prepared for Sydney Water that showed the 'odour boundary' could be adjusted. This odour boundary is currently a constraint on potential future development of the site. Sydney Water advised that they had no issue with the development of the site if it occurred beyond 300 metres of the boundary of the WRP. Sydney Water's response amends the odour buffer from 400 metres to 300 metres. This enabled the indicative development envisaged in **Figure 2** from which this investigation has been prepared.

4. EXISTING SEWERAGE INFRASTRUCTURE

The subject property is neighboured by an existing residential area, with subdivided lots connected to a gravity sewerage system that discharges to West Camden WRP. A review of Dial Before You Dig (DBYD) information has revealed that a DN150 PVC sewer main runs within the south-western boundary of the proposed property (as marked in **Attachment A**).

The sewer passes through the neighbouring residential area before draining to the West Camden WRP inlet works. The overall capacity of the existing gravity sewerage system that services the site and surrounding residential area is governed by a DN150 PVC concrete encased sewer, located about 300 metres north of 10 Crase Place, near Werombi Rd.

The details of this sewer main were obtained from Sydney Water's HYDRA asset database and analysed using the Sydney Water Sewerage Flow Schedule (September 2013 Edition). The grade of the sewer was found to be 1.13% with a maximum capacity of 16.5 L/s.

The grade of the sewer main immediately adjacent to the property was determined by comparing survey and DBYD data, and was found to vary between 12%-14%. At this grade the total capacity of the sewer main is found to be 53.91 L/s.

The results of the pipe capacity calculations are shown in **Table 1**.



Table 1: Comparison of sewer loadings

	No. of lots ¹	Design Flow (L/s) ²	EP ²	Max Design Flow (L/s) ³
Pre- Development (Existing) Conditions	90	12.32	315	16.5
Future Conditions (Existing + Proposed)	94	12.78	329	16.5

Notes:

- Estimated number of lots currently connected to sewer main, as shown on Sydney Water DBYD Map. The neighbouring residential area contains 90 residential lots including both developed and undeveloped sites. This analysis assumes that all lots have been developed.
- Equivalent Population, based on 3.5 EP per Lot as per WSA 02-2002-2.2 Table A1
- Calculated using the Sydney Water Sewerage Flow Schedule (EP Calculations) (Updated September 2013)

As shown above, the existing loading falls is within capacity of the existing sewer.

Future Development

The addition of the four proposed dwellings presents a 3.7% increase in design flow. The total proposed loading on the sewer main in terms of design flow is 12.78 L/s, within the maximum of 16.5 L/s (approximately 80% of its maximum design flow).

The results of the calculations show that there is adequate capacity to cater for the four additional dwellings within the existing DN150 PVC sewer main, both in terms of design flow and EP.

5. PROPOSED SERVICING OPTION

A preliminary servicing option has been prepared by WorleyParsons and involves the installation of a DN150 gravity sewer to connect each dwelling to the existing sewer main. It shows that a gravity line be placed along the rear boundary of each property to maximise land use and connect to the existing sewer main with the property boundary, approximately 40 metres downstream of the existing sewer and maintenance hole. This indicative arrangement is shown in **Attachment A**.

We note that the indicative proposed layout shows the building envelope in close proximity to the existing maintenance hole within the boundary of Lot 1 (as shown in **Attachment A**) and the final placement / location of a dwelling should take this into consideration. It is likely that this dwelling will be subject to SWC building over or adjacent to sewer requirements, such as piling of dwelling

foundations and concrete encasement of the existing sewer. Access to this maintenance hole should be considered during the design of the proposed dwelling.

6. CONCLUSION

Following a desktop review of background documentation and an investigation of existing sewerage infrastructure capacity, we advise the following regarding sewerage servicing for the proposed development of 10 Crase Place, Grasmere:

- The existing sewerage system appears to have sufficient capacity DN150 PVC concrete
 encased sewer main, located approximately 300 metres north of the property, and is
 currently being used at approximately 80% of its estimated design flow capacity.
- There is adequate capacity in the existing sewerage infrastructure, including a sewer main to the south-west of the property, to accommodate the addition of the four proposed dwellings.

WorleyParsons would also like to bring the following points to Site Plus' attention:

 Proximity of the proposed indicative building envelope for Lot 1 in relation to the existing sewer and maintenance hole may be subject to "GUIDELINES FOR BUILDING OVER/ADJACENT TO SYDNEY WATER WATER AND WASTEWATER ASSETS"

7. DISCLAIMER

WorleyParsons has undertaken a desktop study of the overall catchment and has only assessed the key pipes in the existing sewerage system for rezoning purposes only. This report is not intended to provide any approval for connection to Sydney Water systems.

Only Sydney Water can provide approval for connection to the sewerage network.

The servicing option proposed is a concept only and may not be suitable for the final subdivision of the site. The property owner should apply to Sydney Water for a Section 73 Certificate following rezoning of the site and subsequent preparation of Development Application documentation. The developer will need to engage a Water Servicing Coordinator for the Section 73 certificate and to progress the approval, design and construction of an extension of Sydney Water's sewer system.



Worley Parsons

EcoNomics

resources & energy

We trust that this report meets your requirements. Please do not hesitate to contact the undersigned on (02) 8456 7263 should you require any further information or clarification of any issue.

Regards Reviewed by

WorleyParsons

Tim MICHEL

Engineer, Water and Environment

Warren BRAZEL

Senior Civil Engineer

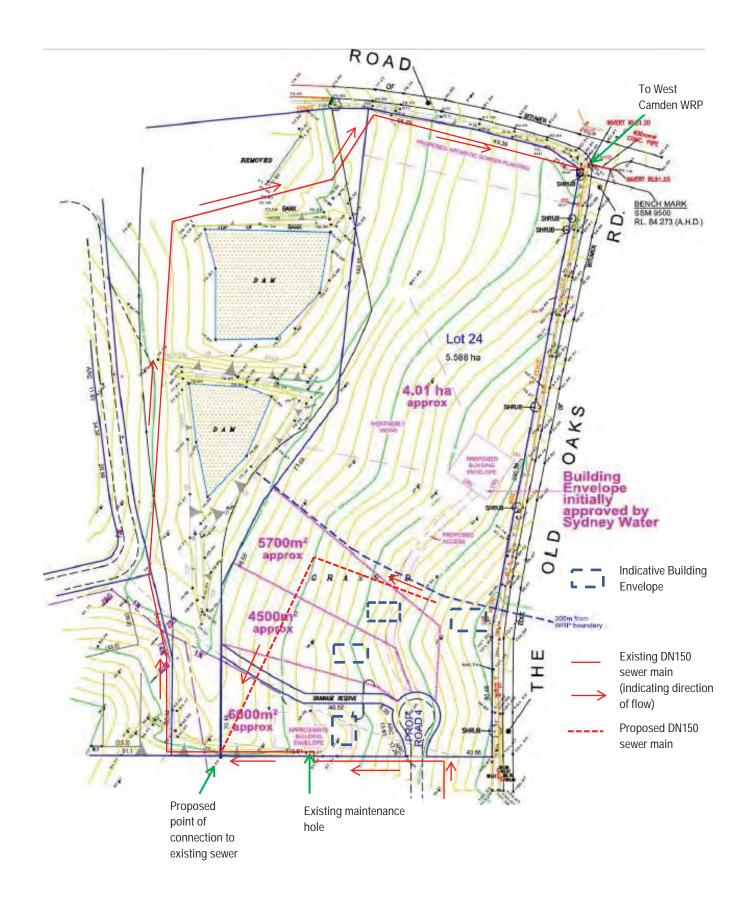
Whyl

Enclosed:

Attachment A Indicative layout of proposed development



ATTACHMENT A INDICATIVE LAYOUT OF PROPOSED DEVELOPMENT



APPENDIX G Traffic Assessment

Cowbridge Holdings Lot 24 DP 1086823 Crase Place, Grasmere Traffic Report Project No 12134 – November 2013



TRAFFIC REPORT FOR PLANNING PROPOSAL AT Lot 24 DP 1086823 Crase Place, Grasmere

Prepared For

Cowbridge Holdings Pty Ltd

Ву

Site Plus Pty Ltd (Siteplus)

www.siteplus.com.au

Head Office: 2a Thomas Street, WOLLONGONG NSW 2500

Telephone: (02) 4227 4233 Fax: (02) 4227 4133 E-mail: info@siteplus.com.au

Camden Office: 12 View Street, CAMDEN NSW 2570

Telephone: (02) 4655 5877 Fax: (02) 4655 5024

E-mail: <u>camden@siteplus.com.au</u>

Copyright ©:

This document is and shall remain the property of Site Plus (Siteplus) Pty Ltd. Unauthorised use of this document in any form whatsoever is prohibited.

Site Plus Pty. Ltd. (Incorporated in NSW) ACN 104 315 095

Document Tracking

Bootament Tracking								
Docum	ent Status	s Revision 1						
File Lo	cation	T: Projects/	T: Projects/ 12134					
Project No.		12134	12134			Date November 2013		
Rev	Author		Author		Approved			
No.		Name	Signature	Date	Name	Signature	Date	
1	Draft Report	AT		Nov	KR	-	Nov 2013	
				2013				
2	Council	AT		Jan			Jan 2014	
	Comment			2014				
				1	1		1	





IABL	E OF CONT	EN15 Page No
1.0	SUMMAR	Y1
2.0	INTRODU	CTION2
2.1	Scope of V	Vorks 2
3.0	TRAFFIC	GENERATION4
3.1 3.2 3.3 3.4 3.5	Proposed Existing Tr Additional	Use 5 raffic 5 Traffic 6 nsport Provisions 6
4.0	CONCLUS	SION7
FIGI	URES	
	URE 2.1	Area Investigated for 2001 re-zoning
FIGI	URE 3.1 URE 3.2	proposal Site Location Indicative Subdivision Plan
APF	PENDICIES	
APP	PENDIX A	Bus Route/ Timetable



1.0 SUMMARY

This Traffic Report assesses the traffic impacts relating to a Planning Proposal to enable subdivision of the site into four residential allotments. The legal description of the site is Lot 24 DP 1086823.

Currently development of the site has been limited in part because the West Camden Water Recycling Plant (WRP) is located in close proximity to the subject site. This has resulted in an odour buffer of 400m applying to the site from the boundary of the WRP. Indicative plans have been developed, and have received Sydney Water's agreement, which shows that the location of the odour buffer can be adjusted if development occurs beyond 300m from the boundary of the WRP.

The Planning Proposal is to rezone the subject site from RU1 Primary Production to R5 Large Lot Residential. Whilst the site is currently vacant, the existing zoning boundaries allow the erection of one dwelling

In our opinion, the Planning Proposal to enable the subdivision of the site will have no impact on traffic generation or infrastructure requirements.



2.0 INTRODUCTION

In 2001 a Local Environmental Study (LES) was prepared by Planning Workshop Australia to support a rezoning of (five) 5 properties to permit residential zonings in Grasmere. The land area comprising these five properties in the LES is outlined in red in Figure 2.1. The Planning Proposal received support and the current road pattern is a result of the rezoning and resubdivision of the site as shown in Figure 2.1.

To support the rezoning proposal, a range of studies were undertaken including a traffic report. One outcome of the traffic report's observations was that The Old Oaks Road was described as intersecting with Werombi Road at a T-junction. This (historic) T-junction was less than adequate for a 80km/hr as it was located within a cutting on a bend and on the crest of a hill. The road has been subsequently realigned so that it intersects with Sheathers Lane further to the east - this infrastructure work has been completed.

The subject site carries one dwelling entitlement.



Figure 2.1 Area Investigated for 2001 re-zoning proposal

Source: Planning Workshop Australia; www.googlemaps.com.au

2.1 Scope of Works

This report specifically considers the traffic impacts associated with a Planning Proposal to enable the creation of 4 lots on the subject site. In considering this assessment, it is noted that one dwelling entitlement currently exists on the site. The planning proposal to enable further subdivision of the site will create an additional 3 dwelling entitlements.





The intent of this assessment is to consider the traffic generation and capacity of the existing street system to accommodate rezoning of the site to enable additional subdivision of the site. The assessment builds on the original documentation provided in the 2001 LES.



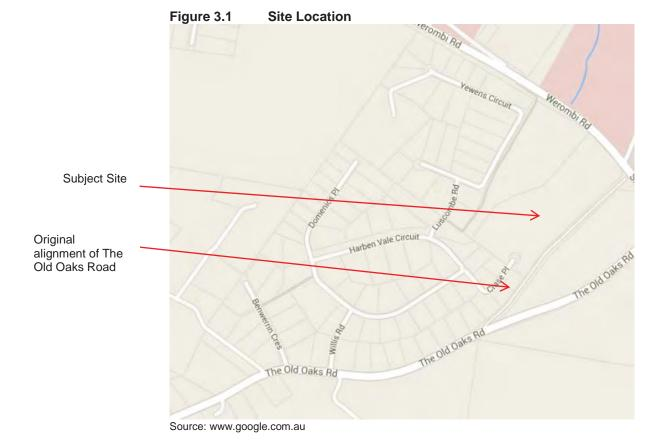
3.0 TRAFFIC GENERATION

3.1 Locality

Werombi Road is classified as a 'collector' road and provides access to the West Camden Water Recycling Plant, the Carrington Aged Care and the Camden Farms, University of Sydney. This road has an approximate length of 16km from Cawdor Road in Camden to Silverdale Road, Werombi. It is a sealed, single lane road. Werombi Road provides the northern boundary of the site and there will be no access to the site from this road.

The Old Oaks Road is also a sealed, single lane road. A portion of this road has been realigned to accommodate the previous LES investigations. The Old Oaks Road intersects with Sheathers Lane further to the east.

The subject site is located at the end of a cul-de-sac which is indirectly accessed from The Old Oaks Road, Grasmere. It is accessed via Willis Road and Harben Vale Circuit. The location of the subject site within the local street system and the original alignment of The Old Oaks Road is shown in Figure 3.1.





3.2 **Proposed Use**

The report is prepared in response to a Planning Proposal to rezone the subject site to enable future subdivision of the site. Indicative plans showing the potential subdivision of the site into 4 lots is shown indicatively in Figure 3.2.

Development of the site is currently limited by an odour buffer boundary. The plans shown in Figure 3.2 have been derived from an iterative process. Initially plans had been prepared for Sydney Water following the upgrade of the WRP which showed the 'odour boundary' could be adjusted. Sydney Water advised they had no issue with the development of the site if development occurred beyond 300m of the boundary of the WRP. Sydney Water's response essentially amends the odour buffer from 400m to 300m. This enables the indicative development envisaged in Figure 3.2 from which all investigations have occurred.



Figure 3.2 Indicative Subdivision Plan

Source: Siteplus

3.3 **Existing Traffic**

Grassmere Estate is currently subdivided into ninety-four (94) lots and the subdivision pattern can be seen in Figure 3.1. Fourteen (14) of these lots have frontage to The Old Oakes Road or Benwerrin Crescent. The remaining eighty (80) lots use Willis Road to enter Grasmere Estate.

The LES prepared in 2001 estimated the number of lots that could be developed was 80. To determine the level of traffic generation, the original LES relied on a traffic survey undertaken by Camden Council for Ellis Lane. The survey showed that for the 157 dwellings which had direct access to Ellis Lane, approximately 1,350 vehicles were recorded on the weekday. This equated to the RTA's 'Guide to Traffic

TRAFFIC REPORT



Generating Developments' which gave a standard rate of 9 trips/day for urban areas.

On this basis, a range of 8.5-9 trips per day was adopted for the 2001 LES and translated to approximately 700 vehicle trips per day (vpd). It was considered that the existing road system would not be exceeded as there was ample spare capacity in the road system.

The capacity as the road system also took into account potential future development in the area including Ellis Lane and Grasmere. It was noted that much of the development occurring in the area would use Werombi Road to travel between Cawdor and Camden. Ultimately the LES concluded that with full development of Ellis Lane and Grasmere, it would result in an additional 3,000 to 3,250 vpd. Even with full development, the net increase in traffic flow was unlikely to create any demand for road or intersection capacity improvements.

3.4 Additional Traffic

The *Guide for Traffic Generating Developments* for dwelling houses is 8.5- 9 vpd. This Planning Proposal anticipates a 4 lot subdivision which would generate an average of 35 vpd.

It is noted that the proposed R5 Large Lot Residential zone permits attached dual occupancy development. If each of the indicative lots were developed for dual occupancy, then the average traffic generation would be 70 vpd.

In the context of traffic capacity within the existing road system, the previous studies have found that there is ample capacity for the level of development anticipated. The additional traffic generated by the planning proposal and the subsequent subdivision of the site into 4 lots is not considered a significant impact on the traffic system within the Grasmere Estate nor the traffic system in the extended area. Again it is considered that even with full development, the net increase in traffic flow will not create a demand for road or intersection capacity requirements.

3.5 Public Transport Provisions

There are buses servicing the area, which have stops closest to the subject site along Sheathers Lane adjacent the intersection with The Old Oaks Road. These run approximately on the hour along three different routes. Copies of these bus routes are found in Appendix A.



4.0 CONCLUSION

This Planning Proposal is seeking the rezoning of Lot 24 DP 1086823 Crase Place Grasmere to enable future subdivision of the site.

The impact of future development has been considered in the context of the existing street system and infrastructure requirements which might arise. In applying the Traffic Generating Development Guidelines to the potential for development of the site, it has been concluded that the average 35 vpd arising out of the development of the site can be easily catered for within the existing road network and capacity of the street system. Furthermore, no additional infrastructure works are required arising from this Planning Proposal.

APPENDIX A

Bus Route/ Timetable

APPENDIX H

Contamination and Salinity Assessment



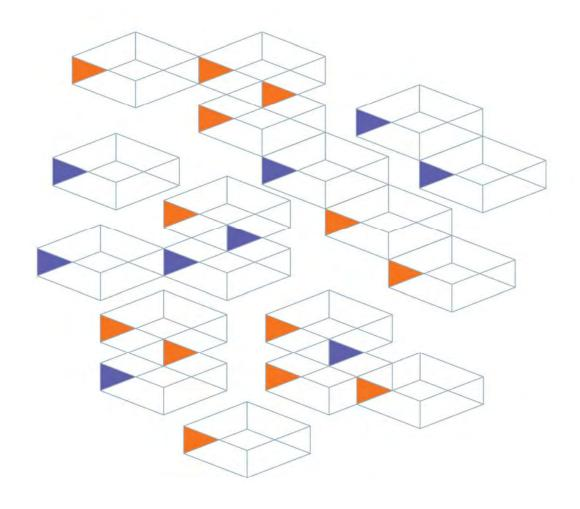
Site Plus

PHASE 1 CONTAMINATION ASSESSMENT AND SALINITY ASSESSMENT

PART LOT 24 DP1086823, 10 CRASE PLACE, GRASMERE, NSW

Report Date: 25 November 2013

Reference: ENAUWOLL04150AA-R01 (Rev. 1)



Boundaries are set by those who are afraid to push them

RECORD OF DISTRIBUTION

PHASE 1 CONTAMINATION ASSESSMENT AND SALINITY ASSESSMENT PART LOT 24 DP1086823, 10 CRASE PLACE, GRASMERE, NSW

Report Date: 25 November 2013

Report Ref: ENAUWOLL04150AA-R01 (REV.1)

Prepared for: Site Plus 2a Thomas Street WOLLONGONG NSW 2500

Project Director		Sarah Richards Principal		Shichards	
Project Manager		Colee Quayle Senior Associate		Columb	
Record of Distribu	ıtion				
Report Status:	No. of copies	Format	Distributed to	Date	Authorised by
Final	1	PDF	Anne Trezise (Site Plus)	25/11/2013	Sarah Richards Principal
Final	1	PDF	Coffey	25/11/2013	Sarah Richards Principal

CONTENTS

EXEC	CUTIVE SUMMARY	III
1	INTRODUCTION	1
2	SCOPE OF WORKS	2
3	SUMMARY OF SITE LAND USE AND SURROUNDING ENVIRONMENT	3
3.1	Topography and Drainage	4
3.2	Soil Landscape	4
3.3	Local Geology	4
3.4	Local Hydrogeology and Groundwater Use	4
3.5	Salinity Potential	5
3.6	Climate Information	6
4	SUMMARY OF PREVIOUS INVESTIGATIONS	7
4.1	Geotechnical Assessment (Regional GTS, 1995)	7
4.2	Land Capability Study (Coffey, 1999)	8
4.3	Site Classification (Geotechnique, 2005)	9
5	SITE HISTORY	10
5.1	General	10
5.2	Summary of Site History	10
5.3	Historical Information for Surrounding Areas	11
6	SITE OBSERVATIONS	12
7	DISCUSSION	13
7.1	Contamination	13
7.2	Salinity	15
8	CONCLUSIONS	16

CONTENTS

8.1	Contamination	16
8.2	Salinity	17
9	LIMITATIONS	18
10	REFERENCES	19

LIST OF ATTACHMENTS

Important Information Sheets (end of text)

Important Information about your Coffey Environmental Report

Tables

Table 1: Summary of Site Identification Information

Table 2: Annual Mean for Climate Data

Table 3: Summary of Subsurface Conditions

Table 4: Summary of Potentially Contaminating Activity, Potential Areas of Environmental

Concern, Likelihood of Contamination and Contaminants of Potential Concern

Figures (within text)

Figure A: Salinity Potential

Figures (end of text)

Figure 1: Site Locality Plan

Figure 2: Site Layout Plan Showing Approximate Sampling Locations

Appendices

Appendix A: Registered Groundwater Bore Search Results and SALIS Reports

Appendix B: Climate Data

Appendix C: Aerial Photograph Review

Appendix D: Section 149 Planning Certificate and Development Applications

Appendix E: Land Ownership Title Search Results

Appendix F: NSW EPA Online Contaminated Land Register and Online Licence Register Search

I

Results

Appendix G: WorkCover NSW Dangerous Goods Search

Appendix H: Site Photographs

Coffey ENAUWOLL04150AA-R01 (Rev.1) 25 November 2013

ABBREVIATIONS

AEC	Area of Environmental Concern	
AHD	Australian Height Datum	
bgs	below ground surface	
втех	Benzene, Toluene, Ethylbenzene and Xylenes	
COPC	Chemical of Potential Concern	
DECC	Department of Environment and Climate Change (NSW)	
DLWC	Department of Land and Water Conservation (NSW)	
NEHF	National Environmental Health Forum	
NEPM	National Environment Protection (Assessment of Site Contamination) Measure	
NSW EPA	Environment Protection Authority of New South Wales	
NSW SALIS	NSW Soil and Land Information System	
ОСР	Organochlorine Pesticide	
OPP	Organophosphorus Pesticide	
PAH	Polycyclic Aromatic Hydrocarbon	
РСВ	Polychlorinated Biphenyl	
TRH	Total Recoverable Hydrocarbon	
voc	Volatile Organic Compound	

EXECUTIVE SUMMARY

Coffey was commissioned by Site Plus to undertake a Phase 1 Contamination Assessment and Salinity Assessment at No. 10 Crase Place, Grasmere, NSW (herein referred to as the 'Site').

We understand that a submission is being prepared to amend current zoning allowing additional dwellings to occupy the site. Camden Council has requested information concerning soil contamination and salinity, as part of this submission. The building envelope is currently constrained by an odour buffer associated with Sydney Water's water treatment plant located northeast of the site. The building envelope occupies an approximate area of 2ha.

The objectives of the assessment were to:

- Assess, at a preliminary level, the potential for contamination to be present on the site from
 previous site activities with respect to its proposed land use and provide recommendations on the
 need for further stages of assessment; and
- Assess for potential salinity issues.

The scope of work developed to meet this objective included a review of site history information, review of geotechnical reports and salinity indicators, and site walkover. The results of the desk study and site walkover were interpreted and assessed with respect to these objectives.

Contamination Issues

Site history information indicates that the site has been used for grazing land since at least the 1900's. The site had formed part of a larger parcel of land (48.4ha) and has been progressively subdivided since 2005 into smaller lots. Apart from installation of minor infrastructure (i.e. cul-de-sac and stormwater drain), the site has remained undeveloped. There were some gaps in the early site history which cannot preclude certain activities occurring or structures having been present at the site.

Based on the available site history information, the likelihood of these contaminating activities occurring at the site was assessed as low to very low. Further stages of investigation are not considered necessary based on information presently available.

It is recommended that an unexpected finds procedure be developed to manage potential contamination, should it be encountered during construction. Potential contamination may include, but not limited to, oil staining, building materials such as fibre cement, burial pits, fill, odours or discolouration.

Salinity Issues

Based on literature review and topography, the site has been assessed to have a low to moderate salinity potential. A low salinity potential is expected in hill crest/sandstone areas and transitioning to a moderate potential in the lower lying regions near the western site boundary.

Salinity issues can be exacerbated through inappropriate development practices, which can mobilise salt to the surface where it can come into contact with structures. The risk to structures and style of mitigation measures are dependent on profiling and construction details of the proposed development. Management strategies are available to mitigate the effects of potential salinity and options can be further refined following additional investigations during detailed design. Further investigations can be undertaken at a future stage, for example, as part of a development application.

EXECUTIVE SUMMARY

This executive summary must be read in conjunction with the full report and in the context of the attached "Important Information about your Coffey Environmental Report" and to the statement of limitations in Section 9 of this report.

*** * ***

1 INTRODUCTION

Coffey was commissioned by Site Plus to undertake a Phase 1 Contamination Assessment and Salinity Assessment at No. 10 Crase Place, Grasmere, NSW (herein referred to as the 'Site') (Figure 1). The work was completed in general accordance with our proposal ENAUWOLL04150AA-P01, dated 6 September 2013. This report presents the findings of the assessment.

We understand that a submission is being prepared to amend current zoning allowing additional dwellings to occupy the site. Camden Council (Council) has requested information concerning soil contamination and salinity, as part of this submission. The building envelope is currently constrained by an odour buffer associated with Sydney Water's water treatment plant located north east of the site. The buffer zone is shown on Figure 2. The building envelope occupies an approximate area of 2ha.

The objectives of the assessment were to:

- Assess, at a preliminary level, the potential for contamination to be present on the site from previous site activities with respect to its proposed land use and provide recommendations on the need for further stages of assessment; and
- · Assess for potential salinity issues.

2 SCOPE OF WORKS

The work carried out by Coffey to meet the above objectives included:

- Review of published information (e.g. topographic, geological, soil landscape, salinity potential maps) and previous geotechnical reports.
- Specific information reviewed for assessing the likelihood of potential contamination to exist at the site included review of: historical title records, aerial photographs and Camden Council planning records; and search of NSW EPA and WorkCover Dangerous Goods licence databases.
- Specific information reviewed for assessing salinity potential included the collation of broad scale
 information including review of climate and rainfall data, land use and vegetation history, search of
 the NSW Office of Water groundwater database, NSW Soil and Landscape Information Systems and
 defining landforms.
- A site walkover to visually assess potential sources of contamination, observe surrounding land
 uses, topography, drainage, nearby sensitive environments, and assess details of the site history
 and desk study to further assess potential areas of environmental concern (AECs) and contaminants
 of potential concern (COPCs) and obvious evidence of saline impacted soils.
- Preparation of this report summarising results of the desk study and site walkover and making conclusions and recommendations with respect to the objectives outlined in Section 1.

3 SUMMARY OF SITE LAND USE AND SURROUNDING ENVIRONMENT

The Site identification information is summarised in Table 1. The Site locality, Site layout and general surrounding land uses are shown in Figures 1 and 2. The Site is defined on Figure 2. The Site forms part of a larger parcel of land which extends a further 265m north.

Table 1: Summary of Site Identification Information

Street Address	10 Crase Place, Grasmere, NSW	
Site Area (approximate)	2ha	
Dimensions (approximate)	165m (southern boundary) by 110m (eastern boundary)	
Title Identifiers	Part Lot 24 DP1086823	
Local Government Area	Camden	
Parish and County	Camden	
Current Zoning	R5 Large Lot Residential and RUI Primary Production under the Camden Council Local Environmental Plan (LEP) 2010.	
Grid Co-ordinates	285317E; 6228585N (from the southeastern corner of the Site)	
Surrounding Land Uses	North: Grazing land then Werombi Road and Sydney Water Sewerage Treatment Plant	
	East: Grazing land and a residential dwelling	
	South: Two residential dwellings and vacant land	
	West: Dams and connecting watercourses	

3.1 Topography and Drainage

Reference to the Camden 1:25,000 topographic map published by the New South Wales Department of Information, Technology and Management indicates that the Site is at an elevation between 80m and 100m above Australian Height Datum (AHD) (Refer to Figure 1). This is consistent with survey plans included in the Local Environmental Study (Coffey, 1999).

The site is located on the western slopes of a local rise in topography and has a moderate downward slope of 5° to 10° in that direction. Surface water that is not absorbed into the ground is likely to follow the topography, flowing west, into a series of dams and connecting watercourses adjacent to the site's western boundary. Water released from these dams will flow north through a culvert beneath Werombi Road and discharging into a larger dam located approximately 580m north of the site. The topography map and aerial photographs suggest that this dam does not routinely discharge into the Napean River located 75m north of this dam.

3.2 Soil Landscape

The Wollongong to Port Hacking 1:100,000 soil landscape series sheet 9029-9129, (Soil Conservation Service of NSW, 1990) shows that the Site is situated within the Blacktown soil landscape. Blacktown is a residual soil landscape characterised by gently undulating rises on Wianamatta Group shale with broad rounded crests and ridges of gently inclined slopes. The soils on crests and upper slopes are well drained however lower slopes are subject to poor drainage and drainage depressions. Soils are moderately reactive, highly plastic and have low fertility.

3.3 Local Geology

The 1:100,000 Wollongong-Port Hacking Geological Map 9029-9129 (Geological Survey of NSW 1985) shows that the Site is underlain by the Bringelly Shale. The Bringelly Shale is described as shale, carbonaceous claystone, laminite with coal in parts which forms part of the Wianamatta Group of Rocks. The map indicated that a geological contact with an 'unnamed sandstone member' was located near the southern part of the site. This unnamed sandstone member was described as fine to medium grained quartz-lithic sandstone.

This description is generally consistent with subsurface conditions encountered during previous investigations undertaken at the site (Refer to Section 4) and observations made of road cuttings near the site (Refer to Section 4).

3.4 Local Hydrogeology and Groundwater Use

A survey of groundwater bores within a 1 kilometre radius of the site registered with NSW Office of Water indicated that there are 10 registered bores. The bores were located between 400m and 1km from the site and were either up-gradient or cross gradient of the site. Three of the ten bores were registered with work summary sheets. These three bores were installed between 1965 and 2003 and registered for stock and / or irrigation purposes. Salinity information was listed for bores GW023588 and GW105251. Groundwater from bore GW023588 was described as 'very salty' whereas the salinity was measured at GW105251 but units were not specified. Water bearing zones were encountered in the 'clay shale' at 3m and 5.5m, and depths greater than 8.5m within shale and sandstone units.

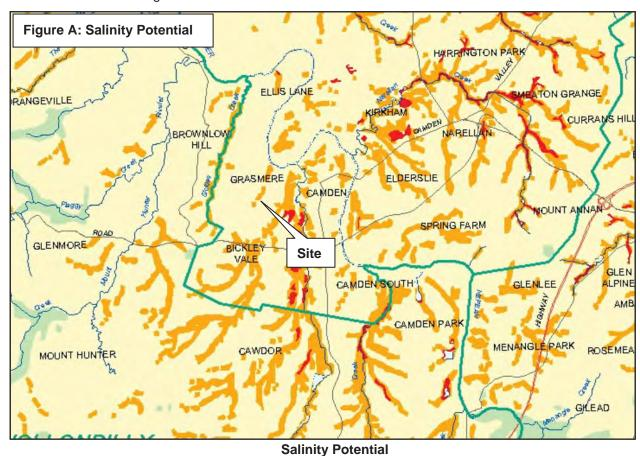
No other chemical data was listed on the work summary sheets. The work summary sheets for groundwater bores GW023588, GW072309 and GW105251 and their location are presented in Appendix A.

Based on site observations and results of the desk study, groundwater is expected to follow local topography, flowing in a westerly direction towards the dams and connecting watercourses. Depth to groundwater across the site is expected to be variable. In areas of higher elevation, groundwater may be encountered at depths between 3m and 5m; however in lower regions near the foot slopes, groundwater could be less than 1m from the ground surface and in periods of heavy rain groundwater seepages may be observed.

3.5 Salinity Potential

The Salinity Potential in Western Sydney 2002 (NSW DIPNR, 2003) map indicates the site located within an area of moderate salinity potential where saline areas may occur in this zone, which have not yet been identified or may occur if risk factors change adversely (Refer to Figure A). This zone is characterised by hill slopes and crests on Wianamatta Group Shales and situated within particular soil landscapes including the Blacktown Soil Landscape. Other salinity indicators such as scalding and certain vegetation types were also associated with this zone.

A high salinity potential was mapped in an area adjacent to the site's western boundary and appears to be associated with the three dams and connecting watercourses (Refer to Figure A). The map indicates these areas are predisposed to salinity based on soil, geology, groundwater and topography. This area is also located at the lower slopes of a local rise and forms part of a drainage system where water accumulation is high.



High

Moderate

Known Salinity

The NSW Soil and Land Information System (SALIS) database was reviewed and identified three soil technical reports prepared for properties located between 600m to 1.1km from the site. A copy of these reports and map showing where the soil survey was done is presented in Appendix A.

Profiles 58 and 59 represent hillcrest or hill slope similar to that of the site, whereas Profile 84 is located in along a plain. Electrical conductivity concentrations reported in soils from profiles 58 and 59 were notably lower than those at profile 84. This was consistent with field observations where salting was evident at Profile 84. Profiles 58 and 59 reports "no salting evident", however Profile 59 did note "might be salty". This observation for Profile 59 does not appear to be reflected in electrical conductivity results that suggest the potential for salt is low. Based on the descriptions provided, Profiles 58 and 59 are comparable with the landform for the site. Therefore, salinity conditions at the site could be similar to those encountered at Profiles 58 and 59.

3.6 Climate Information

Rainfall and other climate statistics for the Site were recorded by the Bureau of Meteorology at Camden Airport (Station No. 68192), which is located approximately 2.7km north of the Site (Refer to map in Appendix B).

These statistics are based on data recorded by the Camden Airport weather station since 1943 and are presented in Appendix B. Table 2 provides a summary of annual mean for temperature, rainfall and wind. No information was available on evaporation.

Table 2: Annual Mean for Climate Data

Climate	Poinfall (mm)	Temperature (°C)		Wind (km/h)	
Data	Rainfall (mm)	Minimum	Maximum	9am conditions	3pm conditions
Mean	768.4	10.2	23.6	7.0	15.9

Climate information can be incorporated into future salinity assessments once building designs are finalised.

4 SUMMARY OF PREVIOUS INVESTIGATIONS

Coffey was commissioned by Planning Workshop Australia in 1999 to undertake a land capability assessment incorporating items of landform, geotechnical, mineral resources, soils and agricultural capability of a 48.4ha study area, which included the current site. As part of the 1999 study, Coffey reviewed a report prepared by Regional GTS Pty Ltd presenting results of a geotechnical investigation undertaken in 1995. The references for these reports are listed below:

- Regional GTS Pty Ltd (1995) Geotechnical Assessment for proposed residential development, Lots 100, 102 and Part 1 Old Oakes Road, Camden (Report Ref: 95225/GK/1, dated 8 August 1995).
- Coffey Geosciences Pty Ltd (1999) Grasmere Local Environmental Study Land Capability Study, southwest corner of Werombi Road and Old Oaks Road, Grasmere (Report Ref: S20166/1-AG, dated 28 July 1999).

A geotechnical report held on Council file was briefly reviewed (Geotechnique, 2005). The reference for this report is listed below:

 Geotechnique Pty Ltd (2005) Site Classification for Proposed Subdivision, cnr Werombi and Old Oakes Roads, Grasmere (Report Ref: 10255/2-AA, dated 4 July 2005).

The relevant parts of these reports are summarised in the following sections.

4.1 Geotechnical Assessment (Regional GTS, 1995)

Regional GTS (GTS) was commissioned by T.J. O'Donnell & Associates Pty Ltd to undertake a geotechnical assessment of a 43.6ha property, including the current Site. The purpose of the assessment was to assess the suitability of the land for proposed residential development. This included site stability, site classification (in accordance with AS2870.1 & .2, 1990) and other geotechnical restraints.

To achieve this objective, published geological information was reviewed, site observations of surface features such as rock outcrops and vegetation were made and collecting information on subsurface conditions from seven hand auger boreholes drilled to a maximum depth of 1.2m.

The Site and surrounding properties were mostly covered with a thick grass that had been recently slashed and trees were sparsely located throughout the area. Residential dwellings were noted west and south of the Site, but none were observed on the Site. Dams and connecting watercourses were present at the time of the assessment. The report notes that water releases from these dams flow north towards a culvert beneath Werombi Road. This culvert is located approximately 150m west of the Werombi Road and Old Oaks Road intersection.

The subsurface conditions encountered at the borehole locations were topsoil overlying residual clay soils then extremely to highly weathered shale. No fill or groundwater was observed at the borehole locations. The subsurface conditions are summarised in Table 3.

Table 3: Summary of Subsurface Conditions

Unit	Description	Unit Thickness
Topsoil	Clayey silt, low plasticity, highly organic, dry to moist, firm.	0.2m to 0.3m
Residual	Silty Clay, medium to high plasticity, red-brown becoming orange-grey with depth, moist, stiff.	0.8m to >1m
Extremely to highly Weathered Shale	Shale, grey. Extremely weathered shale (described as a soil) was dry to moist and very stiff to hard.	Unknown

The soil observed at the dams and connecting water courses was inferred to be alluvial, comprising silts but was not assessed directly. The closest borehole to the current site was located approximately 100m north of the site's northern boundary and was the only borehole to encounter highly weathered shale. Highly weathered shale was also observed in road cuttings near the Sewerage Treatment Plant, a further 170m north of this borehole. The assessment inferred the shales to be those consistent with the Bringelly Shale Member of the Wianamatta Group of rocks.

4.2 Land Capability Study (Coffey, 1999)

A land capability assessment was undertaken by Coffey in 1999 for inclusion in a Local Environmental Study being prepared by Planning Workshop Australia. The study area included five lots occupying 48.4ha. The Site formed part of Lot 102 DP841639. As previously discussed, the study included landform, geotechnical, mineral resources, soils and agricultural capability.

Land within the Grasmere area has traditionally been used for agricultural purposes such as cattle grazing, dairy farming and occasional cropping. However since the early 1970's, these activities were reduced due to land sub-division for hobby farms and rural residential use.

The study area had not been exposed to significant agricultural activities for several years however occasional grazing and pastoral improvement were still common on Lot 102 DP841639 at the time of the study. There was evidence of past overgrazing, concurrent leaching and soil erosion.

The study area was divided into four geotechnical zones based on geology, topography and risk of slope instability. The Site formed part of Zone B described as 'flanking slopes of 5° to 10°' with a low risk of slope instability. The geology for this Zone comprised colluvial and residual soils, less than 2m depth developed on either shale or sandstone. No rock outcrops were observed on Site. However, sandstone outcrops were observed in road cuttings east of the Site and another located near residential housing located approximately 400m south of the Site. Shale outcrops were noted along Werombi Road. Inferred locations of these outcrops are shown on Figure 2.

A fill mound approximately 2.5m high and 100m long was located near the south-western boundary of Lot 102 DP841639. The exact location of this fill mound was not provided. There was no further discussion concerning the occurrence of fill materials within the study area.

Four soil samples were collected across the study area targeting depths between 0.1m and 0.5m and tested for dispersion characteristics. The closest sampling location to the Site was located approximately 15m north of the northern Site boundary. This sample was collected at 0.5m representing red-brown sandy clays; clays were medium plasticity and sands fine to medium grained.

Phase 1 Contamination Assessment and Salinity Assessment Part Lot 24 DP1086823, 10 Crase Place, Grasmere, NSW

The laboratory results indicated that non-dispersive materials were present at this location. The results for other samples were variable and more dispersive.

Vegetation occurrences were discussed in broad terms for the study area. A mixture of native and introduced grasses in particular Paspalum and Phalarius, and smaller amounts of native Sedge, Kikuyu, Couch and Clovers. There was significant intrusion of weeds in the pasture, mainly of the Feather Grass and Fireweed varieties at the time of the study. Generally few trees occupied the study area. Minimal trees comprising Red Gum, and Red and Grey Box varieties generally occupied southern parts of the study area, south of the Site.

4.3 Site Classification (Geotechnique, 2005)

The majority of test pit locations were positioned in the subdivision area located west of the site. One test pit appears to have been positioned within the southern portion of the site immediately south of the cul-de-sac. The report indicates this test pit was excavated during previous geotechnical investigations. The subsurface conditions were similar to those encountered in previous investigations. No groundwater inflows were observed within the investigation depth of 2.5m. The report noted that groundwater seepages may occur in periods of rainfall.

5 SITE HISTORY

5.1 General

Information on the Site history was obtained from:

- · Review of selected aerial photographs;
- A historical land title search to review previous landowners and possible past uses of the Site;
- Interviews with available people familiar with the history and operations of the Site;
- A search of NSW EPA register for listings of the Site and nearby Sites;
- · A review of Camden Council records and planning certificate; and
- A search of dangerous goods licenses held for the Site by WorkCover.

The Site history information is presented in Appendix C to G and a summary is provided below.

5.2 Summary of Site History

The general chronology of the site land use history is summarised below:

- Prior to 1901 unknown;
- 1901 to 1945 owned by farmers/graziers;
- 1945 to 1955 owned by a clerk and hotel keeper;
- 1955 to 1989 owned by several government departments;
- 1989 to 2003 owned by University of Sydney for grazing use;
- 2003 to current owned by two company entities;
- 2005 subdivision of Lot 1. Site formed part of Lot 102; and
- 2012 subdivision of Lot 102. Site formed part of Lot 24.

Site history information indicates that the site has been used for grazing land since at least the 1900's. The site had formed part of a larger parcel of land (48.4ha) and has been progressively subdivided from 2005 into smaller lots. Apart from the construction of a cul-de- sac and stormwater drain (directing water from the cul-de- sac to watercourse west of the site) circa 2007, no other activities are known to have occurred on the site.

A representative from University of Sydney provided information of site activities during their tenure on the site. The University representative was involved with the site for approximately 20 years. The site was used as part of the University's agricultural / veterinarian program where a variety of sheep, cattle and horses grazed at the site. The animals were periodically transported to another property located on Mayfarm Road, where they were treated for ticks, worms and other parasites. Mayfarm Road is located approximately 3km west of the site. No chemicals (e.g. pesticides, fuels, etc) were stored onsite and no tick dips were used to manage animal parasites. Any animals that died at the site were taken to the University for dissection and further study. No crops, ploughing or filling took place during the University's tenure. The site eventually become surplus to the University's needs and was sold in 2003.

Phase 1 Contamination Assessment and Salinity Assessment Part Lot 24 DP1086823, 10 Crase Place, Grasmere, NSW

Council records indicate that a development application (DA) for student accommodation, education and associated seminars/functions was submitted for Lot 1 in 1991. Based on aerial photographs, it is likely this building was constructed south or southeast of the site. Another DA was submitted to Council for the construction of a brick stables building for Lot 24 in 2007. Based on other site history information and site observations construction of this building has not commenced. Council indicate their records do not extend past 1991 and have no record of complaints or other information pertaining to the site. A copy of these DA's is included in Appendix D.

The planning certificate for the site (under Section 149 of the Environmental Planning and Assessment Act, 1979) indicates the land is not subject to any notifications under the Contaminated Land Management Act 1997.

The WorkCover search of the Stored Chemical Information Database (SCID) for licenses to keep dangerous goods indicated that no records pertaining to dangerous goods storage existed for the site.

There are currently no notices on the NSW EPA contaminated land record.

The following gaps in the site history are noted:

• Limited information is available on the early history of the site and therefore, some site activities may not have been identified.

5.3 Historical Information for Surrounding Areas

The University representative provided anecdotal information concerning the early history of the area but was unclear if there was a direct relationship to the site. This information included:

- A boys home "on top of the hill" (presumably south or southeast of the site) operated by the Department of Youth and Community Services between 1980 and 1989; and
- Unspecified use of the area by the Department of Defence during World War 2. Based on property
 title information, the Commonwealth did not acquire the site until 1955 and prior to this was privately
 owned. This would suggest the site was not used by Department of Defence.

Although the site appears to have remained generally undeveloped, surrounding properties to the east, south and west have progressively transformed from grazing land to rural / residential land use. Northeast of the site, a sewerage treatment plant was constructed circa 1975. The dams west of the site were progressively constructed starting prior to 1954 and completed by circa 1975.

In the 1954 aerial photograph, a structure and driveway was evident in the northeastern corner of Lot 24, but had been removed by 1965. Other evidence of activities on the remaining parts of Lot 24 was not observed until 2007. In 2007, two patches of exposed soils were observed north of the site. Although some grass cover has re-established across these areas since 2007, exposed soil is still evident.

6 SITE OBSERVATIONS

An environmental scientist made observations of the Site and nearby surrounds on 21 October 2013 during a site walkover. A summary of the relevant observations made is described below, with the Site layout and relevant features shown in Figure 2. An aerial photograph showing the current Site is presented in Figure 2. Relevant Site photographs (Plates 1 to 6) are also presented in Appendix H.

The Site was irregular in shape and except for a cul-de-sac occupying the southeastern portion of the site was vacant (i.e. no buildings/structures present). The Site was accessible from Crase Place which terminated within the southeastern portion of the site. The northern and eastern site boundaries were defined by a wooden fence and the western boundary by a serious of dams, connecting watercourses and a chain wire fence. Chain wire fencing was used along parts of the southern boundary to define the property boundary between residential Lots and the site.

The Site and remaining parts of Lot 24 are situated on the western slope of a local rise (Plate 3). The ground surface has a moderate downward slope (ranging between 5% and 10%) mostly towards the west with some cross slope towards the north (Plate 3). At the base of these slopes were a series of local depression, which at the time of the site visit were dry and firm underfoot (Plates 1, 2 and 5). During periods of heavy rain, water is likely to accumulate in these areas causing saturated ground conditions. These areas generally correlated with darker green zones observed on aerial photographs.

The Site and remaining parts of Lot 24 were generally grass covered with some patches of exposed soil (Plates 2 and 5). One of these patches was located adjacent to the southern boundary and may be associated with the construction of the adjoining residential dwelling (Plates 2 and 4). Some gravel fill was observed in this area. The other two patches of exposed soil were located north of the site and corresponded to exposed ground observed in the 2007 aerial photograph (Plate 5). At the time of the site walkover some grass cover had re-established in these areas. Some brick fragments were observed suggesting these exposed areas may have been associated with a localised filling event during construction of nearby residential dwellings (Plate 6).

Evidence of a slight depression was observed between the cul-de-sac and watercourses west of the site. This depression is consistent with that observed in the 2007 aerial photograph and appears to be associated with the stormwater drainage system. This depression is also consistent with the drainage easement shown on title diagrams (Appendix E). The drainage appears to capture water accumulated within the cul-de-sac and directs it towards the watercourses located west of the site. No other structures or infrastructure was observed on the site. A building once occupied the northeastern corner of Lot 24 (offsite) circa 1954. Evidence of this former structure was not apparent during the site walkover however the long grass may have obscured any remnants.

There was no evidence of salinity indicators onsite such as yellowing vegetation or dieback, scalding or efflorescence. No groundwater seepages or springs were observed.

Apart from some localised filling in offsite areas, no other evidence of potentially contaminating activities or indications of contamination (such as oil staining, etc) was observed.

7 DISCUSSION

7.1 Contamination

Site history information and site observations indicate that site activities have generally been associated with grazing and the site has remained undeveloped. Activities and potential sources of contamination associated with this land use could have potentially included:

- · Importing fill of unknown quality and origin;
- Potential weathering of hazardous building materials, demolition of site structures and use of pesticides near buildings;
- Storage of fuels and chemicals in former farming buildings and sheds;
- Use of pesticides for treating parasites on livestock;
- · Filling of disused farm dams with waste materials;
- · Burial of deceased livestock.

The likelihood of these activities and potential sources of contamination occurring onsite and associated Contaminants of Potential Concern (COPCs) based on site history and observation information is discussed in Table 4.

Phase 1 Contamination Assessment and Salinity Assessment Part Lot 24 DP1086823, 10 Crase Place,

Grasmere, NSW

Table 4: Summary of Potentially Contaminating Activities, Potential Areas of Environmental Concern, Likelihood of Contamination and Contaminants of Potential Concern

Potentially Contaminating Activity/Source	Sub Component / Description	Potential Areas of Environmental Concern (See also Figure 2)	Likelihood of Contamination*	Potential Chemicals of Concern
Fill of Unknown Origin and Quality	Surplus soil (cut materials) transferred to site during construction of neighbouring subdivisions south and southeast of the site.	Localised areas near the northern site boundary and near the southern boundary adjacent recently constructed residential dwellings. Soil and groundwater media potentially impacted.	Low likelihood of contamination and appears to be localised. Geotechnical reports did not identify fill at the site. The fill material appears to have been derived from excavation of natural soils although some brick fragments were observed in filled areas near the northern boundary. Some gravel fill was observed near the southern boundary and possibly associated with the distribution of excess materials following construction of the adjoining residential dwelling. No other evidence of construction materials was observed on the ground surface near filled areas.	TRH, BTEX, PAH, OCP, OPP, PCB, heavy metals, asbestos
Potential weathering of hazardous building materials, demolition of site structures and use of pesticides near buildings	Weathering of hazardous building materials such as lead paint, fibre cement containing asbestos and galvanised iron. Potentially present from former and existing site structures. Possible use of pesticides near structures.	Typically contamination associated with this AEC is identified adjacent to former structures or in areas where demolition has taken place. Generally near surface soil are potentially impacted.	Very low likelihood of contamination. Site history information has not identified any structures within the site suggesting contamination associated with the use of pesticides around building and weathering of hazardous building materials is unlikely.	OCP, OPP and heavy metals, asbestos
Storage of fuels and chemicals in former farm buildings and sheds	Storage and use of fuels, oils and lubricants or other chemicals	Contamination would typically be present in near surface soils in areas where these chemicals were stored. Soil and groundwater media potentially impacted.	Very low likelihood of contamination. Site history information has not identified any structures onsite, storage or the use of chemicals onsite.	TRH, BTEX, PAH, OCP, OPP, arsenic
	Use of pesticides for treating parasites on livestock.	Contamination would typically occur in near designated treatment areas, such as a tick dip. Contamination would be present in both surface soil and at depth depending on the method of pesticide application. Soil and groundwater media potentially impacted.	Low likelihood of contamination. Site history suggests parasite management occurred offsite in recent years however limited information is available on early history for the site.	OCP, OPP, arsenic
Filling and disposal of wastes in farm dams or other areas	Filling of dams with waste materials and / or burial of dead livestock.	Contamination would typically be present within the fill materials used to fill the dam and possibly dam sediments from runoff from upslope areas. Contamination associated with livestock burial areas would be localised to burial cell. Soil and groundwater media potentially impacted.	Filling of dams with waste materials and / or materials and / or materials and / or materials and / or naterials and / or dead livestock. Purial of dead livestock. Durial of dead livestock. Durial of dead livestock. Soil and groundwater media potentially impacted. Low likelihood of contamination. Three dams were constructed west of the site and are presently filled with water. Aerial photographs did not identify and area presently filled with water. Aerial photographs did not identify and area presently filled with water. Aerial photographs did not identify and integrated with integrated with livestock burial areas. The University confirmed during their areas. The University confirmed during their areas. The University confirmed during their areas. The University confirmed during their areas. The University confirmed during their areas. The University confirmed during their areas. The University confirmed during their areas. The University confirmed during their areas. The University confirmed during their areas. The University confirmed during their areas. The University confirmed during their areas. The University confirmed during their areas. The University confirmed during their areas, and purying dead animals were removed from site.	TRH, BTEX, PAH, OCP, PCB, heavy metals, asbestos, nutrients, pathogens.

based on the site history study and field observations.

Total Recoverable Hydrocarbons TRH

Benzene, Toluene, Ethylbenzene, Xylene Polycyclic Aromatic Hydrocarbons BTEX

Polychlorinated Biphenyl PAH

Heavy Metals arsenic, cadmium, chromium, copper, lead, nickel, mercury, zinc Organophosphorus Pesticides Organochlorine Pesticides OCP

Coffey ENAUWOLL04150AA-R01 (Rev.1) 25 November 2013

7.2 Salinity

The desk study has indicated that the site is located within an area of moderate salinity potential, particularly lower lying regions within the western portions of the site. Previous investigations observed sandstone near the southern and southeastern parts of the site and potentially associated with the local rise in topography. These areas are likely to pose a lower salinity potential than the lower western portions of the site.

No groundwater information was available directly relating to the site. Groundwater information from other properties in the region indicates water bearing zones encountered at depths between 3m and 5m in weathered shale. Natural springs or seepages were not observed during the site walkover however perched/shallow groundwater may daylight as springs or seepages during heavy rainfall periods. It should be noted that water bearing zones within the Bringelly Shale are typically saline.

The 2007 aerial photograph indicated potential white efflorescence in areas immediately surrounding dams, located west of the site. This white feature may also be associated with hydromulching rather than salt as vegetation growth substantially increased in later years. Potential hydromulching is consistent with site observations, as no evidence of salt impacts were noted onsite or in nearby surrounding areas.

Inappropriate development practices could mobilise the potentially saline groundwater to the surface, or lower the site surface to intercept saline soils, not just in the topographically low areas on site, but also in more elevated locations. Inappropriate practices could include:

- Excessive removal of vegetation, thereby reducing the amount of water intake by plants and increasing infiltration of rainwater into the soil, causing the water table to rise nearer the ground surface;
- Overwatering of future parks and gardens causing the water table to rise nearer the ground surface;
- Construction of retaining walls and excessive compaction can form barriers to groundwater flow, resulting in a rising groundwater table or perched water behind the wall. Saline water can also lead to damage of the retaining wall;
- Pipes extending into the groundwater zone can be corroded quicker than normal. Burst and / or leaking pipes can exacerbate the problem by rising the water table; and
- Drilling of piers, footings etc into the groundwater surface can lead to capillary rise of the groundwater table, particularly in clay soils.

8 CONCLUSIONS

8.1 Contamination

Site history information indicates that the site has been used for grazing land since at least the 1900's. The site had formed part of a larger parcel of land (48.4ha) and has been progressively subdivided since 2005 into smaller lots. Apart from installation of minor infrastructure (i.e. cul-de-sac and stormwater drain), the site has remained undeveloped. There were some gaps in the early site history which cannot preclude certain activities occurring or structures having been present at the site. Potentially contaminating activities that may occur at rural sites and may have occurred at the site include:

- · Importing fill of unknown quality and origin;
- Potential weathering of hazardous building materials, demolition of site structures and use of pesticides near buildings;
- Storage of fuels and chemicals in former farming buildings and sheds;
- Use of pesticides for treating parasites on livestock;
- · Filling of disused farm dams with waste materials;
- · Burial of deceased livestock.

Based on the available site history information, the likelihood of these contaminating activities occurring at the site was assessed as low to very low. Further stages of investigation are not considered necessary based on information presently available.

It is recommended that an unexpected finds procedure be developed to manage potential contamination, should it be encountered during construction. Potential contamination may include, but not limited to, oil staining, building materials such as fibre cement, burial pits, fill, odours or discolouration.

8.2 Salinity

Based on literature review and topography, the site has been assessed to have a low to moderate salinity potential. A low salinity potential is expected in hill crest/sandstone areas and transitioning to a moderate potential in the lower lying regions near the western site boundary. Further investigation is required to confirm this assessment along with developing appropriate strategies for managing the level of salinity present at the site. Further investigations can be undertaken at a future stage, for example, as part of a development application.

Salinity issues can be exacerbated through inappropriate development practices, which can alter groundwater levels, or disturb soils and mobilise salt to the surface, where it can come into contact with structures. The following management strategies and options are provided for preliminary planning purposes only. Further investigation would be best undertaken once more details are known with respect to the proposed development.

Options that may be used to mitigate the effects of potential saline soils or groundwater on the site include the following:

- Minimising water infiltration;
- Landscaping using salt-tolerant native plants in areas identified with slightly saline soils;
- Sealing the base of stormwater detention ponds;
- Retaining as much deep-rooted vegetation on site as possible;
- Minimising soil disturbance such as compaction and cut and fill;
- Water proofing slab work;
- · Provide good site drainage to prevent water-logging;
- The use of higher strength concrete with thicker cover and exposure class masonry;
- Minimise disturbance on groundwater flow caused by utility trenches; and
- Soils replaced in their original order if deep (<1m) excavations are undertaken.

Phase 1 Contamination Assessment and Salinity Assessment Part Lot 24 DP1086823, 10 Crase Place, Grasmere, NSW

9 LIMITATIONS

Limited information is available on the early history of the site and therefore, some site activities may not have been identified. In addition, aerial photographs are up to 11 years apart and other site history information available prior to 1990 is limited. We cannot preclude that potentially contaminating activities took place during these periods. Allowances for uncertainties and potential unexpected finds should be made during planning and development phases.

In preparing this report, Coffey has relied on information in reports made available to Coffey by the client and prepared by other consultants. Coffey has assumed that these consultants performed the scope of works in general accordance with standard industry procedures and guidance materials at the time and that the information is suitable.

We draw your attention to the attached sheet titled "Important Information about your Coffey Environmental Report" which must be read in conjunction with this report.

10 REFERENCES

- Coffey Geosciences Pty Ltd (1999) Grasmere Local Environmental Study Land Capability Study, southwest corner of Werombi Road and Old Oaks Road, Grasmere (Report Ref: S20166/1-AG, dated 28 July 1999);
- 2. **Geological Survey of NSW (1985)** 1:100,000 Wollongong to Port Hacking Geological Series Sheet No. 9029-9129, edition 1;
- 3. **Geotechnique Pty Ltd (2005)** Site Classification for Proposed Subdivision, Cnr Werombi and Old Oakes Roads, Grasmere (Report Ref: 10255/2-AA, dated 4 July 2005);
- 4. **NEPC (1999)** National Environmental Protection (Assessment of Site Contamination) Measure 1999, National Environment Protection Council;
- 5. **NEPC (2013)** *National Environmental Protection (Assessment of Site Contamination) Measure 1999*, as amended in 2013, National Environment Protection Council;
- 6. **NSW DEC (2006)** Guidelines for the NSW Auditor Scheme, 2nd Ed;
- 7. **NSW Department of Infrastructure, Planning and Natural Resources (2003)** Salinity Potential in Western Sydney 2002;
- 8. **NSW Department of Information, Technology and Management (2000)** *Camden 1:25,000 Topographic Map 9029-4N*, 3rd Edition;
- 9. NSW OEH (2000) Guidelines for Reporting on Contaminated Sites;
- Regional GTS Pty Ltd (1995) Geotechnical Assessment for proposed residential development, Lots 100, 102 and Part 1 Old Oakes Road, Camden (Report Ref: 95225/GK/1, dated 8 August 1995).



Important information about your Coffey Environmental Report

Introduction

This report has been prepared by Coffey for you, as Coffey's client, in accordance with our agreed purpose, scope, schedule and budget.

The report has been prepared using accepted procedures and practices of the consulting profession at the time it was prepared, and the opinions, recommendations and conclusions set out in the report are made in accordance with generally accepted principles and practices of that profession.

The report is based on information gained from environmental conditions (including assessment of some or all of soil, groundwater, vapour and surface water) and supplemented by reported data of the local area and professional experience. Assessment has been scoped with consideration to industry standards, regulations, guidelines and your specific requirements, including budget and timing. The characterisation of site conditions is an interpretation of information collected during assessment, in accordance with industry practice,

This interpretation is not a complete description of all material on or in the vicinity of the site, due to the inherent variation in spatial and temporal patterns of contaminant presence and impact in the natural environment. Coffey may have also relied on data and other information provided by you and other qualified individuals in preparing this report. Coffey has not verified the accuracy or completeness of such data or information except as otherwise stated in the report. For these reasons the report must be regarded as interpretative, in accordance with industry standards and practice, rather than being a definitive record.

Your report has been written for a specific purpose

Your report has been developed for a specific purpose as agreed by us and applies only to the site or area investigated. Unless otherwise stated in the report, this report cannot be applied to an adjacent site or area, nor can it be used when the nature of the specific purpose changes from that which we agreed.

For each purpose, a tailored approach to the assessment of potential soil and groundwater contamination is required. In most cases, a key objective is to identify, and if possible quantify, risks that both recognised and potential contamination pose in the context of the agreed purpose. Such risks may be financial (for example, clean up costs or constraints on site use) and/or physical (for example, potential health risks to users of the site or the general public).

Limitations of the Report

The work was conducted, and the report has been prepared, in response to an agreed purpose and scope, within time and budgetary constraints, and in reliance on certain data and information made available to Coffey.

The analyses, evaluations, opinions and conclusions presented in this report are based on that purpose and scope, requirements, data or information, and they could change if such requirements or data are inaccurate or incomplete.

This report is valid as of the date of preparation. The condition of the site (including subsurface conditions) and extent or nature of contamination or other environmental hazards can change over time, as a result of either natural processes or human influence. Coffey should be kept appraised of any such events and should be consulted for further investigations if any changes are noted, particularly during construction activities where excavations often reveal subsurface conditions.

In addition, advancements in professional practice regarding contaminated land and changes in applicable statues and/or guidelines may affect the validity of this report. Consequently, the currency of conclusions and recommendations in this report should be verified if you propose to use this report more than 6 months after its date of issue.

The report does not include the evaluation or assessment of potential geotechnical engineering constraints of the site.

Interpretation of factual data

Environmental site assessments identify actual conditions only at those points where samples are taken and on the date collected. Data derived from indirect field measurements, and sometimes other reports on the site, are interpreted by geologists, engineers or scientists to provide an opinion about overall site conditions, their likely impact with respect to the report purpose and recommended actions.

Variations in soil and groundwater conditions may occur between test or sample locations and actual conditions may differ from those inferred to exist. No environmental assessment program, no matter how comprehensive, can reveal all subsurface details and anomalies. Similarly, no professional, no matter how well qualified, can reveal what is hidden by earth, rock or changed through time.

The actual interface between different materials may be far more gradual or abrupt than assumed based on the facts obtained. Nothing can be done to change the actual site conditions which exist, but steps can be taken to reduce the impact of unexpected conditions.

For this reason, parties involved with land acquisition, management and/or redevelopment should retain the services of a suitably qualified and experienced environmental consultant through the development and use of the site to identify variances, conduct additional tests if required, and recommend solutions to unexpected conditions or other unrecognised features encountered on site. Coffey would be pleased to assist with any investigation or advice in such circumstances.

Recommendations in this report

This report assumes, in accordance with industry practice, that the site conditions recognised through discrete sampling are representative of actual conditions throughout the investigation area. Recommendations are based on the resulting interpretation.

Should further data be obtained that differs from the data on which the report recommendations are based (such as through excavation or other additional assessment), then the recommendations would need to be reviewed and may need to be revised.

Report for benefit of client

Unless otherwise agreed between us, the report has been prepared for your benefit and no other party. Other parties should not rely upon the report or the accuracy or completeness of any recommendation and should make their own enquiries and obtain independent advice in relation to such matters.

Coffey assumes no responsibility and will not be liable to any other person or organisation for, or in relation to, any matter dealt with or conclusions expressed in the report, or for any loss or damage suffered by any other person or organisation arising from matters dealt with or conclusions expressed in the report.

To avoid misuse of the information presented in your report, we recommend that Coffey be consulted before the report is provided to another party who may not be familiar with the background and the purpose of the report. In particular, an environmental disclosure report for a property vendor may not be suitable for satisfying the needs of that property's purchaser. This report should not be applied for any purpose other than that stated in the report.

Interpretation by other professionals

Costly problems can occur when other professionals develop their plans based on misinterpretations of a report. To help avoid misinterpretations, a suitably qualified and experienced environmental consultant should be retained to explain the implications of the report to other professionals referring to the report and then review plans and specifications produced to see how other professionals have incorporated the report findings.

Given Coffey prepared the report and has familiarity with the site, Coffey is well placed to provide such

assistance. If another party is engaged to interpret the recommendations of the report, there is a risk that the contents of the report may be misinterpreted and Coffey disowns any responsibility for such misinterpretation.

Data should not be separated from the report

The report as a whole presents the findings of the site assessment and the report should not be copied in part or altered in any way. Logs, figures, laboratory data, drawings, etc. are customarily included in our reports and are developed by scientists or engineers based on their interpretation of field logs, field testing and laboratory evaluation of samples. This information should not under any circumstances be redrawn for inclusion in other documents or separated from the report in any way.

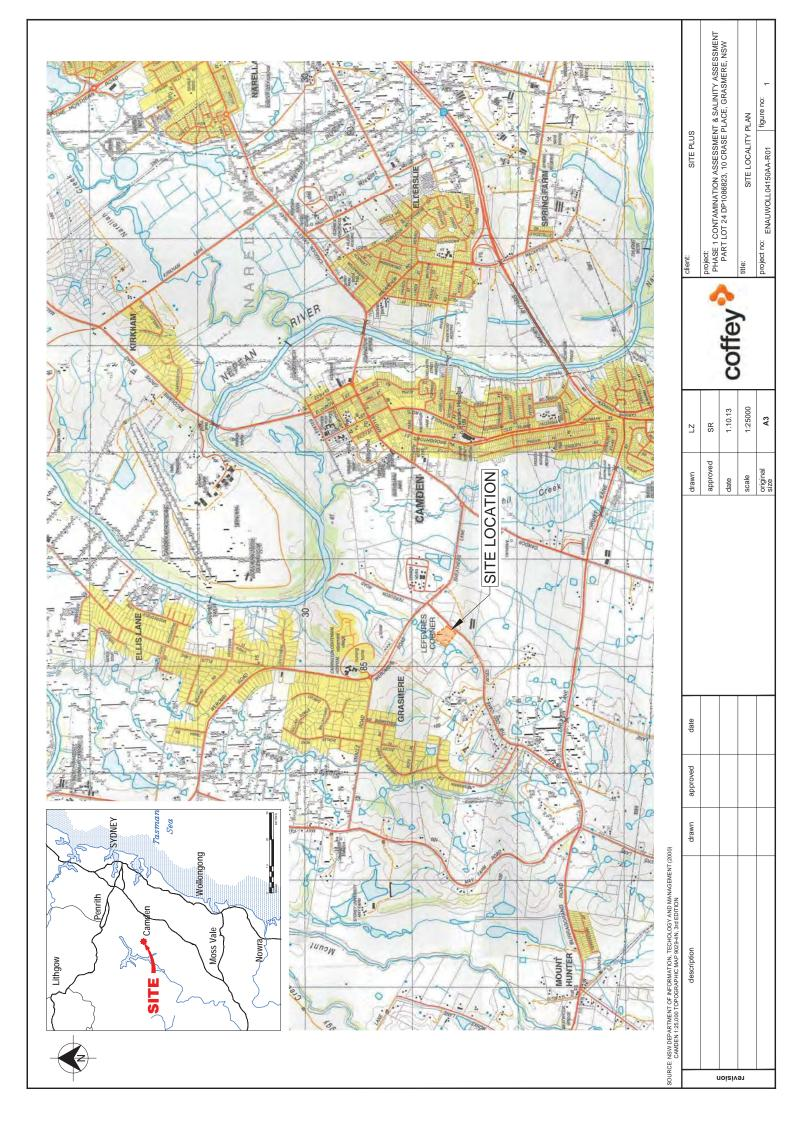
This report should be reproduced in full. No responsibility is accepted for use of any part of this report in any other context or for any other purpose or by third parties.

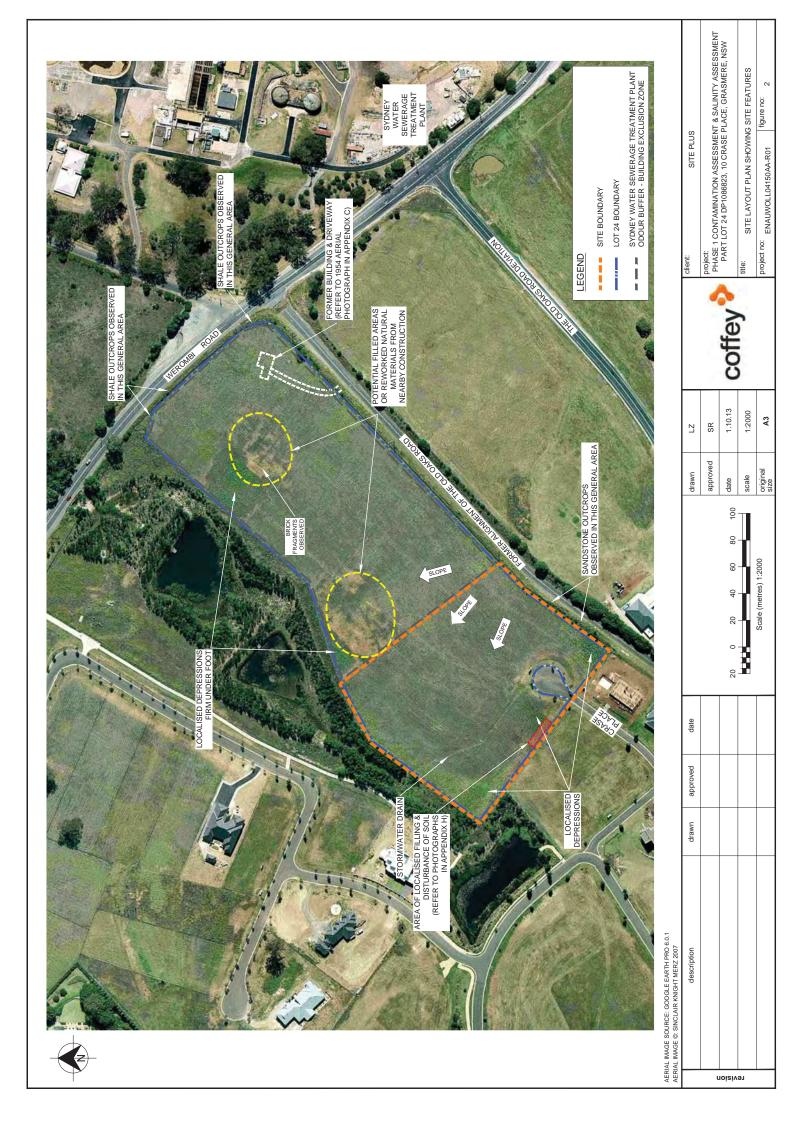
Responsibility

Environmental reporting relies on interpretation of factual information using professional judgement and opinion and has a level of uncertainty attached to it, which is much less exact than other design disciplines. This has often resulted in claims being lodged against consultants, which are unfounded. As noted earlier, the recommendations and findings set out in this report should only be regarded as interpretive and should not be taken as accurate and complete information about all environmental media at all depths and locations across the site.

Figures

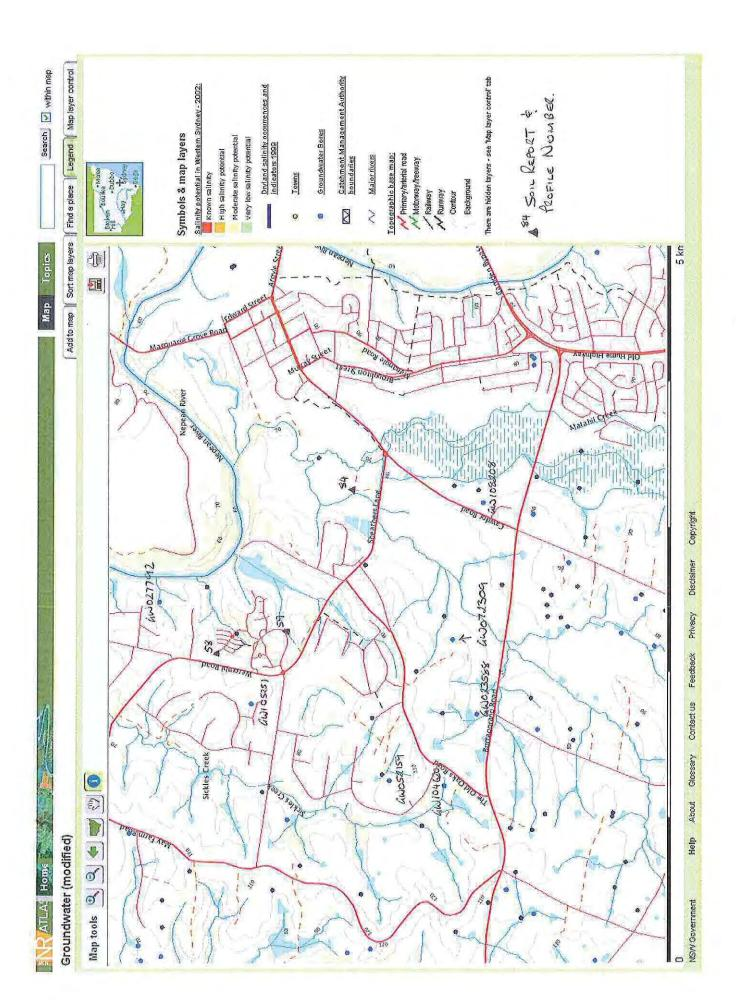
Phase 1 Contamination Assessment and Salinity Assessment Part Lot 24 DP1086823, 10 Crase Place, Grasmere, NSW





Appendix A Registered Groundwater Bore Search Results and SALIS Report

Phase 1 Contamination Assessment and Salinity Assessment Part Lot 24 DP1086823, 10 Crase Place, Grasmere, NSW



Groundwater Works Summary

For information on the meaning of fields please see <u>Glossary</u> Document Generated on Thursday, October 17, 2013

Print Report

Works Details Site Details Form A Licensed Construction Water Bearing Zones Drillers Log

Work Requested -- GW023588

Works Details (top)

GROUNDWATER NUMBER GW023588 **LIC-NUM** 10WA109654

AUTHORISED-PURPOSES STOCK

INTENDED-PURPOSES IRRIGATION

WORK-TYPE Bore open thru rock

WORK-STATUS (Unknown)
CONSTRUCTION-METHOD Cable Tool
OWNER-TYPE Private

COMMENCE-DATE

COMPLETION-DATE 1965-01-01 FINAL-DEPTH (metres) 91.40 DRILLED-DEPTH (metres) 91.40

CONTRACTOR-NAME

DRILLER-NAME

PROPERTY BOARDMAN

GWMA GW-ZONE STANDING-WATER-LEVEL

SALINITY YIELD

Site Details (top)

REGION 10 - SYDNEY SOUTH COAST **RIVER-BASIN** 212 - HAWKESBURY RIVER

AREA-DISTRICT

 CMA-MAP
 9029-4N

 GRID-ZONE
 56/1

 SCALE
 1:25,000

ELEVATION

 ELEVATION-SOURCE
 (Unknown)

 NORTHING
 6227676.00

 EASTING
 284629.00

 LATITUDE
 34 4' 10"

 LONGITUDE
 150 39' 58"

 GS-MAP
 0075C1

AMG-ZONE 56

COORD-SOURCE GD., ACC. MAP

REMARK

Form-A (top)

COUNTY CAMDEN
PARISH CAMDEN
PORTION-LOT-DP 12

Licensed (top)

COUNTY CAMDEN
PARISH CAMDEN
PORTION-LOT-DP 7 1078000

Construction (top)

Negative depths indicate Above Ground Level;H-Hole;P-Pipe;OD-Outside Diameter; ID-Inside Diameter;C-Cemented;SL-Slot Length;A-Aperture;GS-Grain Size;Q-Quantity

HOLE- NO	PIPE- NO	COMPONENT- CODE	COMPONENT- TYPE	DEPTH- FROM (metres)	DEPTH- TO (metres)	OD (mm)	ID (mm)	INTERVAL DE	TAIL
1	1	Casing	Threaded Steel	-0.60	71.60	127		(Un	known)

Water Bearing Zones (top)

FROM- DEPTH (metres)	TO- DEPTH (metres)	THICKNESS (metres)	ROCK-CAT- DESC	S- D- W-L L	YIELD	TEST- HOLE- DEPTH (metres)	DURATION	SALINITY
5.40	5.40	0.00	(Unknown)		0.00			(Unknown)
27.40	33.40	6.00	Fractured	3.60	1.26			V.Salty
86.50	86.50	0.00	Consolidated (natural flow)	- 0.60				invalid code

Drillers Log (top)

FROM	TO	THICKNESS	DESC	GEO-MATERIAL	COMMENT
0.00	5.48	5.48	Clay		
5.48	8.53	3.05	Clay Shale Water Supply		
8.53	70.10	61.57	Shale Water Supply		
70.10	91.44	21.34	Sandstone Water Supply		

Warning To Clients: This raw data has been supplied to the Department of Infrastructure, Planning and Natural Resources (DIPNR) by drillers, licensees and other sources. The DIPNR does not verify the accuracy of this data. The data is presented for use by you at your own risk. You should consider verifying this data before relying on it. Professional hydrogeological advice should be sought in interpreting and using this data.

Groundwater Works Summary

For information on the meaning of fields please see Glossary Document Generated on Thursday, October 17, 2013

Print Report

Works Details Site Details Form A Licensed Construction Water Bearing Zones Drillers Log

Work Requested -- GW072309

Works Details (top)

GROUNDWATER NUMBER GW072309

LIC-NUM

AUTHORISED-PURPOSES

INTENDED-PURPOSES FARMING STOCK

WORK-TYPE Bore

WORK-STATUS (Unknown) **CONSTRUCTION-METHOD** Rotary Air **OWNER-TYPE** Private

COMMENCE-DATE

COMPLETION-DATE 1994-07-15 FINAL-DEPTH (metres) 30.00 30.00

DRILLED-DEPTH (metres)

CONTRACTOR-NAME

DRILLER-NAME

PROPERTY

GWMA

GW-ZONE

STANDING-WATER-LEVEL

SALINITY

YIELD

Site Details (top)

REGION 10 - SYDNEY SOUTH COAST **RIVER-BASIN** 212 - HAWKESBURY RIVER

AREA-DISTRICT

CMA-MAP 9029-4N **GRID-ZONE** 56/1 **SCALE** 1:25,000

ELEVATION

ELEVATION-SOURCE

NORTHING 6227902.00 **EASTING** 285170.00 **LATITUDE** 34 4' 3" LONGITUDE 150 40' 19"

GS-MAP

AMG-ZONE 56
COORD-SOURCE
REMARK

Form-A (top)

COUNTY CAMDEN
PARISH CAMDEN

PORTION-LOT-DP LPT19 DP975392

Licensed (top)

no details

Water Bearing Zones (top)

no details

Drillers Log (top)

FROM	TO	THICKNESS	DESC	GEO-MATERIAL	COMMENT
0.00	1.00	1.00	Soil & Clay		
1.00	10.00	9.00	Brown Shale		
10.00	30.00	20.00	Blue Shale		

Warning To Clients: This raw data has been supplied to the Department of Infrastructure, Planning and Natural Resources (DIPNR) by drillers, licensees and other sources. The DIPNR does not verify the accuracy of this data. The data is presented for use by you at your own risk. You should consider verifying this data before relying on it. Professional hydrogeological advice should be sought in interpreting and using this data.

Groundwater Works Summary

For information on the meaning of fields please see <u>Glossary</u> Document Generated on Thursday, October 17, 2013

Print Report

Works Details Site Details Form A Licensed Construction Water Bearing Zones Drillers Log

Work Requested -- GW105251

Works Details (top)

GROUNDWATER NUMBER GW105251 **LIC-NUM** 10WA111036

AUTHORISED-PURPOSES DOMESTIC STOCK **INTENDED-PURPOSES** DOMESTIC STOCK

WORK-TYPE Bore

WORK-STATUS Supply Obtained

CONSTRUCTION-METHOD Rotary **OWNER-TYPE** Private

COMMENCE-DATE

COMPLETION-DATE 2003-10-03 FINAL-DEPTH (metres) 162.00 DRILLED-DEPTH (metres) 162.00

CONTRACTOR-NAME

DRILLER-NAME

PROPERTY ROMEO

GWMA - GW-ZONE - 40.00 SALINITY 1260.00 YIELD - 0.30

Site Details (top)

REGION 10 - SYDNEY SOUTH COAST **RIVER-BASIN** 212 - HAWKESBURY RIVER

AREA-DISTRICT

 CMA-MAP
 9029-4N

 GRID-ZONE
 56/1

 SCALE
 1:25,000

ELEVATION

 ELEVATION-SOURCE
 (Unknown)

 NORTHING
 6229667.00

 EASTING
 284660.00

 LATITUDE
 34 3' 6"

 LONGITUDE
 150 40' 1"

GS-MAP

AMG-ZONE 56
COORD-SOURCE
REMARK

Form-A (top)

COUNTY CAMDEN
PARISH CAMDEN
PORTION-LOT-DP 116 854483

Licensed (top)

COUNTY CAMDEN
PARISH CAMDEN
PORTION-LOT-DP 116 854483

Construction (top)

Negative depths indicate Above Ground Level;H-Hole;P-Pipe;OD-Outside Diameter; ID-Inside Diameter;C-Cemented;SL-Slot Length;A-Aperture;GS-Grain Size;Q-Quantity

HOLE- NO	PIPE- NO	COMPONENT- CODE	COMPONENT- TYPE	DEPTH- FROM (metres)	DEPTH- TO (metres)	OD (mm)	ID (mm)	INTERVAL	DETAIL
1		Hole	Hole	0.00	5.50	208			Rotary Air
1		Hole	Hole	5.50	162.00	158			Down Hole Hammer
1	1	Casing	Steel	-0.50	5.50	168.3	158.7		C:1-5.5m; Driven into Hole
1	1	Casing	PVC Class 9	-0.50	71.50	140			Screwed and Glued; Suspended in Clamps

Water Bearing Zones (top)

FROM- DEPTH (metres)	TO- DEPTH (metres)	THICKNESS (metres)	ROCK- CAT- DESC	S-W- L	D- D- L	YIELD	TEST- HOLE- DEPTH (metres)	DURATION	SALINITY
28.00	30.00	2.00				0.05	36.00	0.25	3200.00
86.00	89.00	3.00				0.20	90.00	0.25	960.00
109.00	110.50	1.50				0.30	114.00	0.25	940.00
122.00	124.00	2.00		40.00		0.30	162.00	0.25	1260.00

Drillers Log (top)

FROM	ТО	THICKNESS	DESC	GEO-MATERIAL COMMENT
0.00	3.00	3.00	CLAY STIFF	
3.00	5.00	2.00	CLAY SILTY WET	
5.00	65.00	60.00	SHALE HARD	

65.00	70.00	5.00	SANDSTONE GREY
70.00	72.00	2.00	SHALE
72.00	86.00	14.00	SANDSTONE GREY
86.00	89.00	3.00	SANDSTONE FINE QUARTZ
89.00	109.00	20.00	SANDSTONE GREY
109.00	110.50	1.50	SANDSTONE QUARTZ
110.50	114.50	4.00	SANDSTONE GREY
114.50	117.00	2.50	SHALE
117.00	122.00	5.00	SANDSTONE GREY
122.00	124.00	2.00	SANDSTONE QUARTZ
124.00	130.00	6.00	SANDSTONE GREY
130.00	131.00	1.00	SANDSTONE FRACTURED QUARTZ
131.00	139.00	8.00	SANDSTONE GREY
139.00	140.00	1.00	SANDSTONE QUARTZ
140.00	151.00	11.00	SANDSTONE GREY
151.00	162.00	11.00	SHALE

Warning To Clients: This raw data has been supplied to the Department of Infrastructure, Planning and Natural Resources (DIPNR) by drillers, licensees and other sources. The DIPNR does not verify the accuracy of this data. The data is presented for use by you at your own risk. You should consider verifying this data before relying on it. Professional hydrogeological advice should be sought in interpreting and using this data.



LOCATION: Grasmere nr Carrington Centennial Hospital

SURVEY: Wollongong II NHT (1004364)

PROFILE: 58

PROFILE MAP DETAILS:

1:100,000 Mapsheet: WOLLONGONG (9029) Scale of other

Mapping:

MGA Easting: 285018 MGA Northing: 6230010

SITE DETAILS:

Described by: Andrew Macleod Profile Date: January 29, 2003

Nature of Exposure: batter Photo Taken:

No of Layers: 2

SOIL AND MAP CODES:

Geology Map Code: Rwb Soil Map Code: bt

Aust. Soil Kurosol, Brown, Natric, Haplic, Haplic,

Classification: All required data available

Great Soil Group: Soloth (Solod) Northcote

PPF:

Soil Taxonomy: Atlas

(Northcote)

Code:

Atlas (A&M) Code:

TOPOGRAPHY:

Slope: 3%, ?

Elevation: 90 m Aspect: west

LANDFORM:

Site Morphology: upper slope Site Process: 90 m

Slope Morphology: waxing Local Relief: very low (9-30 m)

Landform Pattern: Landform hillcrest

Element:

Microrelief

Pos in LF Element: Plan Curvature:

LITHOLOGY:

Solum PM: Shale Substrate: Shale m

Rock Outcrop: nil Outcrop Same

As:

10/18/13

Substrate Strength: moderately strong

Weathering &

highly weathered rock m

Alteration:
Discontinuities:
Fragment Amount:

VEGETATION:

Vegetation woodland grass u'storey

Community:

Growth Form(s): tree, shrub, tussock grass

Crown Separation

Ratio:

Upper Stratum

Height:

Species: Dendrobium aemulum (ironbark orchid)

SITE CONDITION:

Ground Cover %: 99 Site extensive clearing

Disturbance:

Current Condition(s): firm Expected Dry hardsetting

Condition:

LAND USE:

Site: volun./native pasture General Area: urban,volun./native

pasture, improved pasture

HYDROLOGY:

Presence of Free none Free Water

Water: Depth:

Run-on: low Run-off: low

Permeability: slowly permeable Profile imperfectly drained

Drainage:

Free Water pH: Free Water

Salinity:

EROSION: none

EROSION HAZARD: moderate

SALINITY: no salting evident

FIELD NOTES: Soil underlain by highly weathered and broken-up shale fragments (C horizon) -

greyish coloured Bringelly shale.

PROFILE ADDENDUM:

SOIL

DESCRIPTION:

LAYER 0 horizon
Depth: 00.00 - 00.00

COARSE FRAGMENTS:

10/18/13 Soil Technical Report

Type: not evident Amount: Distribution: Orientation: Weathering:

Shape:

Size:

Type: not evident Amount: Distribution: Orientation: Weathering:

Shape:

Size:

LAYER 1 A1 horizon 00.00 - 00.25 Depth:

TEXTURE: medium clay loam

COLOUR:

Moist: strong brown (bright brown) (7.5YR 5/6)

Dry:

FIELD CHEMICAL TESTS:

pH: 5 (Raupach)

STRUCTURE:

Grade of Pedality: rough-faced moderate pedality Fabric:

peds

Dominant Peds: 10 - 20 mm, polyhedral

Subdominant Peds: 5 - 10 mm, sub-

angular blocky

Artificial Aggregates:

COARSE FRAGMENTS:

Type: Distribution: Orientation: Weathering: not evident Amount:

Shape:

Size:

not evident Amount: Distribution: Orientation: Weathering: Type:

Shape:

Size:

ROOTS:

<1 mm size: few (1-2-5 mm >5 mm few (1-1-2 mm

10/10x10cm) 10/10x10cm) size: size: size:

CRACKS AND MACROPORES:

Cracks

<5 mm width: 5-10 mm evident 10-20 mm 20-50 mm >50 mm evident

> width: width: width: width:

Macropores

<1 mm size: 1-2 mm 2-5 mm >5 mm

size: size: size:

CONSISTENCE:

Degree of Plasticity: Stickiness: moderately

sticky

Texture Modifier: increase < 2 moderately Disruptive

Grades strong force Test:

Shearing Test: crumbly Toughness: **SOIL WATER** dry

STATUS:

10/18/13

ERODIBILITY TESTS:

Crumb Test: no change Bolus Field

Formation: Dilatency:

SOIL ERODIBILTY: low

SAMPLE TAKEN: bulked

BOUNDARY:

Distinctiveness: abrupt (5-20 mm) Shape: smooth

LAYER 2 B2 horizon
Depth: 00.25 - 00.55

TEXTURE: medium clay

COLOUR:

Moist: yellowish brown (dull yellowish brown) (10YR

5/4)

Dry:

FIELD CHEMICAL TESTS:

pH: 5.5 (Raupach)

STRUCTURE:

Grade of Pedality: strong pedality Fabric: rough-faced

peds

Dominant Peds: 5 - 10 mm, polyhedral

Subdominant Peds: 2 - 5 mm, sub-

angular blocky

Artificial Aggregates:

COARSE FRAGMENTS:

Type: not evident Amount: Distribution: Orientation: Weathering:

Shape:

Size:

Type: not evident Amount: Distribution: Orientation: Weathering:

Shape: Size:

CONSISTENCE:

Degree of Plasticity: Stickiness: very sticky
Texture Modifier: increase < 2 Disruptive moderately

Grades Test: strong force

Shearing Test: crumbly Toughness:

SOIL WATER dry

STATUS:

ERODIBILITY TESTS:

Crumb Test: aggregates Bolus Field

10/18/13 Soil Technical Report

> disperse Formation: Dilatency:

SOIL ERODIBILTY: moderate

SAMPLE TAKEN: disturbed

LAYER NOTES: Most likely sodic. Some silt. Minor dispersion,

but doesn't slake.

BOUNDARY:

Sample No:

Test Results:

Depth:

Distinctiveness: clear (20-50 mm) Shape: smooth

LAYER 99 horizon Depth: 00.68 -

LABORATORY TESTS:

N504.99 [Oven-dry moisture content]:	4.0
N518.99 [Volume expansion]:	7
N517.99_CL [PSA clay - SDS]:	34
N517.99_SI [PSA silt - SDS]:	19
N517.99_FS [PSA fine sand - SDS]:	14
N517.99_CS [PSA coarse sand - SDS]:	2
N517.99_GR [PSA gravel - SDS]:	31
N514.99 [Dispersion percentage]:	25
N513.98 [Emerson aggregate test SCS method]:	3(1)
N550.01 [USCS - lab]:	CL
N504.02_FC [Field Capacity, SWC pressure plate]:	30.3
N504.02_PWP [Permanent Wilt Point, SWC pressure plate]:	14.9
N515.99 [Wind erodible aggregate percentage]:	23
N505.99 [Water repellence field method]:	1

99

00.00 - 00.00 m

0.06

N3A1 [EC of 1:5 soil/water extract]: N4A1 [pH of 1:5 soil/water suspension]: 5.3 N4B1 [pH of 1:5 soil/0.01M CaCl2 extract - direct, no stir]: 4.3 N15F1 CEC [CEC by 0.01M silver-thiourea (AgTU)+, no pret.]: 20.9 N15F1 CA [Exchangeable Ca - 0.01M (AgTU)+, no pretreatment]: 3.6 N15F1_MG [Exchangeable Mg - 0.01M (AgTU)+, no pretreatment]: 6.2 N15F1 NA [Exchangeable Na - 0.01M (AgTU)+, no pretreatment]: 0.7 N15F1 K [Exchangeable K - 0.01M (AgTU)+, no pretreatment]: 1.3

N15F1_AL [Exch. bases (AI+), 0.01M (AgTU)+, no pretreat.]: 4.3 N6A1 [Organic carbon - Walkley & Black]: 0.78

N9E1 [Fluoride-extractable P (Bray 1-P) - manual colour]: 2 599 N9I1 [Phosphate sorption index]:

Sample No: 100

00.25 - 00.25 m Depth:

Test Results:

N504.99 [Oven-dry moisture content]: 3.6 N518.99 [Volume expansion]: 5

N518.01 [Linear shrinkage]: N517.99_CL [PSA clay - SDS]: N517.99_SI [PSA silt - SDS]: N517.99_FS [PSA fine sand - SDS]: N517.99_CS [PSA coarse sand - SDS]: N517.99_GR [PSA gravel - SDS]: N517.99_GR [PSA gravel - SDS]: N514.99 [Dispersion percentage]: N513.98 [Emerson aggregate test SCS method]: N550.01 [USCS - lab]: N504.02_FC [Field Capacity, SWC pressure plate]: N504.02_PWP [Permanent Wilt Point, SWC pressure plate]: N515.99 [Wind erodible aggregate percentage]: N505.99 [Water repellence field method]: N3A1 [EC of 1:5 soil/water extract]: N4A1 [pH of 1:5 soil/water suspension]: N4B1 [pH of 1:5 soil/water suspension]: N15F1_CEC [CEC by 0.01M silver-thiourea (AgTU)+, no pretreatment]: N15F1_MG [Exchangeable Mg - 0.01M (AgTU)+, no pretreatment]: N15F1_NA [Exchangeable K - 0.01M (AgTU)+, no pretreatment]: N15F1_K [Exchangeable K - 0.01M (AgTU)+, no pretreatment]:	11.0 32 28 16 2 22 63 2(2) CL 32.4 15.1 3 2 0.08 5.7 4.2 20.4 7.6 2.0 1.7
N15F1_NA [Exchangeable Na - 0.01M (AgTU)+, no pretreatment]:	2.0
N15F1_K [Exchangeable K - 0.01M (AgT0)+, no pretreatment]. N15F1_AL [Exch. bases (Al+), 0.01M (AgTU)+, no pretreat.]: N6A1 [Organic carbon - Walkley & Black]: N9E1 [Fluoride-extractable P (Bray 1-P) - manual colour]: N9I1 [Phosphate sorption index]:	2.0 0.60 1 367

For information on laboratory test data and units of measure, please see the SPADE Help page

SALIS Soil Technical Report

To contact us email:soils@dnr.nsw.gov.au
© NSW Department of Environment and Climate Change

Fri Oct 18 16:01:47 EST 2013



LOCATION: Werombi Rd - Lefevres Corner

SURVEY: Wollongong II NHT (1004364)

PROFILE: 59

PROFILE MAP DETAILS:

1:100,000 Mapsheet: WOLLONGONG (9029) Scale of other

Mapping:

MGA Easting: 285202 MGA Northing: 6229384

SITE DETAILS:

Described by: Andrew Macleod Profile Date: January 29, 2003

Nature of Exposure: batter Photo Taken:

No of Layers: 2

SOIL AND MAP CODES:

Geology Map Code: Rwb Soil Map luz

Code:

Aust. Soil Chromosol, Red, Mesotrophic, Haplic,

Classification: Haplic, All required data available

Great Soil Group: Red Podzolic Soil Northcote

PPF: Atlas (Northcote)

Code:

Atlas (A&M) Code:

Soil Taxonomy:

TOPOGRAPHY:

Slope: 13%, measured

Elevation: 85 m Aspect: south east

LANDFORM:

Site Morphology: upper slope Site Process: 85 m

Slope Morphology: waxing Local Relief: low (30-90 m)

Landform Pattern: Landform hillslope

Element:

Pos in LF Element: Plan Curvature:

LITHOLOGY:

Microrelief

Solum PM: shale Substrate: shale m

Rock Outcrop: nil Outcrop Same

As:

Substrate Strength: moderately strong
Weathering & highly weathered rock m

Alteration:

Discontinuities:

10/18/13

Fragment Amount:

VEGETATION:

Vegetation woodland grass u'storey

Community:

Growth Form(s): tree,shrub,tussock grass

Crown Separation

Ratio:

Upper Stratum

Height:

Species: Eucalyptus crebra (narrow-leaved ironbark)
Species: Eucalyptus moluccana (coastal grey box)

SITE CONDITION:

Ground Cover %: 99 Site extensive clearing

Disturbance:

Current Condition(s): firm Expected Dry hardsetting

Condition:

LAND USE:

Site: General Area: volun./native

pasture, improved

pasture

HYDROLOGY:

Presence of Free none Free Water

Water: Depth:

Run-on: Iow Run-off: moderate

Permeability: slowly permeable Profile mod. well drained

Drainage:

Free Water pH: Free Water

Salinity:

EROSION: none

EROSION HAZARD: moderate

SALINITY: no salting evident

FIELD NOTES: ? Might be salty? Shale/sandstone mix. Abundant round ironstone segregations.

PROFILE ADDENDUM:

SOIL

DESCRIPTION:

LAYER 1 A1 horizon
Depth: 00.00 - 00.35

TEXTURE: medium silty clay loam

COLOUR:

Moist: reddish brown (dull reddish brown)

(5YR 4/4)

Dry:

EIEI D CHEMICAI TESTS.

10/18/13

FIELD CHEWIICAL 1E313. 6 (Raupach) pH:

STRUCTURE:

rough-faced Grade of weak Fabric: Pedality: peds

pedality **Dominant** 2 - 5 mm, polyhedral

Peds:

Subdominant 5 - 10 mm

Peds: Artificial Aggregates:

ROOTS:

1-2 mm 2-5 mm >5 mm <1 mm size: common none (10size: size: size:

25/10x10cm)

CRACKS AND MACROPORES:

Cracks

<5 mm width: evident 5-10 mm evident 10-20 mm 20-50 mm >50 mm width: width: width:

width:

Macropores

<1 mm size: 1-2 mm 2-5 mm >5 mm

size: size: size:

CONSISTENCE:

Degree of Stickiness: moderately Plasticity: sticky Texture increase < 2 Disruptive very firm Modifier: Grades Test: force

Shearing Test: crumbly Toughness:

SOIL WATER dry

STATUS:

ERODIBILITY TESTS:

Crumb Test: no change **Bolus** Field

> Formation: Dilatency:

SOIL low **ERODIBILTY:**

SAMPLE bulked

TAKEN:

BOUNDARY:

Distinctiveness: clear (20-50 Shape: smooth

mm)

LAYER 2 B2 horizon 00.35 - 00.70 Depth:

TEXTURE: medium heavy clay

COLOUR:

Moist: reddish brown (dull reddish brown)

(2.5YR 4/4)

Dry:

FIELD CHEMICAL TESTS:

pH: 5.5

(Raupach)

STRUCTURE:

Grade of strong Fabric: rough-faced Pedality: pedality peds

Dominant 10 - 20 mm, sub-angular blocky

Peds:

Subdominant 20 - 50 mm

Peds: Artificial Aggregates:

COARSE FRAGMENTS:

Type: ironstone Amount: common Distribution: dispersed Orientation: reoriented Weathering: strongly

weathered

Shape: rounded, sub-rounded

Size: fine gravel (2-6 mm), gravel (6-20 mm)

ROOTS:

<1 mm size: none 1-2 mm few (1- 2-5 mm >5 mm

(10-20%)

size: 10/10x10cm) size: size:

CRACKS AND MACROPORES:

Cracks

<5 mm width: evident 5-10 mm evident 10-20 mm 20-50 mm >50 mm

width: width: width: width:

Macropores

<1 mm size: 1-2 mm 2-5 mm >5 mm

size: size: size:

CONSISTENCE:

Degree of Stickiness: very sticky

Plasticity:

Texture increase < 2 Disruptive moderately Modifier: Grades Test: strong force

Shearing Test: crumbly Toughness:

SOIL WATER dry

STATUS:

ERODIBILITY TESTS:

Crumb Test: aggregates Bolus Field

slake Formation: Dilatency:

SOIL moderate

ERODIBILTY:

SAMPLE disturbed

TAKEN:

LAYER Fairly abundant iron segregations. -

NOTES: very rounded iron nodules.

BOUNDARY:

Distinctiveness: clear (20-50 Shape: smooth

mm)

spade.dnr.nsw.gov.au/SoilTechnical.jsp?p_profile_id=70672

LAYER 99 horizon Depth: 00.90 -

LABORATORY TESTS:

.....,

LABORATORY 1ESTS:	
Sample No:	101
Depth:	00.00 - 00.00 m
Test Results:	
N504.99 [Oven-dry moisture content]:	3.2
N518.99 [Volume expansion]:	13
N517.99 CL [PSA clay - SDS]:	35
N517.99 SI [PSA silt - SDS]:	20
N517.99 FS [PSA fine sand - SDS]:	39
N517.99 CS [PSA coarse sand - SDS]:	5
N517.99_GR [PSA gravel - SDS]:	1
N514.99 [Dispersion percentage]:	12
N513.98 [Emerson aggregate test SCS method]:	5
N550.01 [USCS - lab]:	ML
N504.02_FC [Field Capacity, SWC pressure plate]:	29.4
N504.02 PWP [Permanent Wilt Point, SWC pressure plate]:	11.7
	31
N515.99 [Wind erodible aggregate percentage]:	1
N505.99 [Water repellence field method]:	
N3A1 [EC of 1:5 soil/water extract]:	0.05
N4A1 [pH of 1:5 soil/water suspension]:	6.5
N4B1 [pH of 1:5 soil/0.01M CaCl2 extract - direct, no stir]:	5.7
N15F1_CEC [CEC by 0.01M silver-thiourea (AgTU)+, no pret.]:	13.2
N15F1_CA [Exchangeable Ca - 0.01M (AgTU)+, no pretreatment]:	4.1
N15F1_MG [Exchangeable Mg - 0.01M (AgTU)+, no pretreatment]:	4.8
N15F1_NA [Exchangeable Na - 0.01M (AgTU)+, no pretreatment]:	0.3
N15F1_K [Exchangeable K - 0.01M (AgTU)+, no pretreatment]:	0.9
N15F1_AL [Exch. bases (AI+), 0.01M (AgTU)+, no pretreat.]:	0.5
N6A1 [Organic carbon - Walkley & Black]:	0.75
N9E1 [Fluoride-extractable P (Bray 1-P) - manual colour]:	1
N9I1 [Phosphate sorption index]:	455
Sample No:	102
Depth:	00.35 - 00.35 m
Test Results:	
rest resurts.	
NEO4 00 [Over dry mainture content]:	2.6
N504.99 [Oven-dry moisture content]:	3.6
N518.99 [Volume expansion]:	15
N517.99_CL [PSA clay - SDS]:	40
N517.99_SI [PSA silt - SDS]:	24
N517.99_FS [PSA fine sand - SDS]:	27
N517.99_CS [PSA coarse sand - SDS]:	6
N517.99_GR [PSA gravel - SDS]:	3
N516.01_CL [Non-dispersed PSA clay]:	7
N516.01_SI [Non-dispersed PSA silt]:	46
N516.01_FS [Non-dispersed PSA fine sand]:	31
N516.01_CS [Non-dispersed PSA coarse sand]:	13
N516.01_GR [Non-dispersed PSA gravel]:	3
N514.99 [Dispersion percentage]:	10
N513.98 [Emerson aggregate test SCS method]:	5
N550.01 [USCS - lab]:	CL
N504.02_FC [Field Capacity, SWC pressure plate]:	29.3
pade.dnr.nsw.gov.au/SoilTechnical.jsp?p_profile_id=70672	40.7

10/18/13	Soil Technical Report	
N504.02_PVVP [Permanent vviit Point, SVVC pressure	ріатеј:	13.7
N515.99 [Wind erodible aggregate percentage]:		14
N505.99 [Water repellence field method]:	;	2
N3A1 [EC of 1:5 soil/water extract]:	(0.04
N4A1 [pH of 1:5 soil/water suspension]:	(6.1
N4B1 [pH of 1:5 soil/0.01M CaCl2 extract - direct, no s	tir]:	5.2
N15F1_CEC [CEC by 0.01M silver-thiourea (AgTU)+, new	o pret.]:	16.4
N15F1_CA [Exchangeable Ca - 0.01M (AgTU)+, no pre	etreatment]:	2.4
N15F1_MG [Exchangeable Mg - 0.01M (AgTU)+, no pr	etreatment]:	5.9
N15F1_NA [Exchangeable Na - 0.01M (AgTU)+, no pre	etreatment]:	0.5
N15F1_K [Exchangeable K - 0.01M (AgTU)+, no pretre	eatment]:	0.6
N15F1_AL [Exch. bases (AI+), 0.01M (AgTU)+, no pref	treat.]:	0.2
N6A1 [Organic carbon - Walkley & Black]:	(0.21
N9E1 [Fluoride-extractable P (Bray 1-P) - manual colou	ur]:	2
N9I1 [Phosphate sorption index]:		592

For information on laboratory test data and units of measure, please see the SPADE Help page

SALIS Soil Technical Report

To contact us email:soils@dnr.nsw.gov.au © NSW Department of Environment and Climate Change

Fri Oct 18 15:53:42 EST 2013



LOCATION: Sheathers Lane, near Matahil Ck

SURVEY: Wollongong II NHT (1004364)

PROFILE: 84

PROFILE MAP DETAILS:

1:100,000 Mapsheet: WOLLONGONG (9029) Scale of other

Mapping:

MGA Easting: 286257 MGA Northing: 6228779

SITE DETAILS:

Described by: Andrew Macleod Profile Date: February 11, 2003

Nature of Exposure: auger Photo Taken:

No of Layers: 3

SOIL AND MAP CODES:

Geology Map Code: Qal Soil Map scy

Code:

Aust. Soil Sodosol, Grey, Mesonatric, Eutrophic, Classification: Eutrophic, Sufficient data available

Great Soil Group: Gleyed Podzolic Soil Northcote

PPF:

Soil Taxonomy: Atlas (Northcote)

Code:

Atlas (A&M) Code:

TOPOGRAPHY:

Slope: 1%, measured

Elevation: 65 m Aspect:

LANDFORM:

Site Morphology: flat Site Process: 65 m

Slope Morphology: Local Relief: extremely low (< 9m)

Landform Pattern: Landform plain

Element:

Microrelief

Pos in LF Element: Plan

Curvature:

LITHOLOGY:

Solum PM: alluvium Substrate: alluvium m

Rock Outcrop: nil Outcrop Same

As:

Substrate Strength: Weathering & m

Alteration:
Discontinuities:
Fragment Amount:

VEGETATION:

Vegetation unknown

Community:

Growth Form(s): tree,tussock grass,sod grass

Crown Separation

Ratio:

Upper Stratum

Height:

Species: Casuarina sp.

SITE CONDITION:

Ground Cover %: 99 Site extensive clearing

Disturbance: Expected Dry

Current Condition(s): firm

Condition:

LAND USE:

Site: General Area: volun./native

pasture, improved

pasture

HYDROLOGY:

Presence of Free none Free Water Water: Depth:

Run-on: low Run-off: none

Permeability: moderately permeable Profile well drained

Drainage:

Free Water pH: Free Water

Salinity:

EROSION: none

EROSION HAZARD: slight

SALINITY: salting evident

FIELD NOTES: Almost completely cleared for pasture. Floodplain of Matahil Ck. Diagram, site, 20m

from channel. Heavy grey/gleyed clay at water table depth. (-50cm)

PROFILE ADDENDUM:

SOIL

DESCRIPTION:

LAYER 0 horizon
Depth: 00.00 - 00.00

COARSE FRAGMENTS:

not evident Amount: Distribution: Orientation: Weathering: Type: none

Shape:

Size:

Type: not evident Amount: none Distribution: Orientation: Weathering:

Shape:

Size:

LAYER 1 A1 horizon Depth: 00.00 - 00.25

TEXTURE: fine medium clay loam sandy

COLOUR:

Moist: dark greyish brown (greyish yellow brown)

(10YR 4/2)

Dry:

FIELD CHEMICAL TESTS:

pH: 6 (Raupach)

STRUCTURE:

Grade of Pedality: massive Fabric: earthy

Dominant Peds: 2 - 5 mm, granular

Subdominant Peds: < 2 mm

Artificial Aggregates:

COARSE FRAGMENTS:

not evident Type: Amount: none Distribution: Orientation: Weathering:

Shape:

Size:

Type: Distribution: Orientation: Weathering: not evident Amount: none

Shape: Size:

ROOTS:

1-2 mm 2-5 mm >5 mm <1 mm size: common (10none size:

25/10x10cm) size: size:

CONSISTENCE:

Degree of Plasticity: slightly sticky Stickiness: Texture Modifier: Disruptive very weak force no change

Test:

Shearing Test: Toughness: crumbly

SOIL WATER moderately moist

STATUS:

ERODIBILITY TESTS:

Crumb Test: Bolus Field no change

Formation: Dilatency: **SOIL ERODIBILTY:** low

SAMPLE TAKEN: bulked

BOUNDARY:

Distinctiveness: abrupt (5-20 mm) Shape: irregular

LAYER 2 B1 horizon 00.25 - 00.45 Depth:

TEXTURE: light clay

COLOUR:

Moist: very dark greyish brown (brownish black) (10YR

3/2)

Dry:

FIELD CHEMICAL TESTS:

6 (Raupach) pH:

STRUCTURE:

Grade of Pedality: weak pedality Fabric: rough-faced

peds

Dominant Peds: 2 - 5 mm, polyhedral Subdominant Peds: < 2 mm,granular

Artificial Aggregates:

COARSE FRAGMENTS:

Type: Amount: Distribution: Orientation: Weathering: not evident none

Shape:

Size:

Type: not evident Amount: none Distribution: Orientation: Weathering:

Shape: Size:

ROOTS:

<1 mm size: few (1-1-2 mm 2-5 mm >5 mm none size:

10/10x10cm) size: size:

CONSISTENCE:

Degree of Plasticity: Stickiness: moderately

sticky

moderately **Texture Modifier:** no change Disruptive

> weak force Test:

Shearing Test: crumbly Toughness:

SOIL WATER moderately moist

STATUS:

ERODIBILITY TESTS:

Crumb Test: no change Bolus Field

> Formation: Dilatency:

SOIL ERODIBILTY: low

SAMPLE TAKEN: disturbed

BOUNDARY:

Distinctiveness: clear (20-50 mm) Shape: smooth

LAYER 3 B2 horizon
Depth: 00.45 - 00.90

TEXTURE: heavy clay

COLOUR:

Moist: dark grey (brownish grey) (10YR 4/1)

Dry:

FIELD CHEMICAL TESTS:

pH: 9 (Raupach)

STRUCTURE:

Grade of Pedality: strong pedality Fabric: smooth-faced

peds

Dominant Peds: 20 - 50 mm, sub-angular blocky

Subdominant Peds: 10 - 20 mm

Artificial Aggregates:

COARSE FRAGMENTS:

Type: not evident Amount: none Distribution: Orientation: Weathering:

Shape:

Size:

Type: not evident Amount: none Distribution: Orientation: Weathering:

Shape: Size:

ROOTS:

<1 mm size: none 1-2 mm none 2-5 mm >5 mm size: size: size:

CONSISTENCE:

Degree of Plasticity: Stickiness: moderately

sticky

Texture Modifier: no change Disruptive moderately

Test: strong force

Shearing Test: plastic Toughness:

SOIL WATER moderately moist

STATUS:

ERODIBILITY TESTS:

Crumb Test: aggregates slake Bolus Field

Formation: Dilatency:

SOIL ERODIBILTY: high

SAMPLE TAKEN: disturbed

LAYER NOTES: Very likely saline. Greyish, moist. Not mottled

BOUNDARY:

Distinctiveness: abrupt (5-20 mm) Shape: irregular

LAYER 99 horizon

Depth: -

LABORATORY TESTS:	
Sample No:	151
Depth:	00.00 - 00.00 m
Test Results:	
N504.99 [Oven-dry moisture content]:	4.6
N518.99 [Volume expansion]:	18
N517.99_CL [PSA clay - SDS]:	26
N517.99_SI [PSA silt - SDS]:	35
N517.99_FS [PSA fine sand - SDS]:	34
N517.99_CS [PSA coarse sand - SDS]:	2
N517.99_GR [PSA gravel - SDS]:	3
N514.99 [Dispersion percentage]:	22
N513.98 [Emerson aggregate test SCS method]:	3(1)
N550.01 [USCS - lab]:	CL
N504.02_FC [Field Capacity, SWC pressure plate]:	38.6
N504.02_PWP [Permanent Wilt Point, SWC pressure plate]:	16.3
N515.99 [Wind erodible aggregate percentage]:	25
N505.99 [Water repellence field method]:	0
N3A1 [EC of 1:5 soil/water extract]:	0.11
N4A1 [pH of 1:5 soil/water suspension]:	6.7
N4B1 [pH of 1:5 soil/0.01M CaCl2 extract - direct, no stir]:	5.7
N15F1 CEC [CEC by 0.01M silver-thiourea (AgTU)+, no pret.]:	24.1
N15F1_CA [Exchangeable Ca - 0.01M (AgTU)+, no pretreatment]:	11.1
N15F1 MG [Exchangeable Mg - 0.01M (AgTU)+, no pretreatment]:	7.4
N15F1 NA [Exchangeable Na - 0.01M (AgTU)+, no pretreatment]:	0.5
N15F1_K [Exchangeable K - 0.01M (AgTU)+, no pretreatment]:	0.9
N15F1 AL [Exch. bases (Al+), 0.01M (AgTU)+, no pretreat.]:	0.0
N6A1 [Organic carbon - Walkley & Black]:	2.52
N9E1 [Fluoride-extractable P (Bray 1-P) - manual colour]:	2
N9I1 [Phosphate sorption index]:	265
Sample No:	152
Depth:	00.25 - 00.25 m
Test Results:	00120 00120 111
N504.99 [Oven-dry moisture content]:	5.1
N518.99 [Volume expansion]:	8
N517.99_CL [PSA clay - SDS]:	29
N517.99_SI [PSA silt - SDS]:	35
N517.99_FS [PSA fine sand - SDS]:	19
N517.99_CS [PSA coarse sand - SDS]:	3
N517.99_GR [PSA gravel - SDS]:	14
N514.99 [Dispersion percentage]:	31
- · · · · · · · · · · · · · · · · · · ·	

N513.98 [Emerson aggregate test SCS method]:	3(4)
N550.01 [USCS - lab]:	CL
N504.02_FC [Field Capacity, SWC pressure plate]:	37.8
N504.02_PWP [Permanent Wilt Point, SWC pressure plate]:	16.9
N515.99 [Wind erodible aggregate percentage]:	22
N505.99 [Water repellence field method]:	0
N3A1 [EC of 1:5 soil/water extract]:	0.33
N4A1 [pH of 1:5 soil/water suspension]:	7.4
N4B1 [pH of 1:5 soil/0.01M CaCl2 extract - direct, no stir]:	6.1
N15F1_CEC [CEC by 0.01M silver-thiourea (AgTU)+, no pret.]:	28.6
N15F1_CA [Exchangeable Ca - 0.01M (AgTU)+, no pretreatment]:	11.2
N15F1_MG [Exchangeable Mg - 0.01M (AgTU)+, no pretreatment]:	8.8
N15F1_NA [Exchangeable Na - 0.01M (AgTU)+, no pretreatment]:	2.7
N15F1_K [Exchangeable K - 0.01M (AgTU)+, no pretreatment]:	0.5
N15F1_AL [Exch. bases (Al+), 0.01M (AgTU)+, no pretreat.]:	0.0
N6A1 [Organic carbon - Walkley & Black]:	1.96
N9E1 [Fluoride-extractable P (Bray 1-P) - manual colour]:	2
N9I1 [Phosphate sorption index]:	367
Sample No:	153
Depth:	00.45 - 00.45 m
Test Results:	
N504.99 [Oven-dry moisture content]:	7.3
N518.99 [Volume expansion]:	fs
N518.01 [Linear shrinkage]:	19.0
N517.99_CL [PSA clay - SDS]:	48
N517.99_SI [PSA silt - SDS]:	26
N517.99_FS [PSA fine sand - SDS]:	3
N517.99_CS [PSA coarse sand - SDS]:	2
N517.99_GR [PSA gravel - SDS]:	21
N516.01_CL [Non-dispersed PSA clay]:	22
N516.01_SI [Non-dispersed PSA silt]:	41
N516.01_FS [Non-dispersed PSA fine sand]:	28
N516.01_CS [Non-dispersed PSA coarse sand]:	6
N516.01_GR [Non-dispersed PSA gravel]:	3
N514.99 [Dispersion percentage]:	89
N513.98 [Emerson aggregate test SCS method]:	2(1)
N550.01 [USCS - lab]:	CH
N504.02_FC [Field Capacity, SWC pressure plate]:	48.9
N504.02_PWP [Permanent Wilt Point, SWC pressure plate]:	22.2
N515.99 [Wind erodible aggregate percentage]:	0
N505.99 [Water repellence field method]:	1
N3A1 [EC of 1:5 soil/water extract]:	1.25
N4A1 [pH of 1:5 soil/water suspension]:	8.7
N4B1 [pH of 1:5 soil/0.01M CaCl2 extract - direct, no stir]:	7.5
N15F1_CEC [CEC by 0.01M silver-thiourea (AgTU)+, no pret.]:	42.3
N15F1_CA [Exchangeable Ca - 0.01M (AgTU)+, no pretreatment]:	7.0
N15F1_MG [Exchangeable Mg - 0.01M (AgTU)+, no pretreatment]:	13.5
N15F1_NA [Exchangeable Na - 0.01M (AgTU)+, no pretreatment]:	13.0
N15F1_K [Exchangeable K - 0.01M (AgTU)+, no pretreatment]:	0.6
N15F1_AL [Exch. bases (Al+), 0.01M (AgTU)+, no pretreat.]:	0.0
N6A1 [Organic carbon - Walkley & Black]:	0.83
N9E1 [Fluoride-extractable P (Bray 1-P) - manual colour]:	5
N9I1 [Phosphate sorption index]:	518

Soil Technical Report

10/18/13

For information on laboratory test data and units of measure, please see the SPADE Help page

SALIS Soil Technical Report

To contact us email:soils@dnr.nsw.gov.au
© NSW Department of Environment and Climate Change

Fri Oct 18 15:58:25 EST 2013

Appendix B Climate Data

Phase 1 Contamination Assessment and Salinity Assessment Part Lot 24 DP1086823, 10 Crase Place, Grasmere, NSW




Figure B-1: Camden Airport Weather Station Relative to Site



Climate statistics for Australian locations

Monthly climate statistics

All years of record

 Site name: CAMDEN AIRPORT AWS
 Site number: 068192
 Commenced: 1943

 Latitude: 34.04° S
 Longitude: 150.69° E
 Elevation: 74 m
 Operational status: Open

	Latitud	e: 34.04°	S	Longitu	ıde: 150.6	9° E	Elevat	i on: 74 m		Operation	nal status:	Open		110	4
View: Main sta	itistics (All availa	ıble	9	Period:	Use all y	ears of d	ata 💌		@\	€ Text s	size: 💿 N	ormal 🔘	Large	
Statistics	Jan	Feb	Mar	Apr	May	Jun	Jul	Aug	Sep	Oct	Nov	Dec	Annual	Υe	ears
emperature Maximum temperature															
Mean maximum temperature (°C)	29.5	28.6	26.7	23.8	20,5	17.7	17.2	19.0	21.9	24.1	26.1	28.4	23.6	36	197
Highest temperature (°C)		43.2	41.0	38.5	27.5	24.9		30.2	36.0	40.5	42.6	43.1	46.4	36	201 197
	18 Jan	21 Feb	09 Mar	04 Apr	03 May	01 Jun	22 Jul	30 Aug	30 Sep	21 Oct	25 Nov	17 Dec	18 Jan	30	201
Date (I)	2013	1980	1983	1986	2007	1976	2009	1982	1980	1988	1982	2009	2013		197
_ow est maximum temperature (°C)	17.9	17.0	17.0	16.6	12.0	10.8	9.6		13.4	13.2	14.0	16.0	9.6	36	20
Date (I)	13 Jan 1972	07 Feb 1973	02 Mar 1987	29 Apr 2009	30 May 2000	12 Jun 1975	20 Jul 1983	22 Aug 2008	01 Sep 1987	16 Oct 1976	16 Nov 1988	10 Dec 2002	20 Jul 1983		
Decile 1 maximum temperature (°C)	23.5	22.5	22.0	19.8	17.2	15.0	14.5	15.8	17.2	18.5	20.0	22.2		38	197 20
Decile 9 maximum temperature(°C)	36.0	35.0	31.7	27.8	23.9	20.3	20.0	22.7	27.5	30.6	33.0	35.5		38	19 20
Mean number of days ≥ 30 °C	13.2	10.2	5.9	0.9	0.0	0.0	0.0	0.0	1.1	4.0	6.4	10.5	52.2	36	19 20
Mean number of days ≥ 35 °C	4.6	2.9	0.8	0.0	0.0	0.0	0.0	0.0	0.1	0.5	1.6	3.4	13.9	36	19 ²
Wean number of days ≥ 40 °C	1.1	0.5	0.1	0.0	0.0	0.0	0.0	0.0	0.0	0.0	0.4	0.3	2.4	36	19 20
Minimum temperature															20
Mean minimum temperature (°C)	16.8	16.8	14.8	11.0	7.0	4.5	3.0	3.8	6.7	9.9	12.9	15.1	10.2	36	19 ⁷
Low est temperature (°C)	7.9	7.2	5.9	-0.7	-2.2	-5.4	-6.0	-4.0	-1.8	1.3	3.8	5.7	-6.0	36	19 20
Date (1)	02 Jan 1972	23 Feb 1993	31 Mar 2008	23 Apr 2006	29 May 1987	26 Jun 1986	12 Jul 2002	02 Aug 1986	01 Sep 2012	01 Oct 1982	19 Nov 1977	19 Dec 2005	12 Ju l 2002		
Highest minimum temperature (°C)	23.5		22.0	19.4	17.5	15.0			16.3	18.6	21.7	24.0	24.0	36	19 20
Date (1)	25 Jan	03 Feb	19 Mar	10 Apr	01 May	08 Jun	06 Jul	17 Aug	23 Sep 2003	29 Oct	21 Nov	23 Dec	23 Dec 2000		20
Decile 1 minimum temperature (°C)	1982	2011	2000	1978 6.2	1973 2.0	1991 -0.5	1988 -1.3	1988 -0.5	2003	1988 5.0	2009	2000	2000	37	19
															20 19
Decile 9 minimum temperature (°C)	20.0	20.0	18.3	15.3	12.3	9.9		9.0	11.5	14.2	17.0	18.7		37	20 19
Mean number of days ≤ 2 °C		0.0	0.0	0.2	3.4	10.1	14.2	11.6	3.4	0.2	0.0	0.0	43.1	36	20
Mean number of days ≤ 0 °C	0.0	0.0	0.0	0.0	0.9	4.5	7.7	4.4	0.5	0.0	0.0	0.0	18.0	36	19 20
Mean daily ground minimum	<u> </u>														
emperature (O)	y														
Low est ground temperature (°C) Date) D														
Mean number of days ground min.)														
emp. ≤ -1 °C															
tatistics ainfall	Jan	Feb	Mar	Apr	May	Jun	Jul	Aug	Sep	Oct	Nov	Dec	Annua !	Ye	ears
Vlean rainfall (mm)	77.9	101.6	87.7	66.9	57.6	61.6	37.9	41.4	39.5	65.3	77.0	54.9	767.2	39	194 201
Highest rainfall (mm)	263.6	421,8	343.6	338.2	309.3	304.4	143.1	276.4	148.2	242.8	167.2	162.7	1261.2	39	19 ₄
Date (1)	1978	1990	1978	1988	1943	1991	1984	1986	1982	1987	2007	1991	1978		20
_ow est rainfall (mm)	0.0	12.8	0.0	2.3	0.8	2.0	0.2	0.6	1.6	0.3	8.8	0.0	446.7	39	19 20
Oate (I)	1960	1944	1943	1980	2008	2001	1977	1982	1989	1988	1982	1974	1979		40
Decile 1 rainfall (mm)	18.5	21.2	18.1	10.2	5.2	7.2	8.6	4.5	6.7	9.9	18.7	17.1	502.6	39	19- 20
Decile 5 (median) rainfall (mm)	58.4	79.4	63.4	36.6	41.0	40.6	29.0	19.8	36.0	47.8	70.5	41.2	796.8	39	19- 20
Decile 9 rainfall (mm)	147.8	255.7	173.4	143.1	128.1	160.2	73.2	103.5	72.3	155.6	149.1	96.2	1060.3	39	19 20
Highest daily rainfall (mm)	125.2	156.0	99.4	108.0	89.4	135.0	83.0	142.6	61.4	109.2	66.4	70.4	156.0	39	19 20
Date (I)	29 Jan 2013	03 Feb 1990	20 Mar 1978	30 Apr 1988	01 May 1988	11 Jun 1991	06 Jul 1988	06 Aug 1986	21 Sep 1982	25 Oct 1987	03 Nov 2007	13 Dec 2008	03 Feb 1990		
Mean number of days of rain	10.2		10.3	9.2	8.7	8.7	8.1	7.6	7.9	10.0	10.6	9.2	111.4	39	19- 20
Mean number of days of rain ≥ 1 mm	4.5	4.7	4.4	3.9	3.5	3.3	2.9		3.1	4.2	4.6	4.1	46.0	39	19 20
Mean number of days of rain ≥ 10 mm	1.4		1.6		1.1	1.1	0.6		0.7	1.1	1.4	1.1	13.4	39	19- 20
Mean number of days of rain ≥ 25 mm	0.4		0.4	0.4	0.3	0.4	0.2		0.2	0.3	0.5	0.2	4.2	39	19- 20 20
	0.4		0.4	0.4	0.3	0.4	0.2	0.3	0.2	0.3	0.5	0.2	4.2	03	20
tatistics	Jan	Feb	Mar	Apr	May	Jun	Jul	Aug	Sep	Oct	Nov	Dec	Annua l	Ye	ears
ther daily elements Vean daily wind run (km)	185	168	144	137	128	139	157	177	195	177	187	187	165	10	20
															20
Maximum w ind gust speed (km/h)		102	109	68	74	80			109	83	102	76	109	10	20 20
Date (I)	14 Jan 2005	14 Feb 2005	05 Mar 2007	03 Apr 2009	07 May 2006	19 Jun 2004	05 Jul 2007	01 Aug 2008	24 Sep 2006	06 Oct 2008	10 Nov 2003	17 Dec 2005	24 Sep 2006		
Mean daily sunshine (hours))														

Мар

Mean daily solar exposure (MJ/m²)	22.4	19.1	16.8	13.9	10.5	8.7	9.8	13.3	17.1	20.3	21.5	23.2	16.4	24	1990 2013
Mean number of clear days	5.9	4.6	6.6	7.8	8.0	9.2	10.1	11.2	9.2	7.1	6.1	6.1	91.9	26	1943 2010
Mean number of cloudy days	10.8	10.2	9.6	8.8	8.9	7.2	6.4	5.0	6.5	9.1	9.5	8.6	100.6	26	1943 2010
Mean daily evaporation (mm))														

Statistics	Jan	Feb	Mar	Apr	May	Jun	Jul	Aug	Sep	Oct	Nov	Dec	Annual	Y	ears
9 am conditions															
Mean 9am temperature (°C)	21.6	20.9	19.6	16.9	13.0	9.6	8.6	10.7	14.6	17.7	18.7	20.9	16.1	37	1943 2010
Mean 9am w et-bulb temperature (°C)	18.5	18.4	17.1	14.6	11.5	8.3	7.1	8.6	11.4	13.8	15.4	17.2	13.5	33	1943 2010
Mean 9am dew -point temperature (°C)	16.1	16.7	15.3	12.5	9.5	6.4	5.1	5.6	7.8	10.0	12.5	14.2	11.0	36	1943 2010
Mean 9am relative humidity (%)	72	78	77	77	81	82	81	73	66	64	69	68	74	36	1943 2010
Mean 9am cloud cover (oktas)	5.0	4.8	4.5	4.1	4.1	3.7	3.4	3.1	3.7	4.3	4.5	4.5	4.1	26	1943 2010
Mean 9am w ind speed (km/h)	6.5	5.5	6.0	6.3	5.4	5.9	5.8	7.9	9.0	9.3	8.0	7.9	7.0	35	1943 2010

Statistics	Jan	Feb	Mar	Apr	May	Jun	Jul	Aug	Sep	Oct	Nov	Dec	Annual	Y	ears
3 pm conditions															
Mean 3pm temperature (°C)	27.7	26.9	25.4	22.5	19.3	16.5	16.0	17.7	20.3	22.4	24.3	26.8	22.2	37	1943 2010
Mean 3pm w et-bulb temperature (°C)	20.0	19.8	18.8	16.3	14.0	11.6	10.8	11.4	13.4	15.5	17.5	18.7	15.6	33	1943 2010
Mean 3pm dew -point temperature (°C)	14.7	15.1	13.8	11.0	8.5	6.2	4.7	4.0	6.2	8.8	11.6	12.5	9.8	36	1943 2010
Mean 3pm relative humidity (%)	49	52	52	52	52	53	50	43	44	47	50	46	49	36	1943 2010
Mean 3pm cloud cover (oktas)	4.7	5.1	4.9	4.6	4.5	4.4	4.2	3.7	4.2	4.7	4.9	4.7	4.6	26	1943 2010
Mean 3pm w ind speed (km/h)	17.2	15.5	15.0	13.8	12.5	13.9	14.6	16.8	18.1	17.7	17.7	18.5	15.9	33	1943 2010

red = highest value blue = lowest value

Product IDCJCM0037 Prepared at Thu 31 Oct 2013 01:00:41 AM EST

Monthly statistics are only included if there are more than 10 years of data. The number of years (provided in the 2nd last column of the table) may differ between elements if the observing program at the site changed. More detailed data for individual sites can be obtained by contacting the Bureau.

Related Links

- This page URL: http://www.bom.gov.au/climate/averages/tables/cw_068192_All.shtml
- Summary statistics and locational map for this site:
- http://www.bom.gov.au/climate/averages/tables/cw_068192.shtml
- About climate averages: http://www.bom.gov.au/climate/cdo/about/about-stats.shtml
- Data file (csv): http://www.bom.gov.au/clim_data/cdio/tables/text/IDCJCM0037_068192.csv
- Climate averages home page URL: http://www.bom.gov.au/climate/data/index.shtml
- Bureau of Meteorology website: http://www.bom.gov.au

Page created: Thu 31 Oct 2013 01:00:41 AM EST

This page was created at **on**

© <u>Copyright</u> Commonwealth of Australia , Bureau of Meteorology (ABN 92 637 533 532) | <u>Disclaimer</u> | <u>Privacy</u> | <u>Accessibility</u>

Appendix C Aerial Photograph Review

Phase 1 Contamination Assessment and Salinity Assessment Part Lot 24 DP1086823, 10 Crase Place, Grasmere, NSW

C AERIAL PHOTOGRAPH REVIEW

Selected aerial photographs dating back to 1954 were reviewed by Coffey for preparation of this report. Table C-1 summarises the main relevant observations made during the review.

Table C-1: Aerial Photograph Review

DATE	OBSERVATIONS
16/11/1954	On Site: Vacant grazing land. No trees evident.
(black & white)	Off Site: Vacant grazing land. Remnant bushland north of Werombi Road. A structure is evident in the northeastern corner of Lot 24, close to the intersection of Werombi Road and The Old Oaks Road. The structure appears to be accessible from The Old Oaks Road, where a faint access leads from this road to the structure. Two dams are located adjacent to the southern and western site boundaries where a watercourse appears to flow between the dams. The watercourse continues north of the second dam towards Werombi Road.
7/10/1965 (black & white)	On Site: Site features are generally similar to those observed 1954, except for some minor ground disturbance. A line of disturbed ground extending from the southern boundary towards watercourse adjacent the site's western boundary.
	Off Site: The structure previously observed in the northeastern corner of Lot 24 is no longer evident. A second dam has been constructed northwest of the site, between the existing one west of the site and Werombi Road. Apart from water level changes in existing dams and some minor development (residential dwellings), the remaining areas have remained relatively unchanged since 1954.
30/11/1975	On Site: Unchanged since previous aerial photograph.
(black & white)	Off Site: A third dam has been constructed northwest of the site, between the dam constructed in 1965 and Werombi Road. This dam is approximately one third the size of the other dams. The sewerage treatment plant is evident on Sheathers Lane, northeast of the Site. A residential dwelling and two large warehouse type structures are evident southeast of the site. Remaining areas appear relatively unchanged.
8/10/1984 (Colour)	On Site: Some very small objects dispersed throughout the Site (and remaining parts of Lot 24). These objects could be livestock. Trees and shrubs are evident along parts of the southern and eastern site boundaries. Remaining areas appear unchanged.
	Off Site: Some of the dams have bright green colouration forming along dam edges suggesting algal bloom. Apart from changes in vegetation remaining areas appear unchanged.

DATE	OBSERVATIONS
4/1/1994 (Colour)	On Site: A very small object is evident in the southeastern portion of the site. Remaining areas appear unchanged. Off Site: The green colouration previously observed in dams is no longer apparent. Apart from minor changes, the general surrounding areas appear similar to the previous photograph.
21/7/2002 (Colour) Google Earth Image	On Site: The site continues to remain undeveloped. The very small objective observed in 1994 is no longer evident. The grass appears brown suggesting a period of low rainfall. Off Site: The general area is still predominantly vacant grazing land however the area continues to develop slowly with new residential dwellings appearing.
11/3/2007 (Colour) Google Earth Image	On Site: A cul-de-sac extending from the southern boundary into the site has been constructed (Crase Place). An access track extends north from the cul-de-sac through the site where it appears to terminate, offsite, at a circular area which appears to be a slight depression or higher moisture content. A second feature extending from the cul-de-sac appears to be a storm water drain that directs water west from the road towards the watercourse. Three small objects positioned along the length of this drain are also evident. This corresponds to a drainage easement marked on title diagrams.
	Off Site: Exposed ground is evident is areas north of the site. Near these areas are either slight depressions or high moisture content (as previously discussed). These areas are located adjacent to the dams. White efflorescence was observed in areas immediately surrounding dams located west of the site. This white feature may also be associated with hydromulching as vegetation growth substantially increases in later years. The third dam located northwest of the site and adjacent to Werombi Road is no longer evident. A network of roads servicing a new subdivision is evident in areas south and west of the site. The realignment of The Old Oaks Road appears under construction.
2/11/2012 (Colour) Google Earth Image	On Site: Except for the cul-de-sac, the site continues to remain undeveloped. The remaining features observed in the previous aerial photograph have faded. Sporadic growth of trees and/or shrubs is evident throughout and north of the site. Off Site: The exposed ground and access track extending north of the cul-de-sac are no longer evident. Extensive growth of tree and/or shrubs is evident in along the watercourse and areas surrounding the dams located west and north of the site. Residential developments continue in areas surrounding the site. The former alignment of The Old Oaks Road has been blocked with a fill mound at the intersection with Werombi Road. The realignment of The Old Oaks Road appears complete.








project: PHASE 1 CONTAMINATION ASSESSMENT & SALINITY ASSESSMENT LOT 24 DP1086823, CRASE PLACE, GRASMERE, NSW

SITE PLUS

figure no: C-2

project no: ENAUWOLL04150AA-R01

AERIAL PHOTOGRAPHS - 1974 AND 1984



	Q. C.
	FORMER ALIGNMENTOF

AERIAL PHOTOGRAPHY 1974





date		
approved		
drawn		
description		

	SITE PLUS
	project:
-	PHASE 1 CONTAMINATION ASSESSMENT & SALINITY AS
Office	PART LOT 24 DP 1086823, 10 CRASE PLACE, GRASIMEI
6	title: AERIAL PHOTOGRAPHS - 1994 AND 2002

1.10.13 1:2222 A3

scale date

SR Z

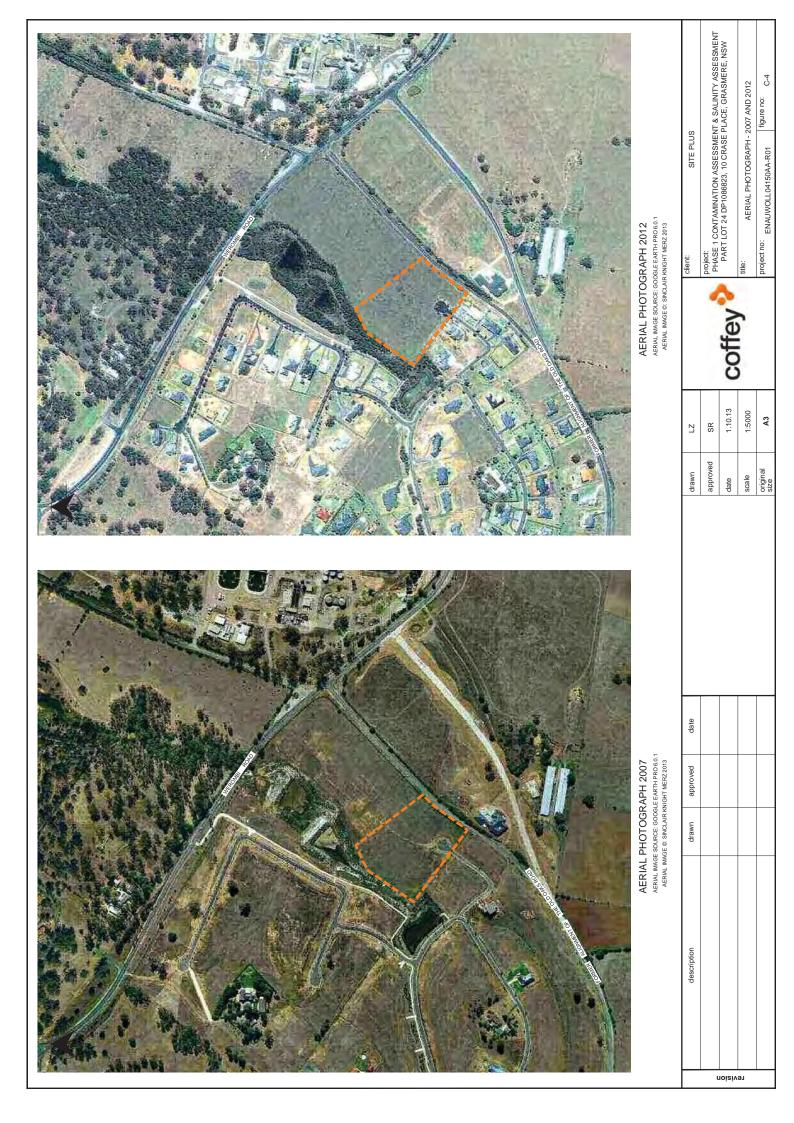
approved

	PHASE 1 CONTAMINATION ASSESSMENT & SALINITY ASSESSMENT	PART LOT 24 DP1086823, 10 CRASE PLACE, GRASMERE, NSW	
project:	PHASE 1 CONTAMIN	PART LOT 24 DP	

SITE PLUS

figure no: C-3

project no: ENAUWOLL04150AA-R01



Appendix D Section 149 Planning Certificate and Development Applications

Phase 1 Contamination Assessment and Salinity Assessment Part Lot 24 DP1086823, 10 Crase Place, Grasmere, NSW



Camden Council

37 John Street, Camden NSW 2570 DX 25807 PO Box 183, Camden 2570 ABN: 31 117 341 764

Telephone: 02 4654 7777 Fax: 02 4654 7829

Email: mail@camden.nsw.gov.au



PLANNING CERTIFICATE UNDER SECTION 149 ENVIRONMENTAL PLANNING & ASSESSMENT ACT 1979

Applicant:

Coffey Environments Australia Pty Ltd

PO Box 1651

WOLLONGONG NSW 2520

Certificate number:

20132647

Receipt number:

997629

Property number:

1151652

Certificate date:

14/10/2013

Certificate fee:

\$133.00

Applicant's reference:

ENAUWOLL04150AA

DESCRIPTION OF PROPERTY

Title:

LOT: 24 DP: 1086823

Property:

10 Crase Place GRASMERE 2570

BACKGROUND INFORMATION

This certificate provides information on how a property (such as land, a house, commercial building, etc) may be used and the limits on its development. The certificates contains information Council is aware of through records and environmental plans with data supplied by the State Government. The details contained in this certificate are limited to that required by Section 149 of the Environmental Planning and Assessment Act.



1. NAMES OF RELEVANT PLANNING INSTRUMENTS AND DCPs

(1) The name of each environmental planning instrument that applies to the carrying out of development on the land.

Camden Local Environmental Plan 2010.

State Environmental Planning Policy No 6 - Number Of Storeys In Buildings.

State Environmental Planning Policy No 30 - Intensive Agriculture

State Environmental Planning Policy No 4 - Development Without Consent and Miscellaneous Exempt and Complying Development (clause 6 parts 3 and 4)

State Environmental Planning Policy (Housing for Seniors or People with a Disability) 2004.

State Environmental Planning Policy No 19 - Bushland In Urban Areas.

State Environmental Planning Policy No 21 - Caravan Parks.

State Environmental Planning Policy No 22 - Shops And Commercial Premises.

State Environmental Planning Policy No 33 - Hazardous And Offensive Development.

State Environmental Planning Policy No 55 - Remediation Of Land.

State Environmental Planning Policy No 65 - Design Quality of Residential Flat Development.

State Environmental Planning Policy No 64 - Advertising and Signage.

State Environmental Planning Policy (Building Sustainability Index: Basix) 2004.

State Environmental Planning Policy (Temporary Structures) 2007.

State Environmental Planning Policy (Infrastructure) 2007.

State Environmental Planning Policy No 50 - Canal Estate Development.

State Environmental Planning Policy (Major Development) 2005.

State Environmental Planning Policy No 62 - Sustainable Aquaculture.

State Environmental Planning Policy No 70 - Affordable Housing (Revised Schemes).

State Environmental Planning Policy - (Affordable Rental Housing) 2009.

State Environmental Planning Policy - (Exempt and Complying Development Codes) 2008.



State Environmental Planning Policy - (Mining, Petroleum Production and Extractive Industries) 2007.

State Environmental Planning Policy - (State and Regional Development) 2011.

State Environmental Planning Policy - (Urban Renewal) 2010.

Sydney Regional Environmental Plan No 9 - Extractive Industry (No 2 - 1995).

Sydney Regional Environmental Plan No 20 - Hawkesbury-Nepean River (No 2 - 1997).

(2) The name of each proposed environmental planning instrument that will apply to the carrying out of development on the land and that is or has been the subject of community consultation or on public exhibition under the Act (unless the Director-General has notified the Council that the making of the proposed instrument has been deferred indefinitely or has not been approved.

The subject land is not affected by an exhibited Draft Local Environmental Plan.

Draft State Environmental Planning Policy - (Competition) 2010.

(3) The name of each development control plan that applies to the carrying out of development on the land.

Camden Development Control Plan (DCP) 2011 was adopted by Council on 8 February 2011, and takes effect on 16 February 2011. This DCP (as amended) applies to all land within the Camden Local Government Area.



Certificate No.: 20132647 Certificate Date: 14/10/2013

2. ZONING AND LAND USE UNDER RELEVANT LEPS

For each environmental planning instrument or proposed instrument referred to in clause 1 (other than a SEPP or proposed SEPP) that includes the land in any zone (However described):

(a) the zone;

THIS ZONES THE LAND:- R5 LARGE LOT RESIDENTIAL

Objectives of zone:

- (a) To provide residential housing in a rural setting while preserving, and minimising impacts on, environmentally sensitive locations and scenic quality.
- (b) To ensure that large residential allotments do not hinder the proper and orderly development of urban areas in the future.
- (c) To ensure that development in the area does not unreasonably increase the demand for public services or public facilities.
- (d) To minimise conflict between land uses within the zone and land uses within adjoining zones.
- (b) the purposes for which the instrument provides that development may be carried out within the zone without the need for development consent;

Extensive agriculture; Home occupations

(c) the purposes for which the instrument provides that development may not be carried out within the zone except with development consent;

Bed and breakfast accommodation; Dual occupancies (attached); Dwelling houses; Home businesses; Home-based child care; Home industries; Roads; Any other development not specified in item b or d.

(d) the purposes for which the instrument provides that development is prohibited within the zone;

Advertising structures; Agriculture; Air transport facilities; Amusement centres; Animal boarding or training establishments; Boat building and repair facilities; Boat sheds; Camping grounds; Car parks; Caravan parks; Charter and tourism boating facilities; Commercial premises; Correctional centres; Crematoria; Depots; Eco-tourist facilities; Electricity generating works; Entertainment facilities; Exhibition homes; Extractive industries; Forestry; Freight transport facilities; Function centres; Heavy industrial storage establishments; Home occupations (sex services); Industries; Information and education facilities; Mortuaries; Neighbourhood shops; Public administration buildings; Recreation facilities (indoor); Recreation facilities (major); Registered clubs; Research station; Residential accommodation; Restricted premises; Rural industries; Service stations; Sewerage systems; Sex services premises; Storage premises; Tourist and visitor accommodation; Transport depots; Truck depots; Vehicle body repair workshops; Vehicle repair stations; Veterinary hospitals; Warehouse or distribution centres; Waste or resource management facilities; Wharf or boating facilities; Wholesale supplies



(a) the zone;

THIS ZONES THE LAND:- RU1 PRIMARY PRODUCTION

Objectives of zone:

- (a) To encourage sustainable primary industry production by maintaining and enhancing the natural resource base.
- (b) To encourage diversity in primary industry enterprises and systems appropriate for the area.
- (c) To minimise the fragmentation and alienation of resource lands.
- (d) To minimise conflict between land uses within the zone and landuses within adjoining zones.
- (e) To permit non-agricultural uses which support the primary production purposes of the zone.
- (f) To maintain the rural landscape character of the land.
- (b) the purposes for which the instrument provides that development may be carried out within the zone without the need for development consent;

Extensive agriculture; Forestry; Home occupations.

(c) the purposes for which the instrument provides that development may not be carried out within the zone except with development consent;

Bed and breakfast accommodation; Cellar door premises; Dual occupancies (attached); Dwelling houses; Environmental protection works; Extractive industries; Farm buildings; Farm stay accommodation; Garden centres; Home-based child care; Home businesses; Home industries; Intensive livestock agriculture; Intensive plant agriculture; Open cut mining; Roads; Roadside stalls; Rural industries; Rural supplies; Rural workers' dwellings; Secondary dwellings; Any other development not specified in item b or d.

(d) the purposes for which the instrument provides that development is prohibited within the zone;

Amusement centres; Car parks; Commercial premises; Correctional centres; Eco-tourist facilities; Entertainment facilities; Exhibition homes; Freight transport facilities; Function centres; Health services facilities; Heavy industrial storage establishments; Home occupations (sex services); Industrial retail outlets; Industries; Information and education facilities; Port facilities; Public Administration buildings; Recreation facilities (indoor); Recreation facilities (major); Residential accommodation; Restricted premises; Service stations; Sex services premises; Storage premises; Tourist and visitor accommodation; transport depots; Vehicle body repair workshops; Vehicle repair stations; Workhouse or distribution centres; Wharf or boating facilities; Wholesale supplies



(e) whether any development standards applying to the land fix minimum land dimensions for the erection of a dwelling-house on the land and, if so, the minimum land dimensions so fixed;

No.

(f) whether the land includes or comprises critical habitat;

No.

(g) whether the land is in a conservation area (however described), whether an item of environmental heritage (however described) is situated on the land;

The subject land is not identified as an item of environmental heritage in the Local Environmental Plan.

The subject land is not in a Conservation Area.

3. COMPLYING DEVELOPMENT

(1) Whether or not the land is land on which complying development may be carried out under each of the codes for complying development in State Environmental Planning Policy (Exempt and Complying Development Codes) 2008.

If complying development may not be carried out on that land because of one or more of the requirements under clause 1.19 of that Policy, why it may not be carried out.

(a) General Housing Code

Yes, subject to the satisfaction of the relevant criteria in State Environmental Planning Policy (Exempt and Complying Development Codes) 2008, Complying Development may be carried out under the General Housing Code.

(b) Rural Housing Code

Yes, subject to the satisfaction of the relevant criteria in State Environmental Planning Policy (Exempt and Complying Development Codes) 2008, Complying Development may be carried out under the Rural Housing Code.



(c) Housing Alterations Code

Yes, subject to the satisfaction of the relevant criteria in State Environmental Planning Policy (Exempt and Complying Development Codes) 2008, Complying Development may be carried out under the Housing Alterations Code.

(d) General Development Code

Yes, subject to the satisfaction of the relevant criteria in State Environmental Planning Policy (Exempt and Complying Development Codes) 2008, Complying Development may be carried out under the General Development Code.

(e) General Commercial and Industrial Code

Yes, subject to the satisfaction of the relevant criteria in State Environmental Planning Policy (Exempt and Complying Development Codes) 2008, Complying Development may be carried out under the General Commercial and Industrial Code.

(f) Subdivisions Code

Yes, subject to the satisfaction of the relevant criteria in State Environmental Planning Policy (Exempt and Complying Development Codes) 2008, Complying Development may be carried out under the Subdivisions Code.

(g) Demolition Code

Yes, subject to the satisfaction of the relevant criteria in State Environmental Planning Policy (Exempt and Complying Development Codes) 2008, Complying Development may be carried out under the Demolition Code.

4. COASTAL PROTECTION

Whether or not the land is affected by the operation of section 38 or 39 of the Coastal Protection Act 1979, but only to the extent that the council has been so notified by the Department of Public Works.

No.



Certificate No.: 20132647 Certificate Date: 14/10/2013

5. MINE SUBSIDENCE

Whether or not the land is proclaimed to be a mine subsidence district within the meaning of section 15 of the Mine Subsidence Compensation Act 1961.

The subject land is not affected by sec.15 of the Mine Subsidence Compensation Act, 1961, proclaiming land to be in the South Campbelltown Mine Subsidence District.

6. ROAD WIDENING AND ROAD REALIGNMENT

Whether or not the land is affected by any road widening or road realignment under:

- (a) Division 2 of Part 3 of the Roads Act 1993, or
- (b) any environmental planning instrument, or
- (c) any resolution of the council.

The subject land is not affected by road widening or road realignment under:

- (1) Division 2 of Part 3 of the Roads Act 1993.
- (2) Any Environmental Planning Instrument.
- (3) Any resolution of Council.

However, should your property be near a main road you should check with the Roads and Traffic Authority for possible affectation.

7. COUNCIL AND OTHER PUBLIC AUTHORITY POLICIES ON HAZARD RISK RESTRICTIONS

Whether or not the land is affected by a policy:

- (a) adopted by the council, or
- (b) adopted by any other public authority and notified to the council for the express purpose of its adoption by that authority being referred to in planning certificates issued by the council,

that restricts the development of the land because of the likelihood of land slip, bushfire, tidal inundation, subsidence, acid sulphate soils or any other risk (other than flooding).

No. (Except Bushfire)



7a. FLOOD RELATED DEVELOPMENT CONTROLS INFORMATION

(a) Whether or not development on that land or part of the land for the purposes of dwelling houses, dual occupancies, multi-dwelling housing or residential flat buildings (not including development for the purposes of group homes or senior housing) is subject to flood related development controls.

The subject land is affected by flood related development controls that restrict development of the subject land due to the likelihood of flooding.

(b) Whether or not development on that land or part of the land for any other purpose is subject to flood related development controls.

The subject land is affected by flood related development controls that restrict development of the subject land due to the likelihood of flooding.

8. LAND RESERVED FOR ACQUISITION

Whether or not any environmental planning instrument or proposed environmental planning instrument referred to in clause 1 makes provision in relation to the acquisition of the land by a public authority, as referred to in section 27 of the Act.

The land is not subject to acquisition by Council or any public authority under any Local Environmental Plan, deemed environmental planning instrument or draft Local Environmental Plan applying to the land, as referred to in Section 27 of the Environmental Planning and Assessment Act, 1979.

9. CONTRIBUTIONS PLANS

The name of each contributions plan applying to the land

Section 94 Contributions Plan No 16 - Ellis Lane And Grasmere Adopted By Council: 27 January 1998. Section 94 Contributions Plan No 16 - Amended Adopted by Council: 27 October 2003 - In Force: 12 November 2003

Section 94 Camden Contributions Plan - Adopted by Council: 28 March 2012. In Force: 26 April 2012.



9A. BIODIVERSITY CERTIFIED LAND

If the land is biodiversity certified land (within the meaning of Part 7AA of the <u>Threatened</u> <u>Species Conservation Act 1995</u>), a statement to that effect.

The name of each contributions plan applying to the land

No.

10. BIOBANKING AGREEMENTS

If the land is land to which a biobanking agreement under Part 7A of the Threatened Species Conservation Act 1995 relates, a statement to that effect (but only if the council has been notified of the existence of the agreement by the Director-General of the Department of Environment, Climate Change and Water).

No.

11. BUSH FIRE PRONE LAND

If any of the land is bush fire prone land (as defined in the Act) a statement that all or, as the case may be, some of the land is bush fire prone land.

Council has been supplied by the NSW Rural Fire Service with a Bush Fire Prone Land Map for the purposes of a bush fire risk management plan applying to the land within the Camden Local Government Area. Based on that map, it appears the land referred to in this certificate is bush fire prone land as defined in s.4 of the Environmental Planning and Assessment Act, 1979. For further details contact Council's Development Branch.

12. PROPERTY VEGETATION PLANS

If the land is land to which a property vegetation plan under the *Native Vegetation Act 2003* applies, a statement to that effect (but only if the council has been notified of the existence of the plan by the person or body that approved the plan under that Act).

No.



13. ORDERS UNDER TREES (DISPUTES BETWEEN NEIGHBOURS) ACT 2006

Whether an order has been made under the Trees (Disputes Between Neighbours) Act 2006 to carry out work in relation to a tree on the land (but only if the council has been notified of the order).

No.

14. DIRECTIONS UNDER PART 3A

If there is a direction by the Minister in force under section 75P (2) (c2) of the Act that a provision of an environmental planning instrument prohibiting or restricting the carrying out of project or a stage of a project on the land under Part 4 of the Act does not have effect, a statement to that effect identifying the provision that does not have effect.

No.

15. SITE COMPATIBILITY CERTIFICATES AND CONDITIONS FOR SENIORS HOUSING

If the land is land to which State Environmental Planning Policy (Housing for Seniors or People with a Disability) 2004 applies:

- (a) a statement of whether there is a current site compatibility certificate (seniors housing), or which the council is aware, in respect of proposed development on the land and, if there is a certificate, the statement is to include:
 - (i) that period for which the certificate is current, and
 - (ii) that a copy may be obtained from the head office of the Department of Planning.

And,

(b) a statement setting out any terms of a kind referred to in clause 18(2) of that Policy that have been imposed as a condition of consent to a development application granted after 11 October 2007, in respect of the land.

No.



16. SITE COMPATIBILITY CERTIFICATES FOR INFRASTRUCTURE

A statement of whether there is a valid site compatibility certificate (infrastructure), of which the council is aware, in respect of proposed development on the land and, if there is a certificate, the statement is to include:

- (a) the period for which the certificate is valid, and
- (b) that a copy may be obtained from the head office of the Department of Planning.

No.

- 17. SITE COMPATIBILITY CERTIFICATES AND CONDITIONS FOR AFFORDABLE RENTAL HOUSING
- (1) A statement of whether there is a current site compatibility certificate (affordable rental housing), of which the council is aware, in respect of proposed development on the land and, if there is a certificate, the statement is to include:
 - (a) the period for which the certificate is current, and
 - (b) that a copy may be obtained from the head office of the Department of Planning.
- (2) A statement setting out any terms of a kind referred to in clause 17(1) or 37(1) of State Environmental Planning Policy (Affordable Rental Housing) 2009 that have been imposed as a condition of consent to a development application in respect of the land.

No.

18. PAPER SUBDIVISION INFORMATION

- (1) The name of any development plan adopted by a relevant authority that applies to the land or that is proposed to be subject to a consent ballot.
- (2) The date of any subdivision order that applies to the land.
- (3) Words and expressions used in this clause have the same meaning as they have in Part 16C of this Regulation.
- **Note.** The following matters are prescribed by section 59 (2) of the <u>Contaminated Land Management Act 1997</u> as additional matters to be specified in a planning certificate:
- (a) that the land to which the certificate relates is significantly contaminated land within the meaning of that Act if the land (or part of the land) is significantly contaminated land at the date when the certificate is issued,



- (b) that the land to which the certificate relates is subject to a management order within the meaning of that Act - if it is subject to such an order at the date when the certificate is issued,
- (c) that the land to which the certificate relates is the subject of an approved voluntary management proposal within the meaning of that Act—if it is the subject of such an approved proposal at the date when the certificate is issued,
- (d) that the land to which the certificate relates is subject to an ongoing maintenance order within the meaning of that Act - if it is subject to such an order at the date when the certificate is issued,
- (e) that the land to which the certificate relates is the subject of a site audit statement within the meaning of that Act—if a copy of such a statement has been provided at any time to the local authority issuing the certificate.
- Note. Section 26 of the <u>Nation Building and Jobs Plan (State Infrastructure Delivery) Act</u>

 <u>2009</u>provides that a planning certificate must include advice about any exemption under section 23 or authorisation under section 24 of that Act if the council is provided with a copy of the exemption or authorisation by the Co-ordinator General under that Act.

No.

CONTAMINATED LAND – The following matters are prescribed by section 59 (2) of the *Contaminated Land Management Act 1997* as additional matters to be specified in a planning certificate

(a) that the land to which the certificate relates is significantly contaminated land within the meaning of that Act – if the land (or part of the land) is significantly contaminated land at the date when the certificate is issued.

No.

(b) that the land to which the certificate relates is subject to a management order within the meaning of that Act – if it is subject to such an order at the date when the certificate is issued,

No.

(c) that the land to which the certificate relates is the subject of an approved voluntary management proposal within the meaning of that Act – if it is the subject of such an approved proposal at the date when the certificate is issued,

No.



(d) that the land to which the certificate relates is subject to an on-going maintenance order within the meaning of that Act – if it is subject to such an order at the date when the certificate is issued,

No.

(e) that the land to which the certificate relates is the subject of a site audit statement within the meaning of that Act – if a copy of such a statement has been provided at any time to the local authority issuing the certificate.

No.

INFORMATION PROVIDED UNDER SECTION 149(5) OF THE ACT:

OTHER INFORMATION

1. SECOND SYDNEY AIRPORT BADGERYS CREEK

It should be noted that the Commonwealth Department of Transport and Regional Development has released a document entitled Draft Environmental Impact Statement (Draft EIS) - Second Sydney Airport Proposal (Badgerys Creek) - (December 1997)which details the potential impacts of the three (3) proposed airport options including noise, land use and planning, air quality, water quality, traffic, social and economic effects. For the latest update on the Second Sydney Airport Proposal (Badgerys Creek), please contact the Commonwealth Department of Transport and Regional Development - GPO Box 594 Canberra ACT 2601, (02) 6274 7111.

2. TREE PRESERVATION ORDER

The subject land is affected by provisions of Clause 5.9 of Appendix 9 of State Environmental Planning Policy (Sydney Region Growth Centres) 2006, in regard to the protection of trees. A person shall not ringbark, cut down, lop, top, remove, injure or wilfully damage or destroy any living tree on this property, except with the consent of Council. Where clearing provisions apply, clearing of vegetation (including native vegetation) may not be carried out except with the consent of Council.

3. ADDITIONAL FLOODING INFORMATION

The subject land is affected by flood related development controls that restrict development of the subject land due to the likelihood of flooding.



Certificate No.: 20132647 Certificate Date: 14/10/2013

4. MISCELLANEOUS INFORMATION

All buildings are to observe a 20 metre building setback to the primary road frontage and a 5 metre setback from the secondary road frontages and side/rear boundaries.

The subject land is affected by a policy relating to igloo-type greenhouses within rural and rural/residential areas. Details are available from Council's Environment Planning and Building Department.

The subject land is affected by Sydney Water Sewerage Treatment Plant (STP) Buffer Zone Policy. Further details are available from Council's Environment Planning and Building Department or Sydney Water Corporation (02 9828 8444).

Coal seam gas extraction takes place within the Camden Local Government Area. Enquiries may be made to AGL Gas Production (Camden) Pty Limited, or the relevant the licence holder, as to the location of gas wells.

This information is provided in good faith and the Council shall not incur any liability in respect of any such advice. Council relies on state agencies for advice and accordingly can only provide that information in accordance with the advice. Verification of the currency of agency advice should occur. Further information, please contact Council's Land Information Section.

Ron Moore General Manager

per:



THE COUNCIL OF THE MUNICIPALITY OF CAMDEN

(Incorporated 1889 -- Reconstituted 1949)

Courcii Office 37 John Str. A. Cander, N.S. W. DX 5126

Campballicivii Telephone: (146) 55 145 (146) 55 1758

Facsimile: (U16) 55 ...7.)

(OUR REF.:)

MEIER: CH: DA8125/019/00

(YOUR REF.)

28th November, 1991

PAGE 1 OF 3

PLC Sydney Locked Mail Bag No. 2 Croydon Post Office CROYDON NSW 2132

Dear Str/Madam,

ENVIRONMENTAL PLANNING AND ASSESSMENT ACT 1979 NOTICE OF DETERMINATION OF DEVELOPMENT APPLICATION NO: 1333/91

APPLICANT: PLC SYINE "

Pursuant to Section 92 of the Act, notice is hereby given of the determination of Development Application No. 1333/91 relating to the land and proposed development described as follows:

LAND:

LOT PART 1, DP 536077

LOCATION:

WEROMBI ROAD, GRASMERE

ZONE:

PART NON-URBAN 'A' (40ha) AND PART NON-URBAN 'B'

(40ha) - INTERIM DEVELOPMENT ORDER No. 3

PROPOSEL PEVELOPMENT:

USE OF EXISTING. PREMISES AND

STUDENT ASSOCIATED

ACCOMMODATION/FUSCATION

SEMINARS/FUNCTIONS

as shown on the plans endorsed with Council's stamp and attached to Development Consent No. 3110

The development application has been determined by the granting of consent subject to the following conditions:

Development shall take place in accordance with submitted plans dated October. 1289 prepared by W. Kohler Enterprises Pty Ltd and submitted in respect of Development Application dated 14th October. 1991 except there varied by the following conditions.

All communications to be addressed to: The Town Clerk, Box 183, P.O. Camden 2570

- 2. All required building work as detailed in Council's correspondence to the Presbyterian Ladies College, Sydney and dated 9th October, 1991 shall be completed to Council's satisfaction prior to the use or occupation of the building. The Schedule attached to this consent lists these specific items.
- 3. The proposed conference centre shall be upgraded to improve the level of fire safety by the provision of a fire hose reel, emergency lighting and additional fire escape doors to the requirements of Ordinance 70, Local Government Act, prior to the use or occupation of the building.
- 4. Additional separate male and female toilet closet accommodation shall be provided in acordance with the requirements of the Municipal Health Surveyor.
- Storage and disposal of trade waste shall be controlled to the satisfaction of Council at all times.
 - NOTE:- In this regard it is recommended that the applicant liaise with Council's Health and Building Department to arrange for the delivery or mobile garbage bins and to discuss collection procedures.
- 6. No incinerators are to be installed at the premises without prio Council approval. Any proposed incinerator will be required to comply with the specific requirements of Council, the State Pollution Control Commission and the Clean Air Act, 1971.

The above conditions have been imposed in the public interest; to reduce any potential environmental impact and to ensure that the proposed development complets with the provisions of the Environmental Planning and Assessment Act, 1979 and the Regulations, any environmental planning instruments applying to the subject land, and Council's Codes and Policies.

ENDORSEMENT OF DATE OF CONSENT: 29th November, 1991

NOTES:

- 1. Consent shall become effective and operate from the "Endorsement of date of consent" on this Notice, and shall lapse unless the proposed development is commenced within two years of that date. If an environmental planning instrument having the effect of prohibiting the development is made, consent shall lapse within one year from the date that instrument comes into force.
- 2. Applications for an extension of time must be made to Council price to the lapsing of consent. Such extensions are limited by the Act to 12 months. Council reserves the right to approve or refuse such applications.
- 3. Section 97(1) of the Act confers on an applicant who is dissatisfied with the determination of a consent authority, a right of appeal to the Land and Environment Court exercisable within 12 months from the date of this notice.

- 4. This Consent does not represent Building Approval nor does it imply that the plans attached to this Consent comply with the specific requirements of Ordinance 70, Local Government Act. A separate Building Application under Part XI of the Local Government Act, 1919 as amended, accompanied by plans and specifications which comply with requirements of Ordinance 70, shall be submitted to, and approved by, Council's Health and Building Department for any building pnior to the commencement of any work on site.
- 5. The proposed building, as detailed on the plans attached to this application, requires amendment to comply with the requirements of the Ordinance 70, Local Government Act 1919, as amended. In this regard it is suggested that the applicant liaise with Council's Health and Building Department prior to the preparation of plans for submission of the building application.
- As this approval relates to the use of the building, or portion of the building, for the preparation, manufacture packaging, storage and/or sale of food, such building, or portion of the building, shall be constructed in accordance witht he requirements of the Pure Food Act, 1908 and Council's Standards for Food Premises. In this regard Council's Health and Building Department is to be consulted for details relating to the fitout and the licensing required under the Local Government Act, 1919, as amended. Detailed plans and specifications of the food area fitout shall be submitted to Council and approval obtained prior to the commencement of any work.
- An application under the provisions of ordinance 55 Local Government Act, 1919, as amended, shall be submitted to, and approved by Council's Health and Building Department, prior to the erection and/or display of any advertising signs. The design, style, colour and type of any advertising signs shall have regard to the style and character of the development on the site and Council's Policy on Advertising Signs and Structures.
- 8. Portable Fire Extinguishers are required to be installed throughout the building. In this regard the developer is requested to contact Council's Health and Building Department for particulars of the type and location of the required fire extinguishers.

I.R. Power

I. R. POWER CHIEF TOWN PLANNER

Per: E

(TPCON15/17-19)

SCHEDULE OF WORKS REFERRED TO IN CONDITION 2

OF DEVELOPMENT CONSENT PERMIT No. 3110

- 1. Pursuant to the provisions of part 62 of Ordinance 70 an application in the prescribed format shall be lodged with Council for the issue of a boarding house licence. Such application shall be made to Council and approval obtained prior to occupancy.
- 2. Such premises shall be managed and used in strict accordance with Part 63 of Ordinance 70.
- 3. The subject premises shall be upgraded to meet the minimum requirements of Ordinance 70.
- 4. A early warning fire detection system presently installed within the building is to be thoroughly serviced and made operational. Such system shall be designed and installed to comply with A.S. 1670 1986.
- 5. A fire hose reel system shall be installed throughout the building incorporating JOm long hoses. Such system shall be installed so that no point in the whole building is beyond the reach of the nozzle end of a hose. The required hose reel system shall be installed to meet the requirements of Part 27 of Ordinance 70 made under the Local Government Act, 1919.
- 6. The kitchen facilities and rooms in general shall be upgraded to comply with Council's Food Premises Code and the Food Act of 1989 and Regulations made thereunder. In this regard it will be necessary to liaise with Senior Health Surveyor Mrs. Jayne Christie.
- 7. Al! exit doorways shall be identified with illuminated exit signs. Furthermore, all hallways, the two (2) stairways leading to the exits and common areas shall be illuminated with emergency lighting luminaires. Illuminated exit signs and emergency lighting luminaires in each case shall be designed and installed to comply with A.S. 2293.
- 8. All bedrooms, storage cupboards and other coums facing the egress passageways in the subject premises shall be fitted with tight fitting self-closing solid core doors.
- 9. All curtains, drapes and floor coverings shall be protected or be of a material that complies with Clause 16.19 1(b) of Ordinance 70.

(TPCON15/20)

NTHO:2030.100

Dimpalis PTY LTD Level 2, 1 Transvaal Avenue DOUBLE BAY 2028

NOTICE OF DETERMINATION OF DEVELOPMENT APPLICATION No. 1147/2006

Issued under Section 81 (1) (a) of the Environmental Planning and Assessment Act 1979
(For privacy reasons, the applicant's details only appear in the notice to the applicant)

LAND TO BE DEVELOPED:

10 Crase Place GRASMERE

LOT: 24 DP: 1086823

PROPOSED DEVELOPMENT:

Brick Stables Building

BUILDING CODE OF AUSTRALIA:

Building Classification 10A

(If the development involves a building)

DETERMINATION: Consent granted subject to conditions described below.

DATE FROM WHICH THE CONSENT OPERATES:

16/02/2007

DATE THE CONSENT EXPIRES:

11/01/2009

(unless works commenced)

DATE OF THIS DECISION:

12/01/2007

INFORMATION ATTACHED TO THIS DECISION:

- > Advice listed in Attachment A.
- > CC Advice listed in Attachment B.

Details of Conditions:

1.0 - General Requirements

(1) Approved Plans – The development must be carried out strictly in accordance with the plans prepared by Keith Lane, dated 10/2006 and numbered 1 to 3.

The development must also comply with the conditions of approval imposed by Council hereunder.

Amendments — Modifications to the approved plans and specifications requires the prior approval of the Consent Authority (Camden Council). The procedure for applying to amend the approved plans is to submit an "Amended Development Application" form pursuant to section 96 of the Environmental Planning & Assessment Act 1979.

- (2) Landscape Landscaping shall be installed prior to use/occupation of the building. Landscaping shall be protected from access by horses.
- (3) **Timber Framing** The timber frame must be constructed in accordance with the requirements of the most current edition of AS1684 'Residential Timber-frame Construction'. The applicant is advised that the wall and roof framework including bracing must be designed and anchored to withstand a wind velocity for the particular area.
- (4) **Durable Timber Selection** Timber exposed to weather which supports structural or live loads such as cantilevered balconies, posts and the like must be of natural durability, Class 1 or 2, or preservative treated to a hazard level of 3 or better in accordance with AS1684.
- (5) Sewered Areas All sullage and effluent generated by the use of the building must be connected to the sewer of the Sydney Water Corporation. The plans approved by Council must be lodged with the Corporation for concurrence prior to the commencement of work.
- (6) Building Code of Australia All works must be carried out in accordance with the requirements of the Building Code of Australia.

2.0 - Construction Certificate Requirements

The following conditions of consent shall be complied with prior to the issue of a Construction Certificate.

- (1) **88B Instrument** Prior to the issue of the construction certificate the following 88B restrictions to user shall be amended as follows;
 - i. In regard to lot 24/1086823 the restriction to user as mentioned twelfthly in the plan shall be varied to read as follows; "The Owner of any of burdened shall not permit the construction of a dwelling or parts of a dwelling outside the building envelope as indicated on the plan of the lot. Any above ground structure, not including a dwelling, which is located external to the building envelope as indicated on the plan of the lot, shall not be erected unless the structure has had the prior consent of The Council of Camden".
 - ii. In regard to lot 24/1086823 the restriction to user as mentioned eighthly in the plan shall be varied as follows;
 The restriction to user shall be extinguished and an amending easement plan and restriction on the use of the land under section 88E of The Conveyancing Act shall be created over the portion of the land where the restriction "L" is currently imposed and in accordance with the following;

The amending easement plan created under section 88E shall replace the area of the current easement "L" as marked on the plan. The amending easement plan shall detail on the plan "RESTRICTION ON THE USE OF LAND 'STP' BUFFER ZONE"

The amending easement plan shall be accompanied by a restriction to user created under section 88E worded as follows;

Terms of Restriction on the Use of Land (the new number for restriction) referred to in the above mentioned Plan.

Not to erect or suffer to permit to be erected any dwelling, dwelling house, residential flat building, rural worker's dwelling or commercial premises, within the meaning of the Environmental Planning Assessment Model Provision 1980, on any part or parts of any lot hereby burdened identified on the Plan as "STP Buffer Zone". "STP Buffer Zone" means Sewage Treatment Plan Buffer Zone.

Name of Authority empowered to Release, Vary or Modify the Easement firstly and Restrictions secondly and thirdly referred to in the above mentioned Plan. The Council of Camden

The amending instruments and easements shall be prepared by a registered surveyor and be submitted to Council, with the requests to vary the instruments, for endorsement prior to lodgement with (NSW Dept. of) Land and Property Information. Evidence of lodgement with the Land and Property Information shall be submitted to Council.

A release fee of \$ 285 (or the fee current on the day of submission to Council) must be deposited to Camden Council's Account No A.2681.402.9, together with the Amending Easement Plan, variations to

the 88B instrument and requests. Ten (10) copies of plans shall be provided that are suitable for certification by the General Manager and lodgement at Land and Property Information

(2) Salinity - The site is located in an area confirmed as having soil salinity levels that will have a cumulative damaging effect on the building over time.

The following construction inclusions shall be incorporated in the building design to reduce/prevent any detrimental affect to the building from accumulative salt deposits:

a) provide a damp proof barrier with high impact resistance to under slab in accordance with the NSW provisions of part 3.2.2.6 of the Building Code of Australia,

b) concrete strength to bored piers, floor slabs and strip footings shall be a minimum of 32mpa and vibrated, and adequately cured

 c) drainage shall be provided to the building perimeter including subsoil drainage to prevent water pondage or soil water logging in the building vicinity, and adequately cured.

d) brick work and mortar below DPC should be exposure rated,

 e) DPC material must be carried through to the face of any applied finishes. Retaining walls should be built of salinity resistant materials.

Porous pavement product such as cement and clay pavers may show permanent efflorescence and salt corrosion. The use of these products should be discussed with the manufacturer as suitable for use in a saline environment prior to installation.

3.0 - Prior To Works Commencing

The following conditions of consent shall be complied with prior to any works commencing on the construction site.

- (1) Notice of Commencement of Work Notice in the form prescribed by the Environmental Planning and Assessment Regulation 2000 shall be lodged with the Consent Authority (ie Camden Council) at least 2 days prior to commencing building works. The notice shall provide details relating to any Construction Certificate issued by a certifying authority and the appointed Principal Certifying Authority.
- (2) Construction Certificate Before Work Commences This consent does not allow site works, building or demolition works to commence, nor does it imply that the plans attached to this consent comply with the specific requirements of the Building Code of Australia. Such works

must only take place after a Principal Certifying Authority (PCA) has been appointed and a Construction Certificate has been issued.

4.0 - During Construction

The following conditions of consent shall be complied with during the construction phase.

- (1) Hours Of Operation All construction and demolition work must be restricted to between:
 - (a) 7am and 6pm Mondays to Fridays (inclusive);
 - (b) 7am to 4pm Saturdays, if construction noise is inaudible to adjoining residential properties, otherwise 8am to 4pm;
 - (c) work on Sundays and Public Holidays is prohibited.
- (2) Site Management To safeguard the local amenity, reduce noise nuisance and to prevent environmental pollution during the construction period, the following practices are to be implemented:
 - The delivery of material shall only be carried out between the hours of 7 am - 6pm Monday to Friday and between 8am - 4pm on Saturdays.
 - Stockpiles of topsoil, sand, aggregate, spoil or other material shall be kept clear of any drainage path, easement, natural watercourse, kerb or road surface and shall have measures in place to prevent the movement of such material off the site.
 - Builder's operations such as brick cutting, washing tools, concreting and bricklaying shall be confined to the building allotment. All pollutants from these activities shall be contained on site and disposed of in an appropriate manner.
 - Builder's waste must not be burnt or buried on site, nor should windblown rubbish be allowed to leave the site. All waste must be disposed of at an approved Waste Disposal Depot.
 - A waste control container shall be located on the development site.
- (3) Roofwater Destination The roof of the subject building(s) must be provided with guttering and down pipes and all stormwater conveyed to:
 - (a) rubble pits located and constructed as detailed below;

Note: Such pits must be 10 metres in length x 600mm x 600mm in size sited parallel with the ground contours and at least 3m from any building property boundary.

- (b) such other method(s) as approved by Council.
- (4) Connect Downpipes Stormwater from roof areas must be connected to a Council approved stormwater disposal system immediately after the roofing material has been fixed to the framing members. The Principal Certifying Authority must not permit construction works beyond the frame inspection stage until this work has been carried out.
- (5) Building Inspections The Principal Certifying Authority (PCA) which may be Council or an Accredited Certifier, must determine when inspections and compliance certificates are required. Where the Consent Authority (ie Camden Council) is nominated as the PCA, the following stages must be inspected and passed prior to proceeding to the subsequent stage of construction.
 - (a) Pier Holes Excavated pier holes prior to pouring of concrete.
 - (b) Slab On Ground When steel reinforcement and associated formwork has been provided prior to the slab being poured with concrete.
 - (c) Wall & Roof Framing When the wall and roof frame have been completed (with plumbing and electrical wiring installed), brickwork complete and the roof covering fixed prior to internal lining.
 - (d) Wet Area Flashing When wall and floor junctions have been flashed with an approved product prior to installation of floor/wall coverings. Wet areas include bathrooms, laundries, sanitary compartments, ensuites and the like.
 - (e) Stormwater Line-work When stormwater drainage lines have been laid and connection to a street kerb, drainage easement, or rubble pit prior to backfilling.
 - (f) Occupation Certificate (final inspection) Upon completion of the development and before occupation or commencement of use.

5.0 - Prior To Issue Of Occupation Certificate

The following conditions shall be complied with prior to the issuing of an Occupation Certificate. The issue of an "interim" Occupation Certificate may occur if the Principal Certifying Authority (PCA) is satisfied that outstanding matters will be completed within a reasonable time frame. Additional fees for the issue of interim Occupation Certificates may be applied by the PCA.

(1) Compliance with Conditions - The Principal Certifying Authority must submit a copy of the Occupation Certificate to the Consent Authority

(ie Camden Council) within seven (7) days from the date of determination and include all relevant documents and certificates that are asked for as conditions of development approval.

The use or occupation of the approved development must not commence until such time as all conditions of this development consent have been complied with. The use or occupation of the development prior to compliance with all conditions of development consent may make the applicant/developer liable to legal proceedings.

6.0 - Operational Conditions

- (1) All manure and refuse must be removed from the stables and yards DAILY.
- (2) Feed and drinking water must be placed in properly constructed containers which are not capable of being easily tipped over.
- (3) Bedding, shavings and straw must be cleaned (and provided with fresh clean bedding) DAILY. At least once a week the stable floor must be lime dusted.
- (4) The premises must be kept free from nuisance of any kind and maintained in a clean and sanitary condition at all times.
- (5) Feed and water troughs must be installed in a manner and location to avoid problems with flies, rodents, vermin, mosquito and drainage.
- (6) Horse food must be stored in approved metal containers, provided with close fitting lids.
- (7) Use Limitations The stables and land shall not be used for the adjistment of horses or animals, or for the commercial raising or training of horses/animals.

Reasons for Conditions:

- (1) To ensure that the proposed development complies with the requirements of Environmental Planning and Assessment Act 1979 and Regulations made thereto.
- (2) To prevent site works causing a nuisance to the surrounding properties and the area generally.
- (3) To ensure that the building complies with the requirements of the Building Code of Australia (BCA) and applicable Australian Standards.

(4) To ensure that the development meets the aims, objectives and requirements of Council's Local Environmental Plan, Development Control Plans and Policies which relate to the subject land.

Advice:

nil

RIGHTS OF APPEAL If you are the applicant:

You can appeal against this decision in the Land and Environment Court within 12 months of the date of this notice. You cannot appeal, however, if a Commission of Inquiry is or is to be held and the development is designated development or state significant development.

DETERMINATION REVIEW

If you are an applicant and you are dissatisfied with the determination, you may within 12 months from the date of determination, request Council, in writing, to review the determination.

PROGRAMMENT OF THE PROGRAMMENT O

SIGNED on behalf of Camden Council

> Mr N Thomson <u>DEVELOPMENT OFFICER</u> (Development Branch)

ATTACHMENT A

The following matters are included as advice as relative to this application.

to be a consistent of the second of the seco

- Section 82A of the EP&A Act 1979 provides that the applicant may request a review of this determination within twelve months of the date of the determination, following the payment of the prescribed fee.
 - Section 125 of the EP&A Act, 1979 provides that any person who contravenes or causes or permits to be contravened the conditions of this consent shall be guilty of an offence.
 - Section 125 of the EP&A Act, 1979 provides that any person who
 contravenes or causes or permits to be contravened the requirements of
 Council's Tree Preservation Policy shall be guilty of an offence.

- 4. Section 126 of the EP&A Act, 1979 provides that a person guilty of an offence against this Act shall, for every such offence, be liable to the penalty expressly imposed and if no penalty is so imposed to a penalty not exceeding 1000 penalty units and to a further daily penalty not exceeding 100 penalty units.
- The contributions required under Section 94 of the EP &A Act, 1979 are set out in the stated Contribution Plans which can be viewed at Council's Customer Service during normal business hours.
- 6. This consent does not allow site, building or demolition works to commence. Such works shall only take place after a Construction Certificate has been applied for and been issued.
- SYDNEY WATER requires the submission of stamped approved plans to their office prior to commencement of work.
- INTEGRAL ENERGY requires electrical installations to be in accordance with their standards. All enquiries relating to electrical installations should be directed to that Authority.
- TELSTRA requests that prior to any excavation commencing in connection with the approved work, contact should be made with Telstra "Cable Locations", Telephone 1100. Calls to this number are free.
- 10. A home warranty certificate must have been issued for the project prior to issue of the Construction Certificate.

ATTACHMENT B - CC Advice

- In the case of residential building work for which the Home Building Act 1989 requires there to be a contract of insurance in force in accordance with Part 6 of that Act, that such a contract of insurance is in force.
- Residential Building Work Building work that involves residential building work (within the meaning of the Home Building Act 1989) must not be carried out unless the principal certifying authority for the development to which the work relates.
 - (i) in the case of work to be done by a licensee under that Act:
 - has been informed in writing of the licensee's name and contractor licence number, and
 - is satisfied that the licensee has complied with the requirements of Part 6 of that Act, or

- (ii) in the case of work to be done by any other person:
 - has been informed in writing of the person's name and ownerbuilder permit number, or
 - has been given a declaration, signed by the owner of the land, that states that the reasonable market cost of the labour and materials involved in the work is less than the amount prescribed for the purposes of the definition of owner-builder work in section 29 of that Act.

and is given appropriate information and declarations under paragraphs (a) and (b) whenever arrangements for the doing of the work are changed in such a manner as to render out of date any information or declaration previously given under either of those paragraphs.

A certificate purporting to be issued by an approved insurer under Part 6 of the *Home Building Act 1989* that states that a person is the holder of an insurance policy issued for the purposes of that Part is, for the purposes of this clause, sufficient evidence that the person has complied with the requirements of that Part.

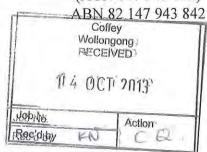
Appendix E Land Ownership Title Search Results

Phase 1 Contamination Assessment and Salinity Assessment Part Lot 24 DP1086823, 10 Crase Place, MSW

ADVANCE LEGAL SEARCHERS PTY LTD

(ACN 147 943 842)

P.O. Box 149 Yagoona NSW 2199



Telephone: +612 9644 1679 Mobile: 0412 169 809 Facsimile: +612 8076 3026 Email: alsearch@optusnet.com.au

10th October, 2013

COFFEY ENVIRONMENTS PTY LTD 118 Auburn Street, WOLLONGONG NSW 2500

Attention: Colee Quayle

RE:

10 Crase Place, Grasmere Project No: ENAUWOLL041500AA Purchase Order EWOLL-279

Current Search

Folio Identifier 24/1086823 (title attached)
DP 1086823 (plan attached)
Dated 9th October, 2013
Registered Proprietor:
COWBRIDGE HOLDINGS PTY LIMITED

Title Tree Lot 24 DP 1086823

Folio Identifier 24/1086823

Folio Identifier 102/841639

Folio Identifier 1/536077

Certificate of Title Volume 11098 Folio 150

Certificate of Title Volume 7526 Folio 122

PA 39865

Conveyance Book 2333 No. 438

Conveyance Book 2313 No. 809

Conveyance Book 2008 No. 247

Conveyance Book 1976 No. 267

Conveyance Book 1758 No. 710

Conveyance Book 1658 No. 894

Conveyance Book 1617 No. 700

Conveyance Book 1579 No. 61

Conveyance Book 1229 No. 357

Summary of proprietor(s) Lot 24 DP 1086823

Year

Proprietor

	(Lot 24 DP 1086823)
2012 - todate	Cowbridge Holdings Pty Limited
2005 - 2012	Dimpalis Pty Limited
100000000000000000000000000000000000000	(Lot 102 DP 841639)
2003 - 2005	Dimpalis Pty Limited
1994 – 2003	The University of Sydney
	(Lot 1 DP 536077)
1989 – 1994	The University of Sydney
1988 – 1989	The Minister for Family and Community Services for the Family and
	Community Services Department
1988 - 1988	Minister for Public Works
	(Lot 1 DP 536077 - Area 61 Acres 2 Roods 12 Perches -
	CTVol 11098 Fol 150)
1973 - 1988	Minister for Public Works
1969 – 1973	Commonwealth Scientific and Industrial Research Organisation (CSIRO)
	(Lot C Misc. Plan of Subdivision (O.S.) No. 9967, part of Portion 12, Parish of Camden – Areas 61 Acres 3 Roods 30 Perches – CTVol 7526 Fol 122)
1958 – 1969	Commonwealth Scientific and Industrial Research Organisation (CSIRO)
	(Lot C Misc. Plan of Subdivision (O.S.) No. 9967, part of Portion 12, Parish of Camden – Conv Bk 2333 No. 438)
1955 – 1958	Commonwealth Scientific and Industrial Research Organisation (CSIRO)
1955 – 1955	The Commonwealth of Australia
	(Lots 21 to 24, of the resubdivision of Farms 44, 15 & 14, Cawdor Estate, Parish of Camden – Area 61 Acres 2 Roods 32 Perches, with other lands – Conv Bk 2008 No. 247)
1946 - 1955	Gladys Ivy Luscombe, wife of retired hotelkeeper
1946 – 1946	Gordon Charles Luscombe, clerk
	(Lots 21 to 24, of Onslow's subdivision, of the resubdivision of Farms 44, 15 & 14, Cawdor Estate, Parish of Camden – Area 61 Acres 2 Roods 32 Perches, with other lands – Conv Bk 1976 No. 267)
1945 – 1946	Gordon Charles Luscombe, clerk
1945 – 1945	Thomas Blow, farmer

Cont.

-	(Lots 21 to 24, of Onslow's subdivision, of the resubdivision of Farms
	44, 15 & 14, Cawdor Estate, Parish of Camden – Area 61 Acres 2
	Roods 32 Perches, with other lands - Conv Bk 1758 No. 710)
1936 – 1945	Thomas Blow, farmer
1936 – 1936	William George Watson, farmer
	(Lots 21 to 24, of Onslow's subdivision, of the resubdivision of Farms
	44, 15 & 14, Cawdor Estate, Parish of Camden – Area 61 Acres 2
	Roods 32 Perches, with other lands - Conv Bk 1658 No. 894)
1933 – 1936	William George Watson, farmer
1933 – 1933	John O'Brien, farmer
	(Lots 21 to 24, of the resubdivision of Farms 44, 15 & 14, Cawdor
	Estate, Parish of Camden – Area 61 Acres 2 Roods 32 Perches, with
	other lands - Conv Bk 1617 No. 700)
1929 – 1933	John O'Brien, farmer
1929 – 1929	Frederick Rofe, grazier
	(Lots 21 to 24, of the resubdivision of Farms 44, 15 & 14, Cawdor
÷.	Estate, Parish of Camden - Area 61 Acres 2 Roods 32 Perches, with
	other lands – Conv Bk 1579 No. 61)
1929 – 1929	Frederick Rofe, grazier
	(Lots 21 to 24, of the resubdivision of Farms 44, 15 & 14, Cawdor
	Estate, Parish of Camden – Area 61 Acres 2 Roods 32 Perches, with
	other lands – Conv Bk 1229 No. 357)
1921 – 1929	Frederick Rofe, grazier
1901 – 1921	Elizabeth Willis, wife of grazier

Cadastral Records Enquiry Report

Requested Parcel: Lot 24 DP 1086823

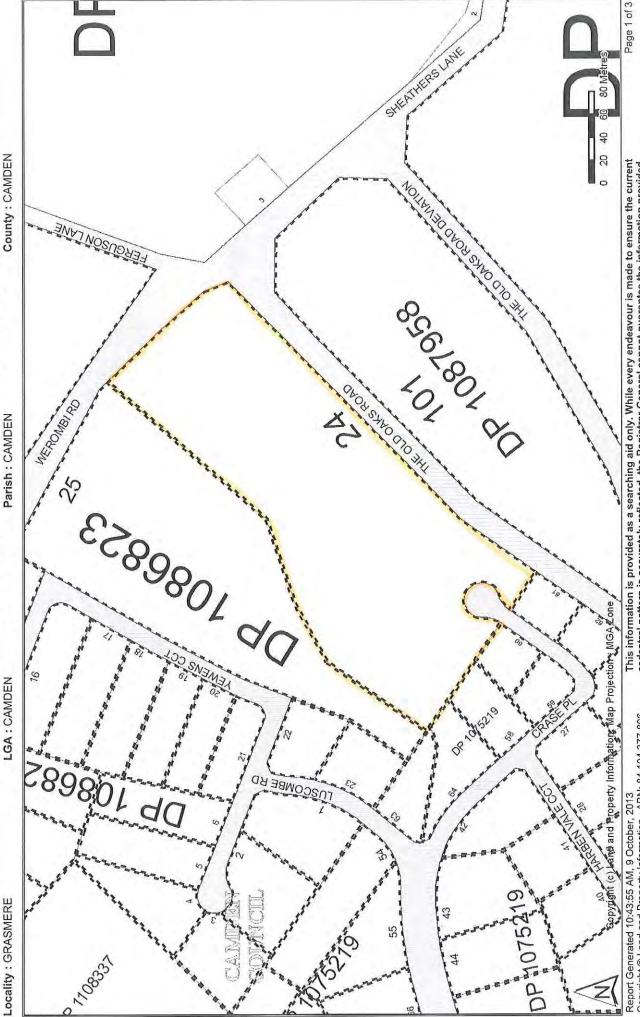
NSW Information

LGA: CAMDEN

Parish: CAMDEN

Identified Parcel: Lot 24 DP 1086823

County: CAMDEN



Report Generated 10:43:55 AM, 9 October, 2013 Copyright © Land and Property Information ABN: 84 104 377 806

This information is provided as a searching aid only. While every endeavour is made to ensure the current cadastral pattern is accurately reflected, the Registrar General cannot guarantee the information provided. For all ACTIVITY PRIOR to SEPT 2002 you must refer to the RGs Charting and Reference Maps.





Advance Legal Searchers Pty Ltd hereby certifies that the information contained in this document has been provided electronically by the Registrar General in accordance with Section 96B(2) of the Real Property Act.

Information provided through Tri-Search an approved LPINSW Information Broker

LAND AND PROPERTY INFORMATION NEW SOUTH WALES - TITLE SEARCH

FOLIO: 24/1086823

LAND

LOT 24 IN DEPOSITED PLAN 1086823
AT GRASMERE
LOCAL GOVERNMENT AREA CAMDEN
PARISH OF CAMDEN COUNTY OF CAMDEN
TITLE DIAGRAM DP1086823

FIRST SCHEDULE

COWBRIDGE HOLDINGS PTY LTD

(T AG832523)

SECOND SCHEDULE (19 NOTIFICATIONS)

- 1 RESERVATIONS AND CONDITIONS IN THE CROWN GRANT(S)
- 2 DP841639 RESTRICTION(S) ON THE USE OF LAND
- 3 DP1075537 EASEMENT FOR WATER SUPPLY PURPOSES 3 METRES WIDE
 AFFECTING THE PART OF THE LAND ABOVE DESCRIBED SHOWN SO
 BURDENED IN THE TITLE DIAGRAM
- 4 DP1086823 EASEMENT FOR DRAINAGE OF WATER VARIABLE WIDTH
 DESIGNATED (C) AFFECTING THE PART(S) OF THE LAND ABOVE
 DESCRIBED SHOWN SO BURDENED IN THE TITLE DIAGRAM
- 5 DP1086823 RESTRICTION(S) ON THE USE OF LAND VARIABLE WIDTH
 DESIGNATED (L) AS REFERRED TO AND NUMBERED (8) IN THE
 SECTION 88B INSTRUMENT
- 6 DP1086823 RESTRICTION(S) ON THE USE OF LAND AS REFERRED TO AND NUMBERED (12) IN THE SECTION 88B INSTRUMENT
- 7 DP1086823 RESTRICTION(S) ON THE USE OF LAND AS REFERRED TO AND NUMBERED (13) IN THE SECTION 88B INSTRUMENT
- 8 DP1086823 RESTRICTION(S) ON THE USE OF LAND AS REFERRED TO AND NUMBERED (14) IN THE SECTION 88B INSTRUMENT
- 9 DP1086823 RESTRICTION(S) ON THE USE OF LAND AS REFERRED TO AND NUMBERED (15) IN THE SECTION 88B INSTRUMENT
- 10 DP1086823 RESTRICTION(S) ON THE USE OF LAND AS REFERRED TO AND NUMBERED (16) IN THE SECTION 88B INSTRUMENT
- 11 DP1086823 RESTRICTION(S) ON THE USE OF LAND AS REFERRED TO AND NUMBERED (17) IN THE SECTION 88B INSTRUMENT
- 12 DP1086823 RESTRICTION(S) ON THE USE OF LAND AS REFERRED TO AND NUMBERED (18) IN THE SECTION 88B INSTRUMENT
- 13 DP1086823 RESTRICTION(S) ON THE USE OF LAND AS REFERRED TO AND NUMBERED (19) IN THE SECTION 88B INSTRUMENT
- 14 DP1086823 RESTRICTION(S) ON THE USE OF LAND AS REFERRED TO AND NUMBERED (20) IN THE SECTION 88B INSTRUMENT

END OF PAGE 1 - CONTINUED OVER

Coffey - Grasmere

PRINTED ON 9/10/2013



LAND AND PROPERTY INFORMATION NEW SOUTH WALES - TITLE SEARCH

FOLIO: 24/1086823

PAGE 2

SECOND SCHEDULE (19 NOTIFICATIONS) (CONTINUED)

15 DP1086823 RESTRICTION(S) ON THE USE OF LAND AS REFERRED TO AND NUMBERED (21) IN THE SECTION 88B INSTRUMENT

16 DP1086823 RESTRICTION(S) ON THE USE OF LAND AS REFERRED TO AND NUMBERED (22) IN THE SECTION 88B INSTRUMENT

17 DP1086823 RESTRICTION(S) ON THE USE OF LAND AS REFERRED TO AND NUMBERED (23) IN THE SECTION 88B INSTRUMENT

18 DP1086823 RESTRICTION(S) ON THE USE OF LAND DESIGNATED (X) AS REFERRED TO AND NUMBERED (24) IN THE SECTION 88B INSTRUMENT

19 DP1086823 RESTRICTION(S) ON THE USE OF LAND AS REFERRED TO AND NUMBERED (25) IN THE SECTION 88B INSTRUMENT

NOTATIONS

UNREGISTERED DEALINGS: NIL

*** END OF SEARCH ***





Advance Legal Searchers Pty Ltd hereby certifies that the information contained in this document has been provided electronically by the Registrar General.

Information provided through Tri-Search an approved LPINSW Information Broker

LAND AND PROPERTY INFORMATION NEW SOUTH WALES - HISTORICAL SEARCH

SEARCH DATE

9/10/2013 11:45AM

FOLIO: 24/1086823

First Title(s): OLD SYSTEM Prior Title(s): 102/841639

Recorded	Number	Type of Instrument	C.T. Issue
27/10/2005	DP1086823	DEPOSITED PLAN	FOLIO CREATED EDITION 1
16/3/2006 16/3/2006	AB990994 AB990997	DISCHARGE OF MORTGAGE MORTGAGE	EDITION 2
22/12/2006	AC830510	WITHDRAWAL OF CAVEAT	
11/12/2007 11/12/2007	AD628070 AD628072	DISCHARGE OF MORTGAGE MORTGAGE	EDITION 3
23/2/2012 23/2/2012	AG832522 AG832523	DISCHARGE OF MORTGAGE TRANSFER	EDITION 4

*** END OF SEARCH ***

Req:R3:8018 /Doc:DL AG832523 /Rev:28-Feb-2012 /Sts:SC.OK /Prt:09-Oct-2013 11:49 /Pgs:ALL /Seq:1 of 2 Ref:Coffey - Grasmere /Src:T TRANSFER Form: OIT Release: 4.2 **New South Wales** www.lpma.nsw.gov.au Real Property Act 1900 AG832523X PRIVACY NOTE: Section 31B of the Real Property Act 1900 (RP Act) authorises the Reg by this form for the establishment and maintenance of the Real Property Act Register. Section 96B RP Act requires that the Register is made available to any person for search upon payment of a fee, if any of Office of State Revenue STAMP DUTY NSW Treasury Office of State Revenue use only Client No: 1411509 Duty: \$10.00 Trans No: Asst details TORRENS TITLE 24/1086823 LODGED BY (B) Name, Address or DX. Telephone, and Customer Account Number if any CODES Document Hugher, 50 wyona Ave, Collection Box NSW 2092 Reference: Yewens TRANSFEROR DIMPALIS PTY LIMITED A.C.N. 074 097 340 CONSIDERATION The transferor acknowledges receipt of the consideration of \$ 637,000.00 and as regards **ESTATE** the abovementioned land transfers to the transferce an estate in fee simple (E) SHARE (F) TRANSFERRED (G) Encumbrances (if applicable): (H) TRANSFEREE COWBRIDGE HOLDINGS PTY LTD A.C.N, 078 187 550 (1) TENANCY: DATE I certify that the person(s) signing opposite, with whom Certified correct for the purposes of the Real Property Act I am personally acquainted or as to whose identity I am 1900 by the person(s) named below who signed this this instrument pursuant to the power of attorney specified. otherwise satisfied, signed this instrument in my presence. Signature of witness: Signature of attorney: Attorney's name: SEE ANNEXURE A Name of witness: Signing on behalf of: Power of attorney-Book: Address of witness: -No.: Certified correct for the purposes of the Real Property Act 1900 and executed on behalf of the corporation named below by the authorised person(s) whose signature(s) appear(s) below pursuant to the authority specified.

Compration: COWBRIDGE HOLDINGS PTY LTD A.C.N. 078 187 550 Corporation: section 127 of the Corporations Act 2001 Authority: Sole Dixctor + Secretaria Signature of authorised person: Signature of authorised person: Name of authorised person: Name of authorised person: Office held: Office held: certifies that the eNOS data relevant to this dealing has been submitted and stored under (K) The transferee eNOS ID No. Full name: Signature:

Annexure A to transfer between:

DIMPALIS PTY LIMITED A.C.N. 074 097 340 (as transferor) and COWBRIDGE HOLDINGS PTY LTD A.C.N. 078 187 550 (as transferee)

I certify that the person(s) signing opposite, with whom I am personally acquainted or as to whose identity I am otherwise satisfied, signed this instrument in my presence.

Signature of witness: | | Harrie Hall

Address of witness: L21// Cartle +lagh St.

Certified correct for the purposes of the Real Property Act 1900 by the person(s) name below who signed this instrument pursuant to the power of attorney specified.

Signature of attorney: Powfelle Attorney's name: Peter Douglas McLachlan Signing on behalf of: Dimpalis Pty Limited Power of attorney-Book: 4592 No.506

Signature of attorney: 1 Attorney's name: Toby Dylan Carter Signing on behalf of: Dimpalis Pty Limited Power of attorney-Book:4592 No. 506





Advance Legal Searchers Pty Ltd hereby certifies that the information contained in this document has been provided electronically by the Registrar General.

Information provided through Tri-Search an approved LPINSW Information Broker

LAND AND PROPERTY INFORMATION NEW SOUTH WALES - HISTORICAL SEARCH

SEARCH DATE

9/10/2013 11:46AM

FOLIO: 102/841639

First Title(s): OLD SYSTEM Prior Title(s): 1/536077

Recorded	Number	Type of Instrument	C.T. Issue
9/8/1994	DP841639	DEPOSITED PLAN	FOLIO CREATED EDITION 1
14/5/2003 14/5/2003	9603404 9603405	TRANSFER ~ MORTGAGE	EDITION 2
10/6/2004 10/6/2004	AA711828 AA711829	DISCHARGE OF MORTGAGE MORTGAGE	EDITION 3
30/8/2004	AA874904	CAVEAT	
24/1/2005	DP1075537	DEPOSITED PLAN	EDITION 4
26/10/2005	AB866435	DEPARTMENTAL DEALING	
27/10/2005 27/10/2005	AB869813 DP1086823	DEPARTMENTAL DEALING DEPOSITED PLAN	FOLIO CANCELLED RESIDUE REMAINS

*** END OF SEARCH ***





Advance Legal Searchers Pty Ltd hereby certifies that the information contained in this document has been provided electronically by the Registrar General.

Information provided through Tri-Search an approved LPINSW Information Broker

LAND AND PROPERTY INFORMATION NEW SOUTH WALES - HISTORICAL SEARCH

SEARCH DATE

9/10/2013 11:46AM

FOLIO: 1/536077

First Title(s): SEE PRIOR TITLE(S)
Prior Title(s): VOL 11098 FOL 150

Recorded	Number	Type of Instrument	C.T. Issue					
28/3/1988		TITLE AUTOMATION PROJECT	LOT RECORDED FOLIO NOT CREATED					
26/7/1988		CONVERTED TO COMPUTER FOLIO	FOLIO CREATED CT NOT ISSUED					
4/10/1988	X886454	TRANSFER ~	EDITION 1					
19/10/1988	X931654	DEPARTMENTAL DEALING	EDITION 2					
31/7/1989	Y516622 🙀	TRANSFER	EDITION 3					
9/8/1994	DP841639	DEPOSITED PLAN	FOLIO CANCELLED					

*** END OF SEARCH ***

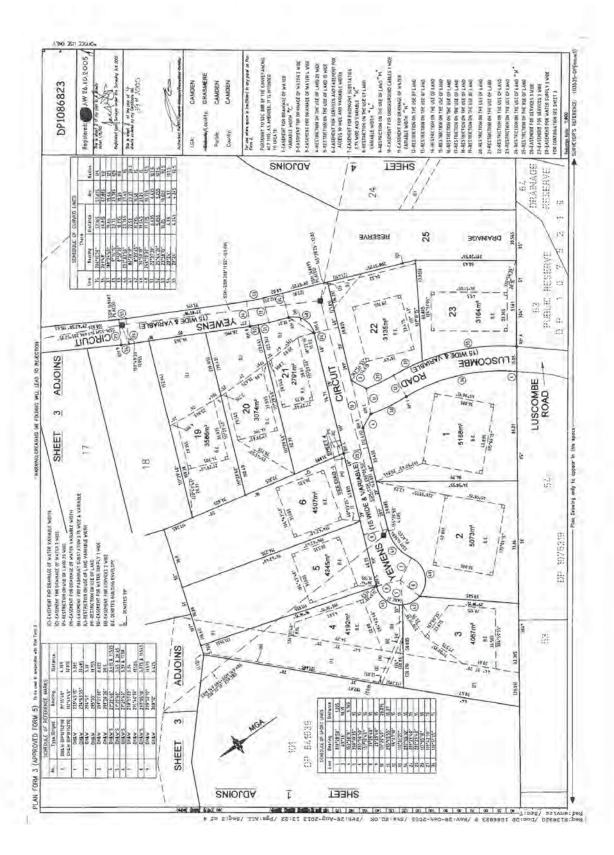
Req: R358032 /1	Doc:DL Y516622 /Rev:17-Aug-	-2010 /Sts:OK.SC /P	rt:09-0ct-20	13 11:50 /Pgs:A	LL /Seq:1 of 1
Ref:Coffey - 1	Grasmere /Src:T(j).				VS1BE22
		Anti-Con-	į		
Sagare F	Harris Fall & All		· · · · · · · · · · · · · · · · · · ·	A	-
	Correction the control of the contro				
NOW IN	FID STANE DUT	TRANSFER	tiliya.	CB 1 of	K K1/1
	OO: EHIS II.	REAL PROPERTY ACT, 1900	•	\$ 44	
	Torrens Title Reference	. II Part Only, Delete Who	e and Give Details	Location	оп
DESCRIPTION		WHOL	5	CAMDEN	
OF LAND Note (a)	IDENTIFIER 1/536077	,		CAMBEN	
			•	}	
•		-			
TRANSFEROR Note (b)	HER MOST GRACIOUS MAJES	STY OUEEN ELIZABET	THE SECOND	ON BEHALF OF	
11012 107	THE MINISTER FOR FAMILY	Y AND COMMUNITY SEL	RVICES FOR T	HE FAMILY AND	
•	COMMUNITY SERVICES DEPA				
ESTATE Note (c)	(the abovenamed TRANSFEROR) hereby acknowled transfers an estate in fee simple	wledges receipt of the consideration	not\$ 880,000.	00	
	in the land above described to the TRANSFERE	E			
TRANSFEREE Note (d)	THE WATER GETTING OF CALIN	DV			OFFICE USE ONLY
-	THE UNIVERSITY OF SYDNI		•		
ż		•			
TENANCY Note (e)	XXXXXXXXXXXXXXXXXXXXXXXXXXXXXXXXXXXXXXX				·
, PRIOR	subject to the following PRIOR ENCUMBRANC	:ES 1		***********	
ENCUMBRANCES Note (1)	2	á.		******************	
	DATE 18-7-19	89			ž
	We hereby certify this dealing to be correct for t	the purposes of the Real Property A	ct, 1900.		
EXECUTION Note (g)	Signed Printy bresence by the transferor who is	personally known to me		AS DELEGATE FOR	OR THE Amily &
	Signature of Wriness		•	COMMUNITY SER	
	Name of VAINCES IBLOCK LETTERS!			///	
(CLEAK 66 GLANTINE Address and occupation of Wilness	(2)	*****	Signature of Trans	WIND TO MAKE THE WAY
	BANGERMAN HILLS 2	1153.		us tha 144	Konsend Sing Heavand
Note (g)	Signed in my presence by the transferee who is	personally known to me	· ·	triscique.	Fox 193 Aico Spanconer
	Signature of Witness	928	9	in letter ented	croatersally croatersally eighty-hire
	Name of Virtness (BLOCK LETTERS)			faith	elgary-ame
	Address and occupation of Witness			VIOS GRANTE DI PER	988
289			f.	PETINE BUSINES	
TO BE COMPLETED	LODGED BY		CT OTHER	CATION OF DOCUMENTS	
Notes (h) and (i)	MINTE	R ELLISON	7	Herewith.	
549	S 68 PITT S	OLICITOR L	J	In L.T.O. with	
7 5-	FACSIMILE Deliver	No. (02) 285-2711 by Box: 599D			
OFFICE USE ONLY	Delivery Box Number	,		Produced by	
	Checked Passed REGIST	13	Secondary	 	
	1	3 f JUL 1989			
	Signed Extra Fee		Delivery Directions	599D.	
				3//5.	

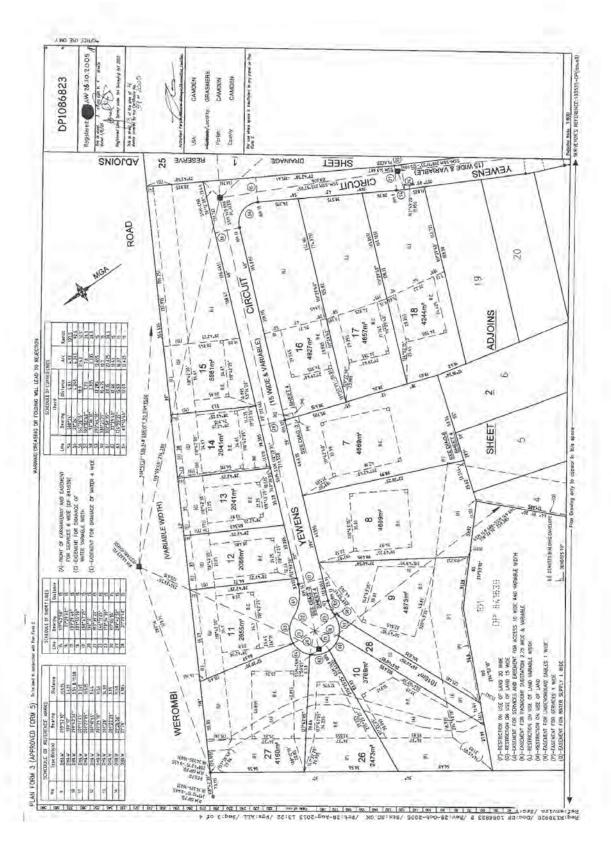
keq:R358001 /Doc:CT 11096-150 CT /Rev:04-Feb-2011 /Sts:OK.aC /Prt:09-Oct-2013 /Pgs:ALL /Seq:1 of 2 Ref:ALS /Src:T FICATE OF TITLE NEW SOUTH WALES 11098 Fol. Appln. No. 39865 Prior Title Vol. 7526 Fol. 122 CANCELLED Fol I certify that the person described in the First Schedule is the registered proprietor of the undermentioned estate in the land within described subject nevertheless to such exceptions encumbrances and interests as are shown in the Second Science AUTO FOLIO Q. L. halliver Witness Registrar General WARNING: THIS DOCUMENT MUST NOT PLAN SHOWING LOCATION OF LAND BROWNLOW RD. 48 10 ADDING TO THIS CERTIFICATE OR ANY NOTIFICATION HEREON 978 10% -R.34337 1603 (1.312 ha) Yan. Width 62 60 171 Clac. 2r. 12p. REMOVED FROM THE B EP. 159967 ESTATE AND LAND REFERRED TO ORO LAND Estate in Fee Simple in Lot 1 in Deposited Plan 536077 at Camden in the Municipality of ALTERING Camden Parish of Camden and County of Camden being part of Portion 12 granted to John Macarthur on 5-10-1825. TITLES FIRST SCHEDULE CAUTIONED AGAINST COMMONWEALTH SCIENTIFI OFFICE. SECOND SCHEDULE GRY Reservations and conditions, if any, contained in the Crown Grant above referred to. PERSONS ARE Registrar General.

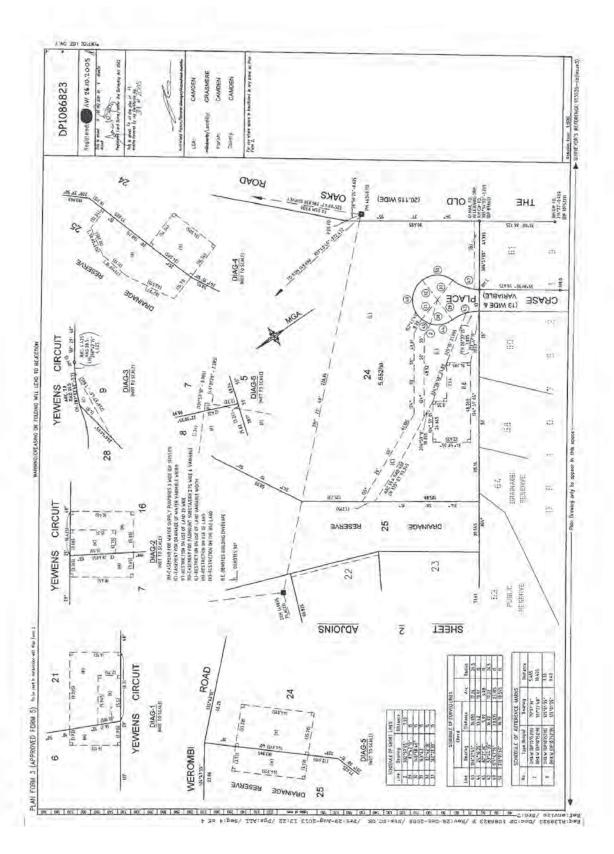
NOTE: ENTRIES RULED THROUGH AND AUTHENTICATED BY THE SEAL OF THE REGISTRAR GENERAL ARE CANCELLED.

	ne of General	Dog: C 57 4 12 0						***************************************									1	-19			1
	Signature of Registrar General	Journa		The state of the s					and the second second second			and the second									
0.00	ENTERED	1.5.1974			and the second s			CANCELLATION						the contractions are the contractions and the contractions are the contr							
	I DATE	30.1.1973.			d state of the sta															the second secon	The state of the s
	INSTRUMENT) NUMBER	N695824						Signature of Registrar General	The second secon	Jandellagen		The same of the sa		0							 - Landanian and an artist of the land and an artist of the land and artist of the land and artist of the land and artist of the land are land and artist of the land are land and are land are l
	NATURE	Transfer			The state of the s	۰		ENTERED Re			1-7-1974 6					The second secon		•			
FIRST SCHEDULE (continued)	REGISTERED PROPRIETOR						SECOND SCHEDULE (continued)	PARTICULARS	The land shown bykirm Lines (1.312hs) Var Hidth in the plan	stion is limited to a depth	of 20 neares from the surface										The second secon
	Construction of the Constr	Minister for Public Works.						INSTRUMENT NATURE : NUMBER 1 DATE	Tredesumption M869960						and the second s						AND THE RESEARCH AND THE PERSON NAMED IN COLUMN TWO IS NOT THE PERSON NAMED IN COLUMN TWO IS









Appendix F NSW EPA Online Contaminated Land Register and Online Licence Register Search Results

Phase 1 Contamination Assessment and Salinity Assessment Part Lot 24 DP1086823, 10 Crase Place, Grasmere, NSW



Healthy Environment, Healthy Community, Healthy Busines

You are here: <u>Home</u> > <u>Contaminated land</u> > <u>Record of notices</u>

Search results

Your search for:LGA: Camden Council

did not find any records in our database.

If a site does not appear on the record it may still be affected by contamination. For example:

- Contamination may be present but the site has not been regulated by the EPA under the Contaminated Land Management Act 1997 or the Environmentally Hazardous Chemicals Act 1985.
- The EPA may be regulating contamination at the site through a licence or notice under the Protection of the Environment Operations Act 1997 (POEO Act).
- Contamination at the site may be being managed under the planning process.

Search Again
Refine Search

Search TIP

To search for a specific site, search by LGA (local government area) and carefully review all sites listed.

... more search tips

More information about particular sites may be available from:

- The <u>POEO public register</u>
- The appropriate planning authority: for example, on a planning certificate issued by the local council under <u>section 149 of the Environmental Planning and Assessment</u> Act.

See What's in the record and What's not in the record.

If you want to know whether a specific site has been the subject of notices issued by the EPA under the CLM Act, we suggest that you search by Local Government Area only and carefully review the sites that are listed.

This public record provides information about sites regulated by the EPA under the Contaminated Land Management Act 1997, including sites currently and previously regulated under the Environmentally Hazardous Chemicals Act 1985. Your inquiry using the above search criteria has not matched any record of current or former regulation. You should consider searching again using different criteria. The fact that a site does not appear on the record does not necessarily mean that it is not affected by contamination. The site may have been notified to the EPA but not yet assessed, or contamination may be present but the site is not yet being regulated by the EPA. Further information about particular sites may be available from the appropriate planning authority, for example, on a planning certificate issued by the local council under section 149 of the Environmental Planning and Assessment Act. In addition the EPA may be regulating contamination at the site through a licence under the Protection of the Environment Operations Act 1997. You may wish to search the POEO public register. POEO public register.

NSW Environment Protectio

31 October 2013

List of NSW Contaminated Sites Notified to EPA as of 2 October 2013

Background

In response to 2008 amendments to the *Contaminated Land Management Act 1997* (CLM Act) clarifying the Section 60 duty to report contaminated sites, the Environment Protection Authority (EPA) has received 1,059 notifications (as of 2 October 2013) from owners or occupiers of sites where they believe the site is contaminated.

A strategy to systematically assess, prioritise and respond to these notifications has been developed by the EPA. This strategy acknowledges the EPA's obligations to make information available to the public under *Government Information (Public Access) Act 2009*.

When a site is notified to the EPA, it may be accompanied by detailed site reports where the owner has been proactive in addressing the contamination and its source. However, often there is minimal information on the nature or extent of the contamination.

For some notifications, the information indicates the contamination is securely immobilised within the site, such as under a building or carpark, and is not currently causing any offsite consequences to the community or environment. Such sites would still need to be cleaned up, but this could be done in conjunction with any subsequent building or redevelopment of the land. These sites may not require intervention under the CLM Act, but could be dealt with through the planning and development consent process.

Where indications are that the nominated site is causing actual harm to the environment or an unacceptable offsite impact (i.e. it is a "significantly contaminated site"), the EPA would apply the regulatory provisions of the CLM Act to have the responsible polluter and/or landowner investigate and remediate the site.

As such, the sites notified to the EPA and presented in the following table are at various stages of the assessment and/or remediation process. Understanding the nature of the underlying contamination, its implications and implementing a remediation program where required, can take a considerable period of time. The tables provide an indication, in relation to each nominated site, as to the management status of that particular site. Further detailed information may be available from the EPA or the responsible landowner.

The following questions and answers may assist those interested in this issue:

Frequently asked questions

What is the difference between the "List of NSW Contaminated Sites Notified to the EPA" and the "Contaminated Land: Record of Notices"?

A site will be on the <u>Contaminated Land: Record of Notices</u> only if the EPA has issued a regulatory notice in relation to the site under the <u>Contaminated Land Management Act 1997.</u>

The sites appearing on this "List of NSW contaminated sites notified to the EPA" indicate that the notifiers consider that the sites are contaminated and warrant reporting to the EPA. However, the contamination may or may not be significant enough to warrant regulation by the EPA. The EPA needs to review and, if necessary, obtain more information before it can make a determination as to whether the site warrants regulation.

Why my site appears on the list?

Your site appears on the list because of one or more of the following reasons:

- The site owner and/or the person partly or fully responsible for causing the contamination notified to the EPA about the contamination under Section 60 of the *Contaminated Land Management Act 1997*. In other words, the site owner or the "polluter" believes the site is contaminated.
- The EPA has been notified via other means and is satisfied that the site is or was contaminated.

Does the list contain all contaminated sites in NSW?

No. The list only contains contaminated sites that the EPA is aware of, with regard to its regulatory role under the CLM Act. An absence of a site from the list does not necessarily imply the site is not contaminated.

The EPA relies upon responsible parties to notify contaminated sites.

How are these notified contaminated sites managed by the EPA?

There are different ways that the EPA manages these notified contaminated sites. First, an initial assessment is carried out by the EPA. At the completion of the initial assessment, the EPA may take one or more than one of the following management approaches:

- The contamination warrants the EPA's direct regulatory intervention either under the Contaminated Land Management Act 1997 or the Protection of the Environment Operations Act 1997 (POEO Act), or both. Information about current or past regulatory action on this site can be found on EPA website.
- The contamination with respect to the current use or approved use of the site, as defined under the *Contaminated Land Management Act 1997*, is not significant enough that it warrants EPA regulation.
- The contamination does not require EPA regulation and can be managed by a planning approval process.
- The contamination is related to an operational Underground Petroleum Storage System, such as a service station or fuel depot. The contamination may be managed under the POEO Act and the Protection of the Environment Operation (Underground Petroleum Storage Systems) Regulation 2008.
- The contamination is being managed under a specifically tailored program operated by another agency (for example the Department of Industry and Investment's Derelict Mines Program).

I am the owner of a site that appears on the list. What should I do?

First of all, you should ensure the current use of the site is compatible with the site contamination. Secondly, if the site is the subject of EPA regulation, make sure you comply with the regulatory requirements, and you have considered your obligations to notify other parties who may be affected.

If you have any concerns, contact us and we may be able to offer you general advice, or direct you to accredited professionals who can assist with specific issues.

I am a prospective buyer of a site that appears on the list. What should I do?

You should seek advice from the vendor to put the contamination issue into perspective. You may need to seek independent expert advice.

The information provided in the list, particularly the EPA Site Management Class, is meant to be indicative only, and a starting point for your own assessment. Site contamination as a legacy of past site uses is not uncommon, particularly in an urbanised environment. If the contamination on a site is properly remediated or managed, it may not materially impact upon the intended future use of the site. However, each site needs to be considered in context.

List of NSW Contaminated Sites Notified to the EPA

Disclaimer

The EPA has taken all reasonable care to ensure that the information in the list of contaminated sites notified to the EPA (the list) is complete and correct. The EPA does not, however, warrant or represent that the list is free from errors or omissions or that it is exhaustive.

The EPA may, without notice, change any or all of the information in the list at any time.

You should obtain independent advice before you make any decision based on the information in the list.

The list is made available on the understanding that the EPA, its servants and agents, to the extent permitted by law, accept no responsibility for any damage, cost, loss or expense incurred by you as a result of:

- 1. any information in the list; or
- 2. any error, omission or misrepresentation in the list; or
- 3. any malfunction or failure to function of the list;
- 4. without limiting (2) or (3) above, any delay, failure or error in recording, displaying or updating information.

THE EPA Site Management Class	Explanation
Α	The contamination of this site is being assessed by the EPA. Sites which have yet to be determined as significant enough to warrant regulation may result in no further regulation under the <i>Contaminated Land Management Act 1997</i> .
В	The EPA is awaiting further information to progress its initial assessment of this site.
С	The contamination of this site is or was regulated under the Contaminated Land Management Act 1997. Information about current or past regulatory action on this site can be found on the EPA website (www.epa.nsw.gov.au) - Environmental Issues - Contaminated Land - Record of EPA notices.
D	The contamination of this site is or was regulated under the <i>Protection of the Environment Operations Act 1997</i> . Information about current or past regulatory action on this site can be found on the EPA website (www.epa.nsw.gov.au) - Environmental Issues - Environment Protection Licences - POEO public register.
E	This is a premises with an operational Underground Petroleum Storage System, such as a service station or fuel depot. The contamination of this site is managed under the <i>Protection of the Environment Operations Act 1997</i> and the Protection of the Environment Operations (Underground Petroleum Storage Systems) Regulation 2008.
F	The contamination of this site is managed by a planning approval process. The consent authority is either the local council or a government agency, such as the Department of Planning.
G	Based on the information made available to the EPA to date, the contamination of this site is considered by the EPA to be not significant enough to warrant regulatory intervention under the <i>Contaminated Land Management Act 1997</i>
Н	Initial assessment completed. The contamination of this site is to be regulated by the EPA

Suburb/City	Site Description	Site Address	cansed the	Received	Assessment	Management
Glen Innes (see	Telstra Depot, Lambeth	196 I ambath Straat	Laifi and local	\ \ \	Completed	ď
Olembre 1)	Others Organisa	70 One of Western Client	Oliciassilled	50-	Collipieted	ء د
Glenbrook	Caltex Service Station	78 Great Western Hwy	Service Station	Yes	In progress	8
Glendale	Former Service Station	334-342 Lake Road	Unclassified	yes	Completed	ß
Glendale	Shell Service Station	593 Main Road	Service Station	Yes	In progress	А
Glendale	Woolworths Service Station	Stockland Drive	Service Station	Yes	In progress	А
Glendenning	Mobil Service Station	1 Dublin Street	Service Station	Yes	In progress	А
	Glenorie Caltex Service					
Glenorie	Station	912 Old Northern Road	Service Station	Yes	In Progress	А
Gloucester	Caltex Service Station	141 Church Street	Service Station	Yes	In progress	В
Goonellabah	Invercauld Road Cattle Dip	161 Invercauld Road	Cattle Dip	No	In Progress	AC
		Corner Merinee Road and Bowen				
Gosford	Mobil Depot	Crescent	Other Petroleum	Yes	In progress	В
Gosford West	Caltex Service Station	283 Manns Rd	Service Station	Yes	In progress	В
Gosford West	Caltex Service Station	30a Pacific Hwy	Service Station	yes	In Progress	В
Goulburn	Caltex Service Station	13 Sloane St	Service Station	Yes	In progress	В
Goulburn	Caltex Service Station	315 Auburn St	Service Station	Yes	In progress	В
Goulburn	Caltex Service Station	68 Goldsmith St	Service Station	Yes	In progress	В
Goulburn	Caltex Service Station	72-74 Clinton St	Service Station	Yes	In progress	В
Goulburn	Former Goulburn Gasworks	1 Blackshaw Road	Gasworks	yes	Completed	O
Goulburn	Former Mobil Service Station	422-426 Auburn Street	Service Station	Yes	Completed	Ш
	Former Shell Autoport	Corner Bruce Street and Lagoon				
Goulburn	Service Station	Street	Service Station	Yes	In Progress	4
Goulburn	Goulburn Tannery	13 Gibson Street	Other Industry	No	In Progress	Α
Goulburn	Mobil Depot	23 Braidwood Road	Other Petroleum	No	In Progress	В
Goulburn	Mobil Service Station	129 Lagoon Street	Service Station	Yes	Completed	C
		Corner Clinton and Cowper				
Goulburn	Shell Service Station	Streets	Service Station	Yes	In Progress	В
Grafton	BP Service Station	58 Fitzroy Street	Service Station	Yes	In progress	А
Grafton	Caltex Service Station	179 Prince St	Service Station	Yes	In progress	В
Grafton	Caltex Service Station	72 Swallow Road	Service Station	Yes	In progress	В
Grafton	Caltex Service Station	Corner Villiers St and Fitzroy St	Service Station	yes	Completed	ව
Grafton	Former BP Service Station	202 Queen Street	Service Station	Yes	In progress	А
Grafton	Former service station site	161 Turf Street	Other Petroleum	Yes	In progress	В

(2)		Site Address	caused the	Received	Assessment	Management
Grafton	Former Shell Depot	12 Milton Street	Other Petroleum	Yes	In Progress	A
Grafton	Grafton Depot (Reliance Petroleum)	13 Orara Street	Other Petroleum	Yes	In progress	_ ⋖
Grafton	Grafton Works Depot	26-28 Bruce St	Other Petroleum	Yes	In progress	4
Grafton	Mobil Depot	2-16 Bruce Street	Other Petroleum	Yes	Completed	ш
	Shell Coles Express Service					
Grafton	Station	91 Bent Street	Service Station	Yes	Completed	ш
		75 - 77 Fitzroy Street Cnr of Duke				
Grafton	Woolworths Petrol	Street	Service Station	yes	In Progress	A
Grafton South	Caltex Service Station	Pacific Hwy Cnr Gwyder Hwy	Service Station	Yes	In progress	В
Granville	7-Eleven Service Station	154-160 Parramatta Road	Service Station	Yes	Completed	ව
Granville	Australand	15-17 Berry St	Other Industry	Yes	Completed	止
Granville	Caltex Service Station	144 Parramatta Rd	Service Station	Yes	In progress	В
Granville	Evans Deacon Ind	2B Factory St	Other Industry	No	Completed	C
Granville	Old Granville Depot	23 Elizabeth Street	Unclassified	yes	Completed	9
Greenacre		77 Roberts Rd	Service Station	Yes	In progress	В
Greenacre	Former Plating Works	12 Claremont Street	Unclassified	No	Completed	Э
Greenacre	Mobil Service Station	301-313 Hume Highway	Service Station	Yes	In progress	А
Grenfell	Former SRA Fuel Depot	Grafton Street	Other Petroleum	Yes	Completed	ව
Grenfell	Grenfell Gasworks	Corner Gooloogong Road & Bourks Street	Gasworks	°Z	Completed	ග
Greta		112-114 High Street	Other Industry	Yes	Completed	O
Greta	Former landfill	Hollingshed Road	Landfill	No	Completed	Ŋ
Greta	Shell Coles Express Service Station	122 New England Highway	Service Station	Yes	Completed	Ш
Greystanes	Mobil Service Station	73 Ettalong Road	Service Station	Yes	In progress	В
Griffith	BP Service Station	81 Banna Avenue	Service Station	Yes	In progress	⋖
Griffith	Caltex Service Station	2-4 Mackay Ave	Service Station	Yes	In progress	В
Griffith	Caltex Service Station	32-34 Mackay Ave	Service Station	Yes	In progress	В
Griffith	Landmark Fertiliser Storage	2 - 8 Jensen Road	Chemical Industry	Yes	In progress	Δ.
Griffith	Mobil Depot	30 Banna Avenue	Other Petroleum	Yes	In progress	⋖
Griffith	Mobil Depot	Griffith Airport	Other Petroleum	Yes	In progress	В
Griffith	Murrumbidgee Irrigation Depot	55-77 Banna Avenue	Other Industry	yes	Completed	ВG

Notices Issued Under the Protection of the Environment Operations Act

		Environment Operations Act			
	Name	Location	Туре		Issued date
	A.C.N. 090 135 836 PTY LTD	MARALLAN PARK	s.91 Clean Up Notice	Issued	27-Mar-03
	A.C.N. 090 135 836 PTY LTD	MARALLAN PARK	s.91 Clean Up Notice	Issued	4-Apr-03
	A.C.N. 090 135 836 PTY LTD	MARALLAN PARK	s.91 Clean Up Notice	Issued	17-Apr-03
	A.C.N. 090 135 836 PTY LTD A.C.N. 090 135 836 PTY LTD	MARALLAN PARK	s.91 Clean Up Notice	Issued	19-May-03 17-Nov-03
	A.C.N. 090 135 836 PTY LTD	MARALLAN PARK MARALLAN PARK	s.91 Clean Up Notice s.80 Surrender of a Licence	Issued Issued	25-May-04
	AGL UPSTREAM INVESTMENTS PTY	INDICALLAIN FAICK	S.00 Surrender of a Licence	issueu	25-Way-0-
1024313	LIMITED AGL UPSTREAM INVESTMENTS PTY	RAY BEDDOE TREATMENT PLANT	s.58 Licence Variation	Issued	16-Jan-03
1063922		RAY BEDDOE TREATMENT PLANT	s.58 Licence Variation	Issued	12-Sep-06
1078463		RAY BEDDOE TREATMENT PLANT	s.58 Licence Variation	Issued	5-Dec-07
1088678		RAY BEDDOE TREATMENT PLANT	s.58 Licence Variation	Issued	9-Sep-08
1103759		RAY BEDDOE TREATMENT PLANT	a 90 Surrondor of a License	logued	3-Jul-09
	BORAL BRICKS PTY LTD		s.80 Surrender of a Licence s.58 Licence Variation	Issued Issued	27-Jun-02
	BORAL BRICKS PTY LTD	BORAL BRICKS PTY LTD BORAL BRICKS PTY LTD	s.58 Licence Variation	Issued	22-Sep-04
	BORAL BRICKS PTY LTD	BORAL BRICKS PTY LTD	s.58 Licence Variation	Issued	20-Jan-05
	BORAL BRICKS PTY LTD	BORAL BRICKS PTY LTD	s.58 Licence Variation	Issued	5-Sep-0
	BORAL BRICKS PTY LTD	BORAL BRICKS PTY LTD	s.58 Licence Variation	Issued	28-Aug-06
	BORAL BRICKS PTY LTD	BORAL BRICKS PTY LTD	s.58 Licence Variation	Issued	19-Sep-07
	BORAL BRICKS PTY LTD	BORAL BRICKS PTY LTD	s.58 Licence Variation	Issued	15-Nov-07
	BORAL BRICKS PTY LTD	BORAL BRICKS PTY LTD	s.58 Licence Variation	Issued	23-Jan-12
	BORAL BRICKS PTY LTD	BORAL BRICKS PTY LTD	s.58 Licence Variation	Issued	6-Feb-13
	BORAL RESOURCES (NSW) PTY LTD	BORAL CONCRETE	s.58 Licence Variation	Issued	15-Aug-0
	CAMDEN COUNCIL	WATERWAYS OF CAMDEN LOCAL	s.58 Licence Variation	Issued	4-Nov-02
		GOVERNMENT AREA WATERWAYS OF CAMDEN LOCAL			
	CAMDEN COUNCIL	GOVERNMENT AREA	s.58 Licence Variation	Issued	20-Feb-12
	CONCRITE PTY LTD	CONCRITE PTY LTD	s.58 Licence Variation	Approved	6-Feb-0
1002885	CONCRITE PTY LTD	CONCRITE PTY LTD TURNER ROAD PRECINCT LANDS	s.58 Licence Variation	Issued	8-Feb-01
l I	DART WEST DEVELOPMENTS PTY	OWNED BY SEKISUI HOUSE AUSTRALIA	- 00 0	la a consid	d lum da
1128724 1516849	Domenic Signoretti	HOLDINGS PTY LTD 95 Colonel Pye Drive	s.80 Surrender of a Licence s.91 Clean Up Notice	Issued Issued	1-Jun-11 4-Oct-13
1310043	Domenie dignoretti	JACKS GULLY WASTE MANAGEMENT	3.51 Olcan op Notice	133404	4-001-10
1036726	EDL LFG (NSW) PTY LTD	CENTRE	s.58 Licence Variation	Issued	24-Jun-04
		JACKS GULLY WASTE MANAGEMENT			
	EDL LFG (NSW) PTY LTD	CENTRE	s.58 Licence Variation	Issued	13-Jul-06
	GQ PRODUCTS PTY LIMITED	WHITE LODGE / SPRINGS ROAD	s.58 Licence Variation	Issued	25-Jul-02
	GQ PRODUCTS PTY LIMITED	WHITE LODGE / SPRINGS ROAD	s.58 Licence Variation	Issued	30-Jun-09
	HANDY CRETE (NSW) PTY LTD		s.58 Licence Variation	Issued	10-Aug-0
	HANDY CRETE (NSW) PTY LTD		s.80 Surrender of a Licence	Issued	20-Jan-04
1035465		HALLINANS PTY LTD	s.58 Licence Variation	Issued	19-Mar-04
1095376	HI-QUALITY WASTE MANAGEMENT PTY LTD	HALLINANS PTY LTD	s.58 Licence Variation	Issued	17-Feb-09
1099072	HI-QUALITY WASTE MANAGEMENT PTY	HALLINANS PTY LTD	s.58 Licence Variation	Issued	31-Mar-09
	HI-QUALITY WASTE MANAGEMENT PTY	HALLINANS PTY LTD	s.91 Clean Up Notice	Issued	10-Feb-10
	HI-QUALITY WASTE MANAGEMENT PTY		·		
	HI-QUALITY WASTE MANAGEMENT PTY	HALLINANS PTY LTD	s.91 Clean Up Notice	Issued	9-Mar-10
1112249					
	LTD HI-QUALITY WASTE MANAGEMENT PTY	HALLINANS PTY LTD	s.110 Variation of Clean Up Notice	Issued	10-Mar-10
1112260	HI-QUALITY WASTE MANAGEMENT PTY LTD	HALLINANS PTY LTD HALLINANS PTY LTD	s.110 Variation of Clean Up Notice s.58 Licence Variation	Issued	10-Mar-10 21-Jun-10
1112260 1118231	HI-QUALITY WASTE MANAGEMENT PTY LTD HI-QUALITY WASTE MANAGEMENT PTY LTD		·		
1112260 1118231 1121730	HI-QUALITY WASTE MANAGEMENT PTY LTD HI-QUALITY WASTE MANAGEMENT PTY LTD HI-QUALITY WASTE MANAGEMENT PTY LTD	HALLINANS PTY LTD	s.58 Licence Variation	Issued	21-Jun-10 20-Aug-10
1112260 1118231 1121730 1503776	HI-QUALITY WASTE MANAGEMENT PTY LTD HI-QUALITY WASTE MANAGEMENT PTY LTD HI-QUALITY WASTE MANAGEMENT PTY LTD HI-QUALITY WASTE MANAGEMENT PTY LTD	HALLINANS PTY LTD HALLINANS PTY LTD	s.58 Licence Variation s.58 Licence Variation	Issued	21-Jun-1(
1112260 1118231 1121730 1503776	HI-QUALITY WASTE MANAGEMENT PTY LTD HI-QUALITY WASTE MANAGEMENT PTY LTD HI-QUALITY WASTE MANAGEMENT PTY LTD HI-QUALITY WASTE MANAGEMENT PTY LTD HI-QUALITY WASTE MANAGEMENT PTY	HALLINANS PTY LTD HALLINANS PTY LTD HALLINANS PTY LTD	s.58 Licence Variation s.58 Licence Variation s.58 Licence Variation	Issued Issued Issued	21-Jun-10 20-Aug-10 11-Feb-1
1112260 1118231 1121730 1503776 1507951	HI-QUALITY WASTE MANAGEMENT PTY LTD HI-QUALITY WASTE MANAGEMENT PTY	HALLINANS PTY LTD HALLINANS PTY LTD HALLINANS PTY LTD HALLINANS PTY LTD	s.58 Licence Variation s.58 Licence Variation s.58 Licence Variation s.96 Prevention Notice	Issued Issued Issued	21-Jun-1(20-Aug-1(11-Feb-1) 9-Mar-1; 17-Aug-1;
1112260 1118231 1121730 1503776 1507951 11/09/2012 9:50	HI-QUALITY WASTE MANAGEMENT PTY LTD HI-QUALITY WASTE MANAGEMENT PTY	HALLINANS PTY LTD	s.58 Licence Variation s.58 Licence Variation s.58 Licence Variation s.96 Prevention Notice s.110 Variation of Prevention Notice Penalty Notice	Issued Issued Issued Issued Issued Withdrawn	21-Jun-10 20-Aug-10 11-Feb-11 9-Mar-12 17-Aug-12
1112260 1118231 1121730 1503776 1507951 11/09/2012 9:50 13/09/2012 11:45	HI-QUALITY WASTE MANAGEMENT PTY LTD HI-QUALITY WASTE MANAGEMENT PTY	HALLINANS PTY LTD	s.58 Licence Variation s.58 Licence Variation s.58 Licence Variation s.96 Prevention Notice s.110 Variation of Prevention Notice Penalty Notice Penalty Notice	Issued Issued Issued Issued Issued Withdrawn Withdrawn	21-Jun-10 20-Aug-10 11-Feb-1 9-Mar-12 17-Aug-12 11-Sep-12
1112260 1118231 1121730 1503776 1507951 11/09/2012 9:50 13/09/2012 11:45 18/12/2012 10:45	HI-QUALITY WASTE MANAGEMENT PTY LTD HI-QUALITY WASTE MANAGEMENT PTY	HALLINANS PTY LTD	s.58 Licence Variation s.58 Licence Variation s.58 Licence Variation s.96 Prevention Notice s.110 Variation of Prevention Notice Penalty Notice Penalty Notice Penalty Notice	Issued Issued Issued Issued Issued Withdrawn Withdrawn Issued	21-Jun-11 20-Aug-11 11-Feb-1 9-Mar-1: 17-Aug-1: 11-Sep-1: 13-Sep-1: 18-Dec-1:
1112260 1118231 1121730 1503776 1507951 11/09/2012 9:50 13/09/2012 11:45 18/12/2012 10:45	HI-QUALITY WASTE MANAGEMENT PTY LTD	HALLINANS PTY LTD	s.58 Licence Variation s.58 Licence Variation s.58 Licence Variation s.96 Prevention Notice s.110 Variation of Prevention Notice Penalty Notice Penalty Notice Penalty Notice s.79 Suspension of a Licence	Issued Issued Issued Issued Issued Withdrawn Withdrawn Issued Issued	21-Jun-10 20-Aug-10 11-Feb-11 9-Mar-12 17-Aug-12 11-Sep-12 13-Sep-12 18-Dec-12
1112260 1118231 1121730 1503776 1507951 11/09/2012 9:50 13/09/2012 11:45 18/12/2012 10:45 1504950 1504687	HI-QUALITY WASTE MANAGEMENT PTY LTD J. P. HAINES PLUMBING PTY. LIMITED	HALLINANS PTY LTD Marylands	s.58 Licence Variation s.58 Licence Variation s.58 Licence Variation s.96 Prevention Notice s.110 Variation of Prevention Notice Penalty Notice Penalty Notice Penalty Notice s.79 Suspension of a Licence s.91 Clean Up Notice	Issued Issued Issued Issued Issued Withdrawn Withdrawn Issued Issued Issued	21-Jun-10 20-Aug-10 11-Feb-1 9-Mar-12 17-Aug-12 11-Sep-12 18-Dec-12 10-Jan-13 27-Apr-12
1112260 1118231 1121730 1503776 1507951 11/09/2012 9:50 13/09/2012 11:45 18/12/2012 10:45 1504950 1504687 1022049	HI-QUALITY WASTE MANAGEMENT PTY LTD J. P. HAINES PLUMBING PTY. LIMITED KARYATES ENTERPRISE PTY LIMITED	HALLINANS PTY LTD KARYATES ENTERPRISE PTY LIMITED	s.58 Licence Variation s.58 Licence Variation s.58 Licence Variation s.96 Prevention Notice s.110 Variation of Prevention Notice Penalty Notice Penalty Notice Penalty Notice s.79 Suspension of a Licence s.91 Clean Up Notice s.58 Licence Variation	Issued Issued Issued Issued Issued Withdrawn Withdrawn Issued Issued Issued Issued Issued Issued	21-Jun-10 20-Aug-10 11-Feb-1 9-Mar-12 17-Aug-12 11-Sep-12 13-Sep-12 18-Dec-12 10-Jan-13 27-Apr-12
1112260 1118231 1121730 1503776 1507951 11/09/2012 9:50 13/09/2012 11:45 18/12/2012 10:45 1504687 1022049 1089258	HI-QUALITY WASTE MANAGEMENT PTY LTD J. P. HAINES PLUMBING PTY. LIMITED KARYATES ENTERPRISE PTY LIMITED	HALLINANS PTY LTD MARYIANGS MARYATES ENTERPRISE PTY LIMITED KARYATES ENTERPRISE PTY LIMITED	s.58 Licence Variation s.58 Licence Variation s.58 Licence Variation s.58 Licence Variation s.96 Prevention Notice s.110 Variation of Prevention Notice Penalty Notice Penalty Notice Penalty Notice s.79 Suspension of a Licence s.91 Clean Up Notice s.58 Licence Variation s.58 Licence Variation	Issued Issued Issued Issued Issued Withdrawn Withdrawn Issued Issued Issued Issued Issued Issued Issued	21-Jun-11 20-Aug-11 11-Feb-1 9-Mar-1: 17-Aug-1: 11-Sep-1: 13-Sep-1: 10-Jan-1: 27-Apr-1: 12-Nov-0: 24-Jun-0:
1112260 1118231 1121730 1503776 1507951 11/09/2012 9:50 13/09/2012 11:45 18/12/2012 10:45 1504950 1504687 1022049 1089258 1107081	HI-QUALITY WASTE MANAGEMENT PTY LTD LTD HI-QUALITY WASTE MANAGEMENT PTY LTD	HALLINANS PTY LTD Marylands KARYATES ENTERPRISE PTY LIMITED KARYATES ENTERPRISE PTY LIMITED KARYATES ENTERPRISE PTY LIMITED	s.58 Licence Variation s.58 Licence Variation s.58 Licence Variation s.96 Prevention Notice s.110 Variation of Prevention Notice Penalty Notice Penalty Notice Penalty Notice Penalty Notice s.79 Suspension of a Licence s.91 Clean Up Notice s.58 Licence Variation s.58 Licence Variation s.58 Licence Variation	Issued Issued Issued Issued Issued Withdrawn Withdrawn Issued Issued Issued Issued Issued Issued Issued Issued	21-Jun-10 20-Aug-10 11-Feb-11 9-Mar-12 17-Aug-12 11-Sep-12 13-Sep-12 10-Jan-13 27-Apr-12 12-Nov-02 24-Jun-00 19-Oct-03
1112260 1118231 1121730 1503776 1507951 11/09/2012 9:50 13/09/2012 11:45 18/12/2012 10:45 1504950 1504687 1022049 1089258 1107081 1504624	HI-QUALITY WASTE MANAGEMENT PTY LTD J. P. HAINES PLUMBING PTY. LIMITED KARYATES ENTERPRISE PTY LIMITED	HALLINANS PTY LTD MARYIANGS MARYATES ENTERPRISE PTY LIMITED KARYATES ENTERPRISE PTY LIMITED	s.58 Licence Variation s.58 Licence Variation s.58 Licence Variation s.58 Licence Variation s.96 Prevention Notice s.110 Variation of Prevention Notice Penalty Notice Penalty Notice Penalty Notice s.79 Suspension of a Licence s.91 Clean Up Notice s.58 Licence Variation s.58 Licence Variation	Issued Issued Issued Issued Issued Withdrawn Withdrawn Issued Issued Issued Issued Issued Issued Issued	21-Jun-10 20-Aug-10 11-Feb-11 9-Mar-12 17-Aug-12 11-Sep-12 13-Sep-12 10-Jan-13 27-Apr-12 12-Nov-02 24-Jun-03 29-Mar-12
1112260 1118231 1121730 1503776 1507951 11/09/2012 9:50 13/09/2012 11:45 18/12/2012 10:45 1504950 1504687 1022049 1089258 1107081 1504624 1056334	HI-QUALITY WASTE MANAGEMENT PTY LTD J. P. HAINES PLUMBING PTY. LIMITED KARYATES ENTERPRISE PTY LIMITED	HALLINANS PTY LTD Marylands KARYATES ENTERPRISE PTY LIMITED	s.58 Licence Variation s.58 Licence Variation s.58 Licence Variation s.96 Prevention Notice s.110 Variation of Prevention Notice Penalty Notice Penalty Notice Penalty Notice s.79 Suspension of a Licence s.91 Clean Up Notice s.58 Licence Variation s.58 Licence Variation s.58 Licence Variation s.58 Licence Variation	Issued Issued Issued Issued Issued Withdrawn Withdrawn Issued Issued Issued Issued Issued Issued Issued Issued Issued	21-Jun-11 20-Aug-11 11-Feb-1 9-Mar-12 17-Aug-12 11-Sep-12 13-Sep-12 10-Jan-12 27-Apr-12 12-Nov-02 24-Jun-01 19-Oct-01
1112260 1118231 1121730 1503776 1507951 11/09/2012 9:50 13/09/2012 11:45 18/12/2012 10:45 1504687 1022049 1089258 1107081 1504624 1056334 1072540	HI-QUALITY WASTE MANAGEMENT PTY LTD J. P. HAINES PLUMBING PTY. LIMITED KARYATES ENTERPRISE PTY LIMITED KOOLA PETROLEUM PTY LTD	HALLINANS PTY LTD KARYATES ENTERPRISE PTY LIMITED KOALA DEPOT	s.58 Licence Variation s.58 Licence Variation s.58 Licence Variation s.96 Prevention Notice s.110 Variation of Prevention Notice Penalty Notice Penalty Notice Penalty Notice s.79 Suspension of a Licence s.91 Clean Up Notice s.58 Licence Variation	Issued Issued Issued Issued Issued Withdrawn Withdrawn Issued	21-Jun-1: 20-Aug-1: 11-Feb-1 9-Mar-1: 17-Aug-1: 13-Sep-1: 18-Dec-1: 27-Apr-1: 12-Nov-0: 24-Jun-0: 19-Oct-0: 29-Jun-0: 29-Jun-0:
1112260 1118231 1121730 1503776 1507951 11/09/2012 9:50 13/09/2012 11:45 18/12/2012 10:45 1504950 1504687 1022049 1089258 1107081 1504624 1056334 1072540 1097581	HI-QUALITY WASTE MANAGEMENT PTY LTD J. P. HAINES PLUMBING PTY. LIMITED KARYATES ENTERPRISE PTY LIMITED KOOLA PETROLEUM PTY LTD	HALLINANS PTY LTD Marylands KARYATES ENTERPRISE PTY LIMITED KOALA DEPOT KOALA DEPOT	s.58 Licence Variation s.58 Licence Variation s.58 Licence Variation s.96 Prevention Notice s.110 Variation of Prevention Notice Penalty Notice Penalty Notice Penalty Notice s.79 Suspension of a Licence s.91 Clean Up Notice s.58 Licence Variation	Issued Issued Issued Issued Issued Withdrawn Withdrawn Issued	21-Jun-1: 20-Aug-1: 11-Feb-1: 9-Mar-1: 17-Aug-1: 11-Sep-1: 13-Sep-1: 10-Jan-1: 27-Apr-1: 12-Nov-0: 24-Jun-0: 19-Oct-0: 29-Mar-1: 13-Apr-0: 29-Jun-0: 11-Feb-0:
1112260 1118231 1121730 1503776 1507951 11/09/2012 9:50 13/09/2012 11:45 18/12/2012 10:45 1504950 1504687 1022049 1089258 1107081 1504624 1056334 1072540 1097581 1110277	HI-QUALITY WASTE MANAGEMENT PTY LTD AI-QUALITY WASTE MANAGEMENT PTY LTD LTD HI-QUALITY WASTE MANAGEMENT PTY LTD LTD KARYATES ENTERPRISE PTY LIMITED KOALA PETROLEUM PTY LTD KOALA PETROLEUM PTY LTD	HALLINANS PTY LTD Marylands KARYATES ENTERPRISE PTY LIMITED KOALA DEPOT KOALA DEPOT KOALA DEPOT KOALA DEPOT KOALA DEPOT KOALA DEPOT	s.58 Licence Variation s.58 Licence Variation s.58 Licence Variation s.96 Prevention Notice s.110 Variation of Prevention Notice Penalty Notice Penalty Notice Penalty Notice Penalty Notice s.79 Suspension of a Licence s.79 Suspension of a Licence s.58 Licence Variation	Issued Issued Issued Issued Issued Withdrawn Withdrawn Issued	21-Jun-11 20-Aug-11 11-Feb-1 9-Mar-1: 17-Aug-1: 11-Sep-1: 18-Dec-1: 10-Jan-1: 27-Apr-1: 12-Nov-0: 24-Jun-0: 19-Oct-0: 29-Mar-1: 13-Apr-0
1112260 1118231 1121730 1503776 1507951 11/09/2012 9:50 13/09/2012 11:45 18/12/2012 10:45 1504950 1504687 1022049 1089258 1107081 1504624 1056334 1072540 1097581 1110277 1502883	HI-QUALITY WASTE MANAGEMENT PTY LTD J. P. HAINES PLUMBING PTY. LIMITED KARYATES ENTERPRISE PTY LIMITED KOALA PETROLEUM PTY LTD KOALA PETROLEUM PTY LTD KOALA PETROLEUM PTY LTD	HALLINANS PTY LTD Marylands KARYATES ENTERPRISE PTY LIMITED KOALA DEPOT KOALA DEPOT KOALA DEPOT KOALA DEPOT	s.58 Licence Variation s.58 Licence Variation s.58 Licence Variation s.96 Prevention Notice s.110 Variation of Prevention Notice Penalty Notice Penalty Notice Penalty Notice Penalty Notice s.79 Suspension of a Licence s.91 Clean Up Notice s.58 Licence Variation	Issued Issued Issued Issued Issued Withdrawn Withdrawn Issued	21-Jun-11 20-Aug-11 11-Feb-1 9-Mar-1: 17-Aug-1: 11-Sep-1: 13-Sep-1: 10-Jan-1: 27-Apr-1: 12-Nov-0: 24-Jun-0: 19-Oct-0: 29-Mar-1: 13-Apr-0: 29-Jun-0: 11-Feb-0: 26-Feb-1: 8-Dec-1:
1112260 1118231 1121730 1503776 1507951 11/09/2012 9:50 13/09/2012 11:45 18/12/2012 10:45 1504950 1504950 15049687 1022049 1089258 1107081 1504624 1056334 1072540 1097581 1110277 1502883 1126333 1126333 1129983	HI-QUALITY WASTE MANAGEMENT PTY LTD KARYATES ENTERPRISE PTY LIMITED KOALA PETROLEUM PTY LTD LANDCOM LANDCOM	HALLINANS PTY LTD KARYATES ENTERPRISE PTY LIMITED KOALA DEPOT ORAN PARK TOWN	s.58 Licence Variation s.58 Licence Variation s.58 Licence Variation s.58 Licence Variation s.96 Prevention Notice s.110 Variation of Prevention Notice Penalty Notice Penalty Notice Penalty Notice s.79 Suspension of a Licence s.91 Clean Up Notice s.58 Licence Variation	Issued Issued Issued Issued Issued Withdrawn Withdrawn Issued	21-Jun-1: 20-Aug-1: 11-Feb-1: 9-Mar-1: 17-Aug-1: 11-Sep-1: 13-Sep-1: 12-Apr-1: 12-Nov-0: 29-Jun-0: 13-Apr-0: 29-Jun-0: 11-Feb-0: 26-Feb-1: 8-Dec-1: 30-Jun-1: 30-Jun-1:
1112260 1118231 1121730 1503776 1507951 11/09/2012 9:50 13/09/2012 11:45 18/12/2012 10:45 1504950 1504687 1022049 1089258 1107081 1504624 1056334 1072540 1097581 1110277 1502883 1126333 1129983	HI-QUALITY WASTE MANAGEMENT PTY LTD J. P. HAINES PLUMBING PTY. LIMITED KARYATES ENTERPRISE PTY LIMITED KOOLA PETROLEUM PTY LTD KOALA PETROLEUM PTY LTD	HALLINANS PTY LTD KARYATES ENTERPRISE PTY LIMITED KOOLA DEPOT KOALA DEPOT KOALA DEPOT KOALA DEPOT KOALA DEPOT KOALA DEPOT COALA DEPOT COAL	s.58 Licence Variation s.58 Licence Variation s.58 Licence Variation s.96 Prevention Notice s.110 Variation of Prevention Notice Penalty Notice Penalty Notice Penalty Notice Penalty Notice s.79 Suspension of a Licence s.91 Clean Up Notice s.58 Licence Variation	Issued Issued Issued Issued Issued Withdrawn Withdrawn Issued	21-Jun-11 20-Aug-11 11-Feb-1 9-Mar-1; 17-Aug-1; 11-Sep-1; 13-Sep-1; 12-Nov-0; 24-Jun-0; 29-Mar-1; 13-Apr-0; 29-Jun-0; 29-Jun-0; 211-Feb-0; 26-Feb-1i
111260 1118231 1121730 1503776 1507951 11/09/2012 9:50 13/09/2012 11:45 18/12/2012 10:45 1504687 1022049 1089258 1107081 1504624 1056334 1072540 1097581 1110277 1502883 1126333 1129983 1511201	HI-QUALITY WASTE MANAGEMENT PTY LTD J. P. HAINES PLUMBING PTY. LIMITED KARYATES ENTERPRISE PTY LIMITED KOALA PETROLEUM PTY LTD LANDCOM LANDCOM LANDCOM	HALLINANS PTY LTD KARYATES ENTERPRISE PTY LIMITED KOALA DEPOT OTAN PARK TOWN ORAN PARK TOWN	s.58 Licence Variation s.58 Licence Variation s.58 Licence Variation s.96 Prevention Notice s.110 Variation of Prevention Notice Penalty Notice Penalty Notice Penalty Notice Penalty Notice s.79 Suspension of a Licence s.79 Suspension of a Licence s.58 Licence Variation	Issued Issued Issued Issued Issued Withdrawn Withdrawn Issued	21-Jun-1 20-Aug-1 11-Feb-1 9-Mar-1 17-Aug-1 11-Sep-1 13-Sep-1 10-Jan-1 27-Apr-1 12-Nov-0 29-Jun-0 19-Oct-0 29-Jun-0 11-Feb-0 26-Feb-1 8-Dec-1 15-Apr-1 30-Jun-1

			1	ı	
1047682	M COLLINS & SONS HOLDINGS PTY LTD	SPRING FARM	s.58 Licence Variation	Issued	12-Jul-05
1059707	M COLLINS & SONS HOLDINGS PTY LTD	SPRING FARM	s.58 Licence Variation	logued	19 Apr 06
1056707	M COLLING & SONS HOLDINGS PTT LTD	SPRING FARM	S.56 Licence variation	Issued	18-Apr-06
1067861	M COLLINS & SONS HOLDINGS PTY LTD	SPRING FARM	s.58 Licence Variation	Issued	20-Dec-06
1081325	M COLLINS & SONS HOLDINGS PTY LTD	SPRING FARM	s.58 Licence Variation	Issued	7-Jan-08
1096062	M COLLINS & SONS HOLDINGS PTY LTD	SPRING FARM	s.58 Licence Variation	Issued	19-Jan-09
				133404	13 3411 03
1103855	M COLLINS & SONS HOLDINGS PTY LTD	SPRING FARM	s.58 Licence Variation	Issued	28-Jul-09
1107936	M COLLINS & SONS HOLDINGS PTY LTD	SPRING FARM	s.58 Licence Variation	Issued	20-Oct-09
1124885	M COLLINS & SONS HOLDINGS PTY LTD	SPRING FARM	s.58 Licence Variation	Issued	5-Apr-11
1504257	M COLLINS & SONS HOLDINGS PTY LTD	M COLLINS & SONS (CONTRACTORS)	s.58 Licence Variation	Issued	20-Feb-12
1504711	M COLLINS & SONS HOLDINGS PTY LTD	PTY LTD	s.58 Licence Variation	Issued	6-Mar-12
1506975	M COLLINS & SONS HOLDINGS PTY LTD	SPRING FARM	s.58 Licence Variation	Issued	8-Aug-12
1511248	M COLLINS & SONS HOLDINGS PTY LTD	SPRING FARM	s.58 Licence Variation	Issued	13-Aug-13
1516264	M COLLINS & SONS HOLDINGS PTY LTD	SPRING FARM	s.58 Licence Variation	Issued	20-Aug-13
1517225	M COLLINS & SONS HOLDINGS PTY LTD	SPRING FARM	s.58 Licence Variation	Issued	19-Sep-13
	NEPEAN QUARRIES PTY LTD	LANDCOM LAND	s.80 Surrender of a Licence	Issued	9-Jan-02
1057799	NEPEAN QUARRIES PTY LTD	NEPEAN QUARRIES PTY LTD Camden Valley Way Upgrade btw	s.80 Surrender of a Licence	Issued	23-Mar-06
1509966	ROADS AND MARITIME SERVICES	Cowpasture Rd & Cobbitty Rd	s.58 Licence Variation	Issued	6-Nov-12
		Camden Valley Way Upgrade btw			_
	ROADS AND MARITIME SERVICES	Cowpasture Rd & Cobbitty Rd GLENLEE COAL PREPARATION PLANT	s.58 Licence Variation s.58 Licence Variation	Issued	3-Sep-13
	SADA SERVICES PTY LIMITED SADA SERVICES PTY LIMITED	GLENLEE COAL PREPARATION PLANT	s.58 Licence Variation	Issued	4-Jun-02 29-May-08
	SADA SERVICES PTY LIMITED	GLENLEE COAL PREPARATION PLANT	s.58 Licence Variation	Issued	14-Jan-10
	SADA SERVICES PTY LIMITED	GLENLEE COAL PREPARATION PLANT	s.58 Licence Variation	Issued	21-Jan-11
	SADA SERVICES PTY LIMITED	GLENLEE COAL PREPARATION PLANT	s.58 Licence Variation	Issued	14-Jul-11
		JACKS GULLY WASTE & RECYCLING			
1018593	SITA AUSTRALIA PTY LTD	CENTRE	s.58 Licence Variation	Issued	5-Nov-02
1023674	SITA AUSTRALIA PTY LTD	JACKS GULLY WASTE & RECYCLING CENTRE	s.58 Licence Variation	Issued	22-Jan-03
		JACKS GULLY WASTE & RECYCLING			
1025179	SITA AUSTRALIA PTY LTD	JACKS GULLY WASTE & RECYCLING	s.58 Licence Variation	Issued	21-Feb-03
1026533	SITA AUSTRALIA PTY LTD	CENTRE JACKS GULLY WASTE & RECYCLING	s.58 Licence Variation	Issued	23-Jan-04
1036729	SITA AUSTRALIA PTY LTD	CENTRE JACKS GULLY WASTE & RECYCLING	s.58 Licence Variation	Issued	3-May-04
1041739	SITA AUSTRALIA PTY LTD	CENTRE	s.58 Licence Variation	Issued	25-Oct-04
1048096	SITA AUSTRALIA PTY LTD	JACKS GULLY WASTE & RECYCLING CENTRE	s.58 Licence Variation	Issued	4-Oct-05
1064045	SITA AUSTRALIA PTY LTD	JACKS GULLY WASTE & RECYCLING CENTRE	s.58 Licence Variation	Issued	17-Aug-06
1069652	SITA AUSTRALIA PTY LTD	ECOLIBRIUM MIXED WASTE AND ORGANICS FACILITY	s.58 Licence Variation	Issued	15-Mar-07
	SITA AUSTRALIA PTY LTD	JACKS GULLY WASTE & RECYCLING CENTRE	s.58 Licence Variation	Issued	3-May-07
		ECOLIBRIUM MIXED WASTE AND			
	SITA AUSTRALIA PTY LTD	ORGANICS FACILITY JACKS GULLY WASTE & RECYCLING	s.58 Licence Variation	Issued	30-May-07
1084000	SITA AUSTRALIA PTY LTD	CENTRE JACKS GULLY WASTE & RECYCLING	s.58 Licence Variation	Issued	26-Mar-08
1087575	SITA AUSTRALIA PTY LTD	CENTRE	s.58 Licence Variation	Issued	21-May-08
1090744	SITA AUSTRALIA PTY LTD	JACKS GULLY WASTE & RECYCLING CENTRE	s.58 Licence Variation	Issued	23-Sep-08
1093072	SITA AUSTRALIA PTY LTD	ECOLIBRIUM MIXED WASTE AND ORGANICS FACILITY	s.58 Licence Variation	Issued	14-Nov-08
	SITA AUSTRALIA PTY LTD	JACKS GULLY WASTE & RECYCLING CENTRE	s.58 Licence Variation		19-Dec-08
		ECOLIBRIUM MIXED WASTE AND		Issued	
1104466	SITA AUSTRALIA PTY LTD	ORGANICS FACILITY JACKS GULLY WASTE & RECYCLING	s.58 Licence Variation	Issued	29-Jul-09
1109060	SITA AUSTRALIA PTY LTD	CENTRE ECOLIBRIUM MIXED WASTE AND	s.58 Licence Variation	Issued	23-Dec-09
1113551	SITA AUSTRALIA PTY LTD	ORGANICS FACILITY JACKS GULLY WASTE & RECYCLING	s.58 Licence Variation	Issued	19-May-10
1113591	SITA AUSTRALIA PTY LTD	CENTRE	s.58 Licence Variation	Issued	6-Jul-10
1117834	SITA AUSTRALIA PTY LTD	JACKS GULLY WASTE & RECYCLING CENTRE	s.58 Licence Variation	Issued	27-Jul-10
1118588	SITA AUSTRALIA PTY LTD	ECOLIBRIUM MIXED WASTE AND ORGANICS FACILITY	s.58 Licence Variation	Issued	19-Aug-10
1118942	SITA AUSTRALIA PTY LTD	ECOLIBRIUM MIXED WASTE AND ORGANICS FACILITY	s.58 Licence Variation	Issued	7-Sep-10
	SITA AUSTRALIA PTY LTD	ECOLIBRIUM MIXED WASTE AND ORGANICS FACILITY	s.58 Licence Variation	Issued	15-Sep-10
	SITA AUSTRALIA PTY LTD	JACKS GULLY WASTE & RECYCLING CENTRE	s.58 Licence Variation	Issued	15-Sep-10
		JACKS GULLY WASTE & RECYCLING			
	SITA AUSTRALIA PTY LTD	JACKS GULLY WASTE & RECYCLING	s.58 Licence Variation	Issued	10-Nov-10
1122579	SITA AUSTRALIA PTY LTD	CENTRE ECOLIBRIUM MIXED WASTE AND	s.58 Licence Variation	Issued	9-Dec-10
1126570	SITA AUSTRALIA PTY LTD	ORGANICS FACILITY	s.58 Licence Variation	Issued	4-Apr-11

1126923 SITA AUSTRALIA PTY LTD		T	JACKS GULLY WASTE & RECYCLING	1	1	1
1501771 SITA AUSTRALIA PTV LTD	1126022	CITA ALICTDALIA DTV LTD		a FO License Variation	loound	40 101 44
1501771 SITA AUSTRALIA PTY LTD	1120923	SITA AUSTRALIA PTT LTD		s.56 Licence variation	issueu	13-Jul-11
1507792 SITA AUSTRALIA PTY LTD CENTRE	4504774			501:	l	440.44
1507792 SITA AUSTRALIA PTYLTD	1501771	SITA AUSTRALIA PTY LTD	-	s.58 Licence Variation	Issued	14-Oct-11
1512832 SITA AUSTRALIA PTY LTD		0.7.4.4.07.04.4.07.4.7.7			l	
1512832 SITA AUSTRALIA PTY LTD	1507792	SITA AUSTRALIA PTY LTD		s.58 Licence Variation	Issued	11-Sep-12
1516115 SITA AUSTRALIA PTY LTD						
1516115 STA AUSTRALIA PTYLTD	1512832	SITA AUSTRALIA PTY LTD		s.58 Licence Variation	Issued	20-Mar-13
WEST CAMDEN SEWAGE TREATMENT S.58 Licence Variation Ssued 22-Oct-01						_
1005319 SYDNEY WATER CORPORATION SYSTEM including the STP at	1516115	SITA AUSTRALIA PTY LTD		s.58 Licence Variation	Issued	13-Sep-13
1017905 SYDNEY WATER CORPORATION WEST CAMDEN SEWAGE TREATMENT S.58 Licence Variation Issued 23-Dec-02						_
1017905 SYDNEY WATER CORPORATION SYSTEM including the STP at WEST CAMDEN SEWAGE TREATMENT SYSTEM including the STP at WEST CAMDEN SEWAGE TREATMENT SYSTEM including the STP at WEST CAMDEN SEWAGE TREATMENT SYSTEM including the STP at S.58 Licence Variation Issued 8-Jul-03 SYDNEY WATER CORPORATION WEST CAMDEN SEWAGE TREATMENT SYSTEM including the STP at S.58 Licence Variation Issued 8-Jul-03 WEST CAMDEN SEWAGE TREATMENT SYSTEM including the STP at S.58 Licence Variation Issued 21-Nov-03 WEST CAMDEN SEWAGE TREATMENT SYSTEM including the STP at S.58 Licence Variation Issued 19-Mar-04 WEST CAMDEN SEWAGE TREATMENT SYSTEM including the STP at S.58 Licence Variation Issued 19-Mar-04 WEST CAMDEN SEWAGE TREATMENT SYSTEM including the STP at S.58 Licence Variation Issued 29-Jun-06 WEST CAMDEN SEWAGE TREATMENT SYSTEM including the STP at S.58 Licence Variation Issued 29-Jun-07 WEST CAMDEN SEWAGE TREATMENT SYSTEM including the STP at S.58 Licence Variation Issued 29-Jun-07 WEST CAMDEN SEWAGE TREATMENT SYSTEM including the STP at S.58 Licence Variation Issued 29-Jun-07 WEST CAMDEN SEWAGE TREATMENT SYSTEM including the STP at S.58 Licence Variation Issued 29-Jun-07 WEST CAMDEN SEWAGE TREATMENT SYSTEM including the STP at S.58 Licence Variation Issued 18-Jul-07 WEST CAMDEN SEWAGE TREATMENT SYSTEM including the STP at S.58 Licence Variation Issued 18-Jul-07 WEST CAMDEN SEWAGE TREATMENT SYSTEM including the STP at S.58 Licence Variation Issued 2-Jun-07 WEST CAMDEN SEWAGE TREATMENT SYSTEM including the STP at S.58 Licence Variation Issued 2-Jun-07 WEST CAMDEN SEWAGE TREATMENT SYSTEM including the STP at S.58 Licence Variation Issued 2-Jun-07 WEST CAMDEN SEWAGE TREATMENT SYSTEM including the STP at S.58 Licence Variation Issued 2-Jun-11 WEST CAMDEN SEWAGE TREATMENT SYSTEM including the STP at S.58 Licence Variation Issued 2-Jun-12 WEST CAMDEN SEWA	1005319	SYDNEY WATER CORPORATION		s.58 Licence Variation	Issued	22-Oct-01
1018903 SYDNEY WATER CORPORATION						
1018903 SYDNEY WATER CORPORATION SYSTEM including the STP at WEST CAMDEN SEWAGE TREATMENT S.58 Licence Variation Issued 8-Jul-03	1017905	SYDNEY WATER CORPORATION		s.58 Licence Variation	Issued	26-Jun-02
WEST CAMDEN SEWAGE TREATMENT S.58 Licence Variation Issued 8-Jul-03						
1028505 SYDNEY WATER CORPORATION SYSTEM including the STP at S.58 Licence Variation Issued S-Jul-03	1018903	SYDNEY WATER CORPORATION		s.58 Licence Variation	Issued	23-Dec-02
WEST CAMDEN SEWAGE TREATMENT S.58 Licence Variation Ssued 21-Nov-03						
1032625 SYDNEY WATER CORPORATION SYSTEM including the STP at WEST CAMDEN SEWAGE TREATMENT SYSTEM including the STP at WEST CAMDEN SEWAGE TREATMENT SYSTEM including the STP at S.58 Licence Variation Issued 19-Mar-04 WEST CAMDEN SEWAGE TREATMENT SYSTEM including the STP at S.58 Licence Variation Issued 30-Jun-05 WEST CAMDEN SEWAGE TREATMENT SYSTEM including the STP at S.58 Licence Variation Issued 29-Jun-06 WEST CAMDEN SEWAGE TREATMENT SYSTEM including the STP at WEST CAMDEN SEWAGE TREATMENT SYSTEM including the STP at WEST CAMDEN SEWAGE TREATMENT SYSTEM including the STP at WEST CAMDEN SEWAGE TREATMENT SYSTEM including the STP at WEST CAMDEN SEWAGE TREATMENT SYSTEM including the STP at WEST CAMDEN SEWAGE TREATMENT SYSTEM including the STP at WEST CAMDEN SEWAGE TREATMENT SYSTEM including the STP at WEST CAMDEN SEWAGE TREATMENT SYSTEM including the STP at WEST CAMDEN SEWAGE TREATMENT SYSTEM including the STP at WEST CAMDEN SEWAGE TREATMENT SYSTEM including the STP at S.58 Licence Variation Issued 16-Aug-07 WEST CAMDEN SEWAGE TREATMENT SYSTEM including the STP at S.58 Licence Variation Issued 2-Mar-05 SYSTEM including the STP at S.58 Licence Variation Issued 2-Mar-05 SYSTEM including the STP at S.58 Licence Variation Issued 2-Mar-05 SYSTEM including the STP at S.58 Licence Variation Issued 2-Mar-05 SYSTEM including the STP at S.58 Licence Variation Issued 2-Mar-05 SYSTEM including the STP at S.58 Licence Variation Issued 2-Mar-05 SYSTEM including the STP at S.58 Licence Variation Issued 2-Mar-05 SYSTEM including the STP at S.58 Licence Variation Issued 2-Mar-05 SYSTEM including the STP at S.58 Licence Variation Issued 2-Mar-05 SYSTEM including the STP at S.58 Licence Variation Issued 2-Mar-05 SYSTEM including the STP at S.58 Licence Variation Issued 2-Mar-05 SYSTEM including the STP at S.58 Licence Variation Issued 2-Mar-05 SYSTEM i	1028505	SYDNEY WATER CORPORATION		s.58 Licence Variation	Issued	8-Jul-03
WEST CAMDEN SEWAGE TREATMENT S.58 Licence Variation Issued 19-Mar-04						
1032954 SYDNEY WATER CORPORATION SYSTEM including the STP at S.58 Licence Variation Issued 19-Mar-04	1032625	SYDNEY WATER CORPORATION		s.58 Licence Variation	Issued	21-Nov-03
WEST CAMDEN \$EWAGE TREATMENT S.58 Licence Variation Issued 30-Jun-05			WEST CAMDEN SEWAGE TREATMENT			
1047756 SYDNEY WATER CORPORATION SYSTEM including the STP at S.58 Licence Variation Issued 30-Jun-05	1032954	SYDNEY WATER CORPORATION		s.58 Licence Variation	Issued	19-Mar-04
1061417 SYDNEY WATER CORPORATION WEST CAMDEN SEWAGE TREATMENT SYSTEM including the STP at WEST CAMDEN SEWAGE TREATMENT SYSTEM including the STP at S.58 Licence Variation Issued 29-Jun-06 WEST CAMDEN SEWAGE TREATMENT SYSTEM including the STP at S.58 Licence Variation Issued 18-Jul-07 WEST CAMDEN SEWAGE TREATMENT SYSTEM including the STP at S.58 Licence Variation Issued 18-Jul-07 WEST CAMDEN SEWAGE TREATMENT SYSTEM including the STP at S.58 Licence Variation Issued 16-Aug-07 WEST CAMDEN SEWAGE TREATMENT SYSTEM including the STP at S.58 Licence Variation Issued 3-Nov-08 WEST CAMDEN SEWAGE TREATMENT SYSTEM including the STP at S.58 Licence Variation Issued 3-Nov-08 WEST CAMDEN SEWAGE TREATMENT SYSTEM including the STP at S.58 Licence Variation Issued 2-Mar-09 WEST CAMDEN SEWAGE TREATMENT SYSTEM including the STP at S.58 Licence Variation Issued 2-Jul-10 WEST CAMDEN SEWAGE TREATMENT SYSTEM including the STP at S.58 Licence Variation Issued 2-Jul-10 WEST CAMDEN SEWAGE TREATMENT SYSTEM including the STP at S.58 Licence Variation Issued 2-Jul-10 WEST CAMDEN SEWAGE TREATMENT SYSTEM including the STP at S.58 Licence Variation Issued 2-Jul-10 WEST CAMDEN SEWAGE TREATMENT SYSTEM including the STP at S.58 Licence Variation Issued 2-Jul-10 WEST CAMDEN SEWAGE TREATMENT SYSTEM including the STP at S.58 Licence Variation Issued 2-Jul-10 WEST CAMDEN SEWAGE TREATMENT SYSTEM including the STP at S.58 Licence Variation Issued 2-Jul-10 SySTEM including the STP at S.58 Licence Variation Issued 2-Jul-10 SySTEM including the STP at S.58 Licence Variation Issued 2-Jul-10 SySTEM Including the STP at S.58 Licence Variation Issued 2-Jul-10 SySTEM Including the STP at S.58 Licence Variation Issued 2-Jul-10 SySTEM Including the STP at S.58 Licence Variation Issued 2-Jul-10 SySTEM Including the STP at S.58 Licence Variation Issued 2-Jul-10 SySTEM I			WEST CAMDEN SEWAGE TREATMENT			
1061417 SYDNEY WATER CORPORATION SYSTEM including the STP at S.58 Licence Variation Issued 29-Jun-06	1047756	SYDNEY WATER CORPORATION	SYSTEM including the STP at	s.58 Licence Variation	Issued	30-Jun-05
WEST CAMDEN SEWAGE TREATMENT S.58 Licence Variation Issued 27-Jun-07			WEST CAMDEN SEWAGE TREATMENT			
1074765 SYDNEY WATER CORPORATION SYSTEM including the STP at WEST CAMDEN SEWAGE TREATMENT SYSTEM including the STP at S.58 Licence Variation Issued 18-Jul-07	1061417	SYDNEY WATER CORPORATION		s.58 Licence Variation	Issued	29-Jun-06
1076148 SYDNEY WATER CORPORATION WEST CAMDEN SEWAGE TREATMENT S.58 Licence Variation Issued 18-Jul-07						
1076148 SYDNEY WATER CORPORATION SYSTEM including the STP at s.58 Licence Variation Issued 18-Jul-07 WEST CAMDEN SEWAGE TREATMENT S.58 Licence Variation Issued 16-Aug-07 WEST CAMDEN SEWAGE TREATMENT S.58 Licence Variation Issued 3-Nov-08 WEST CAMDEN SEWAGE TREATMENT S.58 Licence Variation Issued 3-Nov-08 WEST CAMDEN SEWAGE TREATMENT S.58 Licence Variation Issued 3-Nov-08 WEST CAMDEN SEWAGE TREATMENT S.58 Licence Variation Issued 2-Mar-09 WEST CAMDEN SEWAGE TREATMENT S.58 Licence Variation Issued 2-Mar-09 WEST CAMDEN SEWAGE TREATMENT S.58 Licence Variation Issued 2-Jul-10 WEST CAMDEN SEWAGE TREATMENT S.58 Licence Variation Issued 2-Jul-10 WEST CAMDEN SEWAGE TREATMENT S.58 Licence Variation Issued 2-Jul-10 WEST CAMDEN SEWAGE TREATMENT S.58 Licence Variation Issued 2-Jul-10 WEST CAMDEN SEWAGE TREATMENT S.58 Licence Variation Issued 2-Jul-10 WEST CAMDEN SEWAGE TREATMENT S.58 Licence Variation Issued 2-Jul-10 WEST CAMDEN SEWAGE TREATMENT S.58 Licence Variation Issued 2-Jul-10 WEST CAMDEN SEWAGE TREATMENT S.58 Licence Variation Issued 2-Jul-10 WEST CAMDEN SEWAGE TREATMENT S.58 Licence Variation Issued 2-Jul-10 WEST CAMDEN SEWAGE TREATMENT S.58 Licence Variation Issued 1-Jul-03 WEST CAMDEN SEWAGE TREATMENT S.58 Licence Variation Issued 1-Jul-03 WEST CAMDEN SEWAGE TREATMENT S.58 Licence Variation Issued 1-Jul-04 WEST CAMDEN SEWAGE TREATMENT S.58 Licence Variation Issued 1-Jul-04 WEST CAMDEN SEWAGE TREATMENT S.58 Licence Variation Issued 1-Jul-04 WEST CAMDEN SEWAGE TREATMENT S.58 Licence Variation Issued 1-Jul-04 WEST CAMDEN SEWAGE TREATMENT S.58 Licence Variation Issued 1-Jul-04 WEST CAMDEN SEWAGE TREATMENT S.58 Licence Variation Issued 1-Jul-04 WEST CAMDEN SEWAGE TREATMENT S.58 Licence Variation Issued 1-Jul-04 WEST CAMDEN SEWAGE TREATMENT S.58 Licence Variation Issued 1-Jul-04 WEST CAMDEN SEWAGE TREATMENT	1074765	SYDNEY WATER CORPORATION		s.58 Licence Variation	Issued	27-Jun-07
WEST CAMDEN SEWAGE TREATMENT SYSTEM including the STP at WEST CAMDEN SEWAGE TREATMENT SYSTEM including the STP at WEST CAMDEN SEWAGE TREATMENT SYSTEM including the STP at S.58 Licence Variation System including the STP at WEST CAMDEN SEWAGE TREATMENT SYSTEM including the STP at WEST CAMDEN SEWAGE TREATMENT SYSTEM including the STP at WEST CAMDEN SEWAGE TREATMENT SYSTEM including the STP at WEST CAMDEN SEWAGE TREATMENT SYSTEM including the STP at S.58 Licence Variation System including the STP at WEST CAMDEN SEWAGE TREATMENT SYSTEM including the STP at WEST CAMDEN SEWAGE TREATMENT SYSTEM including the STP at S.58 Licence Variation System including the STP at S.5			WEST CAMDEN SEWAGE TREATMENT			
1077077 SYDNEY WATER CORPORATION SYSTEM including the STP at S.58 Licence Variation Issued 16-Aug-07 WEST CAMDEN SEWAGE TREATMENT SYSTEM including the STP at S.58 Licence Variation Issued 3-Nov-08 WEST CAMDEN SEWAGE TREATMENT SYSTEM including the STP at S.58 Licence Variation Issued 2-Mar-09 WEST CAMDEN SEWAGE TREATMENT SYSTEM including the STP at S.58 Licence Variation Issued 2-Mar-09 WEST CAMDEN SEWAGE TREATMENT SYSTEM including the STP at S.58 Licence Variation Issued 2-Jul-10 WEST CAMDEN SEWAGE TREATMENT SYSTEM including the STP at S.58 Licence Variation Issued 2-Jul-10 WEST CAMDEN SEWAGE TREATMENT SYSTEM including the STP at S.58 Licence Variation Issued 27-Jun-11 WEST CAMDEN SEWAGE TREATMENT SYSTEM including the STP at S.58 Licence Variation Issued 28-Jun-12 SYSTEM Including the STP at S.58 Licence Variation Issued 28-Jun-12 SYSTEM Including the STP at S.58 Licence Variation Issued 28-Jun-12 SYSTEM Including the STP at S.58 Licence Variation Issued 28-Jun-12 SYSTEM Including the STP at S.58 Licence Variation Issued 28-Jun-12 SYSTEM Including the STP at S.58 Licence Variation Issued 28-Jun-12 SYSTEM Including the STP at S.58 Licence Variation Issued 28-Jun-12 SYSTEM Including the STP at SYSTEM Including the STP at SYSTEM Including the STP at S.58 Licence Variation Issued 28-Jun-03 SYSTEM Including the STP at SYSTEM Including the STP	1076148	SYDNEY WATER CORPORATION		s.58 Licence Variation	Issued	18-Jul-07
WEST CAMDEN SEWAGE TREATMENT SYSTEM including the STP at WEST CAMDEN SEWAGE TREATMENT SYSTEM including the STP at WEST CAMDEN SEWAGE TREATMENT SYSTEM including the STP at WEST CAMDEN SEWAGE TREATMENT SYSTEM including the STP at WEST CAMDEN SEWAGE TREATMENT SYSTEM including the STP at WEST CAMDEN SEWAGE TREATMENT SYSTEM including the STP at WEST CAMDEN SEWAGE TREATMENT SYSTEM including the STP at WEST CAMDEN SEWAGE TREATMENT SYSTEM including the STP at WEST CAMDEN SEWAGE TREATMENT SYSTEM including the STP at WEST CAMDEN SEWAGE TREATMENT SYSTEM including the STP at WEST CAMDEN SEWAGE TREATMENT SYSTEM including the STP at S.58 Licence Variation Issued 2-Jul-10 WEST CAMDEN SEWAGE TREATMENT SYSTEM including the STP at S.58 Licence Variation Issued 27-Jun-11 WEST CAMDEN SEWAGE TREATMENT SYSTEM including the STP at S.58 Licence Variation Issued 28-Jun-12 1020469 T.J. & R.F. FORDHAM PTY LTD TRN SOIL S.80 Surrender of a Licence Issued 16-Sep-02 1028105 VOLK HOLDINGS PTY LTD S.91 Clean Up Notice Issued 19-Jan-03 1033769 VOLK HOLDINGS PTY LTD S.58 Licence Variation Issued 19-Jan-03 1101429 VOLK HOLDINGS PTY LTD S.58 Licence Variation Issued 19-Jan-03 1103296 VOLK HOLDINGS PTY LTD S.58 Licence Variation Issued 19-Jan-03 1107272 VOLK HOLDINGS PTY LTD S.91 Clean Up Notice Issued 25-Aug-03 1107272 VOLK HOLDINGS PTY LTD S.91 Clean Up Notice Issued 10-Jun-03 1128831 VOLK HOLDINGS PTY LTD S.91 Clean Up Notice Issued 10-Jun-03 1128831 VOLK HOLDINGS PTY LTD S.91 Clean Up Notice Issued 10-Jun-03 1128831 VOLK HOLDINGS PTY LTD S.91 Clean Up Notice Issued 10-Jun-03 1128831 VOLK HOLDINGS PTY LTD S.91 Clean Up Notice Issued 10-Jun-03 1128931 VOLK HOLDINGS PTY LTD S.91 Clean Up Notice Issued 10-Jun-03 1128931 VOLK HOLDINGS PTY LTD S.91 Clean Up Notice Issued 10-Jun-03 1128931 VOLK HOLDINGS PTY LTD S.91 Clean Up Notice Issued 10-Jun-03 100694 VOLK HOLDINGS PTY LTD S.91 Clean Up Notice Issued 10-Jun-03 1007272 VOLK HOLDINGS PTY LTD S.91 Clean Up Notice Issued 10-Jun-03 1007272 VOLK HOLDINGS PTY LTD S.91 Clea			WEST CAMDEN SEWAGE TREATMENT			
1092479 SYDNEY WATER CORPORATION SYSTEM including the STP at WEST CAMDEN SEWAGE TREATMENT SYSTEM including the STP at S.58 Licence Variation Issued 2-Mar-09	1077077	SYDNEY WATER CORPORATION		s.58 Licence Variation	Issued	16-Aug-07
WEST CAMDEN SEWAGE TREATMENT S.58 Licence Variation Issued 2-Mar-09			WEST CAMDEN SEWAGE TREATMENT			
1096852 SYDNEY WATER CORPORATION SYSTEM including the STP at S.58 Licence Variation Issued 2-Mar-09 WEST CAMDEN SEWAGE TREATMENT SYSTEM including the STP at S.58 Licence Variation Issued 2-Jul-10 WEST CAMDEN SEWAGE TREATMENT SYSTEM including the STP at S.58 Licence Variation Issued 2-Jul-11 WEST CAMDEN SEWAGE TREATMENT SYSTEM including the STP at S.58 Licence Variation Issued 27-Jun-11 WEST CAMDEN SEWAGE TREATMENT SYSTEM including the STP at S.58 Licence Variation Issued 28-Jun-12 S.58 Licence Variation Issued 28-Jun-12 S.58 Licence Variation Issued 16-Sep-02 S.58 Licence Variation Issued 16-Sep-02 S.59 Licence Variation Issued 19-Jan-03 S.59 Licence Variation Issued 19-Jan-04 S.59 Licence Variation Issued 19-Jan-04 S.58 Licence Variation Issued 19-Jan-04 S.58 Licence Variation Issued 19-Jan-04 S.58 Licence Variation Issued 19-Jan-05 S.58 Licence Variation Issued 19-Jan-06 S.58 Licence Variation Issued 19-Jan-06 S.58 Licence Variation Issued 19-Jan-06 S.59 Licence Variation Issued 19-Jan-07 S.59 Licence Variation Issued 19-Jan-08 S.59 Licence Variation Issued 19-Jan-09 S.59 Licence Variation Issued	1092479	SYDNEY WATER CORPORATION		s.58 Licence Variation	Issued	3-Nov-08
WEST CAMDEN SEWAGE TREATMENT S.58 Licence Variation Issued 2-Jul-10						
1116057 SYDNEY WATER CORPORATION SYSTEM including the STP at WEST CAMDEN SEWAGE TREATMENT SYSTEM including the STP at S.58 Licence Variation Issued 27-Jun-11	1096852	SYDNEY WATER CORPORATION		s.58 Licence Variation	Issued	2-Mar-09
WEST CAMDEN SEWAGE TREATMENT S.58 Licence Variation Issued 27-Jun-11						
1129017 SYDNEY WATER CORPORATION SYSTEM including the STP at S.58 Licence Variation Issued 27-Jun-11	1116057	SYDNEY WATER CORPORATION		s.58 Licence Variation	Issued	2-Jul-10
WEST CAMDEN SEWAGE TREATMENT S.58 Licence Variation Issued 28-Jun-12			WEST CAMDEN SEWAGE TREATMENT			
1504357 SYDNEY WATER CORPORATION SYSTEM including the STP at s.58 Licence Variation Issued 28-Jun-12	1129017	SYDNEY WATER CORPORATION		s.58 Licence Variation	Issued	27-Jun-11
1020469 T.J. & R.F. FORDHAM PTY LTD TRN SOIL S.80 Surrender of a Licence Issued 16-Sep-02			WEST CAMDEN SEWAGE TREATMENT			
1028105 VOLK HOLDINGS PTY LTD	1504357	SYDNEY WATER CORPORATION	SYSTEM including the STP at	s.58 Licence Variation	Issued	28-Jun-12
1033769 VOLK HOLDINGS PTY LTD S.91 Clean Up Notice Issued 9-Jan-04			TRN SOIL	s.80 Surrender of a Licence	Issued	16-Sep-02
1096898 VOLK HOLDINGS PTY LTD	1028105	VOLK HOLDINGS PTY LTD		s.91 Clean Up Notice	Issued	23-Jun-03
1101429 VOLK HOLDINGS PTY LTD S.58 Licence Variation Issued 1-Jul-09						9-Jan-04
1103296 VOLK HOLDINGS PTY LTD s.91 Clean Up Notice Issued 25-Aug-09 1107272 VOLK HOLDINGS PTY LTD s.110 Variation of Clean Up Notice Issued 22-Oct-09 1128831 VOLK HOLDINGS PTY LTD s.91 Clean Up Notice Issued 10-Jun-11 1500694 VOLK HOLDINGS PTY LTD s.110 Variation of Clean Up Notice Issued 28-Oct-11						19-Jan-09
1107272 VOLK HOLDINGS PTY LTD s.110 Variation of Clean Up Notice Issued 22-Oct-09 1128831 VOLK HOLDINGS PTY LTD s.91 Clean Up Notice Issued 10-Jun-11 1500694 VOLK HOLDINGS PTY LTD s.110 Variation of Clean Up Notice Issued 28-Oct-11						1-Jul-09
1128831 VOLK HOLDINGS PTY LTD s.91 Clean Up Notice Issued 10-Jun-11 1500694 VOLK HOLDINGS PTY LTD s.110 Variation of Clean Up Notice Issued 28-Oct-11						25-Aug-09
1500694 VOLK HOLDINGS PTY LTD s.110 Variation of Clean Up Notice Issued 28-Oct-11						22-Oct-09
						10-Jun-11
21/05/2013 10:20 VOLK HOLDINGS PTY LTD Penalty Notice Issued 21-May-13						28-Oct-11
	21/05/2013 10:20	VOLK HOLDINGS PTY LTD		Penalty Notice	Issued	21-May-13

Licences Issued Under the Protection of the Environment Operations Act

Number	Name	Location	Туре	Status	Issued date
11354	MARALLAN PARK	1037 THE NORTHERN ROAD, BRINGELLY, NSW 2171	POEO licence	Surrendered	28-Aug-01
11713	RAY BEDDOE TREATMENT PLANT	WESTBROOK ROAD , CAWDOR, NSW 2570		Surrendered	17-Sep-02
11110	TOTAL BEBBBB THE ATTAL ATTAL BEBBBBB THE ATTAL BEBBBBB THE ATTAL BEBBBBBBBBBBBBBBBBBBBBBBBBBBBBBBBBBBB	LOT 2 GREENDALE ROAD, BRINGELLY,	1 020 11001100	Carronacioa	17 000 02
1808	BORAL BRICKS PTY LTD	NSW 2171	POEO licence	Issued	10-Aug-00
1855	BORAL CONCRETE	GRAHAM HILL ROAD, NARELLAN, NSW 2567	POEO licence	No longer in force	30-May-00
	WATERWAYS OF CAMDEN LOCAL				
5093	GOVERNMENT AREA	-, CAMDEN, NSW 2570	POEO licence	Issued	28-Aug-00
4076	CONCRITE PTY LTD	169 HARTLEY ROAD, SMEATON GRANGE, NSW 2567	POEO licence	No longer in force	17-Apr-00
13173	TURNER ROAD PRECINCT LANDS OWNED BY SEKISUI HOUSE AUSTRALIA HOLDINGS PTY LTD	IN THE VICINITY OF 668 CAMDEN VALLEY WAY, CATHERINE FIELD, NSW 2557	POEO licence	Surrendered	8-Sep-09
	JACKS GULLY WASTE MANAGEMENT	Richardson Road, MOUNT ANNAN, NSW			
10021	CENTRE	2567	POEO licence	Issued	15-Oct-99
13025	NARELLAN FIELD SUPPORT CENTRE	17 & 19A McPHERSON ROAD, SMEATON GRANGE, NSW 2567	POEO licence	Issued	7-Jan-09
		RICHARDSON ROAD, NARELLAN, NSW			
7630	WHITE LODGE / SPRINGS ROAD	2567	POEO licence	Issued	29-Dec-00
		LOT 43 YORK ROAD, INGLEBURN, NSW			
3131		2565	POEO licence	Surrendered	3-Apr-00
11233	HALLINANS PTY LTD	761 The Northern Road, BRINGELLY, NSW 2171	POEO licence	Suspended	18-Oct-00
		9 GRAHAMS HILL ROAD, NARELLAN,			
146	NARELLAN CONCRETE PLANT	NSW 2567 108 DEEPFIELDS ROAD, CATHERINE	POEO licence	No longer in force	22-Dec-99
3275	KARYATES ENTERPRISE PTY LIMITED	FIELD, NSW 2171	POEO licence	Issued	12-Jan-00
		166 INGLEBURN ROAD, LEPPINGTON,		l	
11914	KOALA DEPOT	NSW 2171	POEO licence	Issued	15-Jul-03
13174	ORAN PARK TOWN	VARIOUS AREAS AT, ORAN PARK, NSW 2570	POEO licence	Surrendered	4-Sep-09
		The Northern Road, ORAN PARK, NSW			
13303	Oran Park Town	2570	POEO licence	Issued	15-Sep-10
2767	M COLLINS & SONS (CONTRACTORS) PTY LTD	CUT HILL ROAD, COBBITTY, NSW 2570	POEO licence	Issued	1-Aug-00
4093	SPRING FARM	214 MACARTHUR ROAD, SPRING FARM, NSW 2570	POEO licence	Issued	8-Jan-01
+000	OF TOPOGRAPHICAL	RICHARDSON ROAD, ELDERSLIE, NSW	I OLO licerice	133000	0-3411-01
5071	LANDCOM LAND	2570 149 MACARTHUR ROAD, ELDERSLIE,	POEO licence	Surrendered	9-Aug-00
44707	NEDEAN OLIABBIEG BTV LTB		DOEO E	0	45 1 00
11/8/	NEPEAN QUARRIES PTY LTD	NSW 2570 27-31 Argyle Street , PARRAMATTA, NSW	POEO licence	Surrendered	15-Jan-03
20087	Camden Valley Way Upgrade btw Cowpasture Rd & Cobbitty Rd	2150		Issued	20-Jun-12
12672		8-10 Sedgwick Street, SMEATON GRANGE, NSW 2567	POEO licence	No longer in force	17-Aug-07
		1 GLENLEE ROAD, CNR SPRINGS AND			
		RICHARDSON ROADS, NARELLAN, NSW			
1596	GLENLEE COAL PREPARATION PLANT	2567	POEO licence	Issued	7-Sep-00
	JACKS GULLY WASTE & RECYCLING	275 RICHARDSON ROAD, SPRING FARM,			
5105	CENTRE	NSW 2570	POEO licence	Issued	2-Jul-01
40500	ECOLIBRIUM MIXED WASTE AND	Richardson Road, SPRING FARM, NSW	D050 !!		40.0 4.00
12588	ORGANICS FACILITY	2570	POEO licence	Issued	10-Oct-06
20021	Spring Farm Materials Recycling Facility	275 Richardson Road, SPRING FARM, NSW 2570	POEO licence	Issued	30-Sep-11
		CORNER OF SHEATHERS AND			
	WEST CAMDEN SEWAGE TREATMENT	FERGUSON LANES, GRASMERE, NSW			
1675	SYSTEM including the STP at	2570	POEO licence	Issued	25-May-00
4169	TRN SOIL	ARGYLE STREET, CAMDEN, NSW 2570	POEO licence	Surrendered	5-Feb-01
1617	THE RUGBY LEAGUE COUNTRY CLUB LTD	810 CAMDEN VALLEY WAY, CATHERINE FIELD, NSW 2171	POEO licence	Issued	16-Jun-01
		765 - 769 The Northern Road, BRINGELLY,			
11539		NSW 2171	POEO licence	Issued	18-Oct-01

Appendix G WorkCover NSW Dangerous Goods Search

Phase 1 Contamination Assessment and Salinity Assessment Part Lot 24 DP1086823, 10 Crase Place, Grasmere, NSW



Job No FU 4144AAI Accom

WorkCover NSW
92-100 Donnison Street, Gosford, iNSW 2250
Locked Bag 2906, Lisarow, NSW 2252
T 02 4321 5000 F 02 4325 4145
WorkCover Assistance Service 13 10 50
DX 731 Sydney workcover.nsw.gov.au

Our Ref: D13/124490 Your Ref: Colee Quayle

16 October 2013

Attention: Colee Quayle Coffey Environments Pty Ltd PO Box 1651 Wollongong NSW 2500

Dear Ms Quayle,

RE SITE: 10 Crase PI Grasmere NSW

I refer to your site search request received by WorkCover NSW on 11 October 2013 requesting information on licences to keep dangerous goods for the above site.

A search of the Stored Chemical Information Database (SCID) and the microfiche records held by WorkCover NSW has not located any records pertaining to the above mentioned premises.

If you have any further queries please contact the Dangerous Goods Licensing Team on (02) 4321 5500.

Yours Sincerely

Brent Jones Senior Licensing Officer Dangerous Goods Team

Appendix H Site Photographs

Phase 1 Contamination Assessment and Salinity Assessment Part Lot 24 DP1086823, 10 Crase Place, Grasmere, NSW



Plate 1: Looking west towards residential properties (left) and dams. (21/10/2013)



Plate 2: Looking west along the southern site boundary. Note area of disturbed soils and localised filling adjacent to the southern boundary. (21/10/2013)



Plate 3: Looking north at the site and remaining parts of Lot 24 (background). (21/10/2013)



Plate 4: Close up of localised filling along the southern site boundary adjacent to recently constructed residential dwellings. (21/10/2013)



Plate 5: Looking northwest towards one of the depressions in Lot 24 (offsite) near the western lot boundary and exposed soil area. (21/10/2013)



Plate 6: Close up of localised filling north of the site. Note brick fragments. (21/10/2013)

date				
drawn approved				
drawn				
description				
	u	oisive) I	

		coffev		
g	SR	31/10/2013	NTS	A3
drawn	approved	date	scale	original

PLUS	ON ASSESSMENT AND SSESSMENT	23, 10 CRASE PLACE, RE. NSW	OGRAPHS	figure no: Plates 1 to 6
SITE PLUS	PHASE 1 CONTAMINATION ASSESSMENT AND SALINITY ASSESSMENT	PART LOT 24 DP1086823, 10 CRASE PLACE, GRASMERE. NSW	SITE PHOTOGRAPHS	project no: ENAUWOLL04150AA-R01
client:	project:		title:	project no:

APPENDIX I Gateway Determination



Mr Ron Moore General Manager Camden Council PO Box 183 CAMDEN NSW 2570 Our ref: 14/11713 Your ref: SC2110

Dear Mr Moore

Gateway Determination - Camden Local Environmental Plan 2010 Amendment No.32 - Lot 24 DP 1086823 Crase Place, Grasmere

I am writing in response to Council's request of 19 June 2014 seeking a Gateway Determination for a planning proposal to rezone land at 32 Crase Place, Grasmere, from RU1 Primary Production and part R5 Large Lot Residential to R5 Large Lot Residential.

As delegate of the Minister for Planning, I have now determined the planning proposal should proceed subject to the conditions in the attached Gateway determination.

I have also agreed the planning proposal's inconsistency with section 117 Direction 1.2 Rural zones is of minor significance. No further approval is required in relation to this Direction.

The former Minister delegated his plan making powers to councils in October 2012. It is noted that Council intends to use its delegation pursuant to Section 23 of the Environmental Planning and Assessment Act 1979 as the matter is considered to be of local significance. I have considered the nature of Council's planning proposal and have decided to issue an authorisation for Council to exercise delegation to make this plan. I have attached conditions of the determination.

The amending Local Environmental Plan (LEP) is to be finalised within 12 months of the week following the date of the Gateway determination. Council should aim to commence the exhibition of the planning proposal as soon as possible. Council's request for the Department to draft and finalise the LEP should be made directly to Parliamentary Counsel's Office six (6) weeks prior to the projected publication date. A copy of the request should be forwarded to the Department for administrative purposes.

The State Government is committed to reducing the time taken to complete LEPs by tailoring the steps in the process to the complexity of the proposal, and by providing clear and publicly available justification for each plan at an early stage. In order to meet these commitments, the Minister may take action under section 54(2)(d) of the EP&A Act if the time frames outlined in this determination are not met.

Should you have any queries in relation to this matter, please contact Mr Tai Ta on (02) 98601560.

Yours sincerely

Rachel Cumming

RJamming

Director, Metropolitan Delivery (Parramatta)

Housing, Growth and Economics



Gateway Determination

Planning proposal (Department Ref: PP_2014_CAMDE_001_00): to rezone land at 32 Crase Place, Grasmere (Lot 24 DP 1086823), from RU1 Primary Production and part R5 Large Lot Residential, to R5 Large Lot Residential.

I, the Director, Metropolitan Delivery (Parramatta), at the Department of Planning and Environment, as delegate of the Minister for Planning, have determined under section 56(2) of the EP&A Act that an amendment to the Camden Local Environmental Plan (LEP) 2010 to rezone Lot 24 DP 1086823, No. 32 Crase Place, Grasmere to R5 Large Lot residential, should proceed subject to the following conditions:

- 1. Prior to community consultation Council is to:
 - (a) consult with the Commissioner of the NSW Rural Fire Services and give consideration to the provisions of section 117 direction 4.4 Planning for Bushfire Services:
 - (b) arrange for the preparation of a Part 2 Land Capability Assessment and a visual landscape study; and
 - (c) remove the word "Draft" from the cover of the planning proposal.
- 2. Community consultation is required under sections 56(2)(c) and 57 of the Environmental Planning and Assessment Act 1979 ("EP&A Act") as follows:
 - (a) the planning proposal must be made publicly available for a minimum of **28 days**; and
 - (b) the relevant planning authority must comply with the notice requirements for public exhibition of planning proposals and the specifications for material that must be made publicly available along with planning proposals as identified in section 5.5.2 of A Guide to Preparing LEPs (Department of Planning & Infrastructure 2013).
- 3. Consultation is required with Sydney Water and Origin Energy under section 56(2)(d) of the EP&A Act. Sydney Water and Origin Energy are to be provided with a copy of the planning proposal and any relevant supporting material, and given at least 21 days to comment on the proposal.
- 4. A public hearing is not required to be held into the matter by any person or body under section 56(2)(e) of the EP&A Act. This does not discharge Council from any obligation it may otherwise have to conduct a public hearing (for example, in response to a submission or if reclassifying land).
- 5. The timeframe for completing the LEP is to be **12 months** from the week following the date of the Gateway determination.

RTaimming 15/8/2014

Rachel Cumming
Director
Metropolitan Delivery (Parramatta)
Housing, Growth and Economics
Delegate of the Minister for Planning



WRITTEN AUTHORISATION TO EXERCISE DELEGATION

Camden Council is authorised to exercise the functions of the Minister for Planning and Environment under section 59 of the *Environmental Planning and Assessment Act 1979* that are delegated to it by instrument of delegation dated 14 October 2012, in relation to the following planning proposal:

Number	Name
PP_2014_CAMDE_001_00	Planning proposal to rezone Lot 24 DP 1086823 Crase Place, Grasmere, from RU1 Primary Production and part R5 Large Lot Residential, to R5 Large Lot Residential.

In exercising the Minister's functions under section 59, the Council must comply with the Department's "A guideline for the preparation of local environmental plans" and "A guide to preparing planning proposals".

RJamming 15/8/2014

Rachel Cumming Director, Metropolitan Delivery (Parramatta) Housing, Growth and Economics

Delegate of the Minister for Planning

Attachment 5 – Delegated plan making reporting template

Reporting template for delegated LEP amendments

Notes:

- Planning proposal number will be provided by the department following receipt of the planning proposal
- The department will fill in the details of Tables 1 and 3
- RPA is to fill in details for Table 2
- If the planning proposal is exhibited more than once, the RPA should add additional rows to **Table 2** to include this information
- The RPA must notify the relevant contact officer in the regional office in writing of the dates as they occur to ensure the department's publicly accessible LEP Tracking System is kept up to date
- A copy of this completed report must be provided to the department with the RPA's request to have the LEP notified

Table 1 – To be completed by the department

Stage	Date/Details
Planning Proposal Number	PP_2014_CAMDE_001_00
Date Sent to Department under s56	19/6/2014
Date considered at LEP Review Panel	N/A
Gateway determination date	

Table 2 - To be completed by the RPA

Stage	Date/Details	Notified Reg Off
Dates draft LEP exhibited		
Date of public hearing (if held)		
Date sent to PCO seeking Opinion		
Date Opinion received		
Date Council Resolved to Adopt LEP		
Date LEP made by GM (or other) under delegation		
Date sent to DP&I requesting notification		

Table 3 – To be completed by the department

Tubic C To be completed by the	William Control of the Control of th		
Stage	Date/Details		
Notification Date and details			

Additional relevant information:

APPENDIX J Visual Character Assessment Report

VISUAL IMPACT ASSESSMENT

Proposed Rezoning Crase Place, Grasmere Project No 14154 – December 2014



VISUAL IMPACT ASSESSMENT

Proposed Rezoning

Lot 24 DP 1086823 Crase Place, Grasmere

PREPARED FOR

Cowbridge Holdings

PREPARED BY

Site Plus Pty Ltd (Siteplus)

www.siteplus.com.au

Head Office: 2a Thomas Street, WOLLONGONG NSW 2500

Telephone: (02) 4227 4233
Fax: (02) 4227 4133
E-mail: info@siteplus.com.au

Camden Office: 12 View Street, CAMDEN NSW 2570

Telephone: (02) 4655 5877 Fax: (02) 4655 5024

E-mail: <u>camden@siteplus.com.au</u>

Copyright: This document is and shall remain the property of Site Plus (Siteplus) Pty Ltd. Unauthorised use of this document in any form whatsoever is prohibited.

Site Plus Pty. Ltd. (Incorporated in NSW) ACN 104 315 095

Document Tracking

Docur	nent Status	Report					
	ocation	T:\Projects\14154\Visual impact assessment					
Projec	t No.	14154			Date November 2014		
Rev	Author	Author		Approved			
No.		Name	Signature	Date	Name	Signature	Date
А	Draft Visual Assessment	KM		Nov 2014	VM		Nov 2014
В	Final Visual Assessment	KM		Dec 2014	VMcI		Dec 2014
	1		1				





TABLE OF CONTENTS

EXECUTIVE SUMMARYI			
1.0 1.1 1.2 1.3	INTRODUCTIONBackgroundProject OverviewSite Context	1 1	
2.0 2.1 2.2 2.3 2.4 2.5 2.6	VISUAL IMPACT ASSESSMENT Purpose and Methodology Field Investigation Scenic Quality Visual Absorption Capacity Visual Impact Rating Viewpoint Images		
3.0	MITIGATION	14	
4.0	CONCLUSION	15	
5.0	REFERENCES	16	



FIGURES

FIGURE 1.1 FIGURE 1.2 FIGURE 2.1 FIGURE 2.2	Indicative Subdivision Plan Regional Context Overview View Point Locations Viewpoint 1
FIGURE 2.3	Viewpoint 2
FIGURE 2.4	Viewpoint 3
FIGURE 2.5	Viewpoint 4
FIGURE 2.6	Viewpoint 5
FIGURE 2.7	Viewpoint 6
FIGURE 2.8	Viewpoint 7
FIGURE 2.9	Viewpoint 8
FIGURE 2.10	Viewpoint 9
FIGURE 2.11	Viewpoint 10
FIGURE 2.12	Viewpoint 11
FIGURE 2.13	Viewpoint 12

TABLES

TABLE 2.1 Viewpoint Location Details TABLE 2.2 Visual Impact Rating



EXECUTIVE SUMMARY

The visual impact assessment has been prepared by Site Plus Pty Ltd (Siteplus) on behalf of Cowbridge Holdings for a proposed rezoning and potential future subdivision at Crase Place, Grasmere. The assessment process was supported by the examination of:

- · Aerial photography,
- Contour maps,
- Photomontages and
- Detailed field inspections.

Locations with opportunities for views to the site were examined in relation to the existing character and the ability of the area to absorb the proposed development.

Whilst opportunities exist to see glimpses of the site from a number of places in the local surrounds, the subject site is most visible from its immediate vicinity.

The potential future development will visually impact on the area due to the change in landscape character. However, it is considered that the low visibility of the site in addition with the type and scale of the potential future subdivision allow it to blend in with the existing surrounding character as there are similar type subdivisions and infrastructure surrounding the site. The use of screen planting and other mitigation measures (as described in this report) would further ameliorate the visual impact. The visual impact of the completed development is likely to be acceptable for the area.

Proposed Rezoning Crase Place, Grasmere Site Plus Pty Ltd Project No. 14154 November 2014



1.0 INTRODUCTION

1.1 Background

Siteplus has been engaged to undertake a visual impact assessment of the proposed rezoning at lot 24 DP 1086823 Crase Place, Grasmere. This report forms part of the required documentation to proceed with the planning proposal.

1.2 Project Overview

It is proposed to rezone the subject site to R5 Large Lot Residential which will reflect the residential zoning of the land adjoining the site.

The proposed rezoning will allow the subdivision of the site and the erection of a dwelling on each of the lots. The proposed rezoning and associated future subdivision and development of the site is the subject of this visual assessment.

The indicative form of a possible future subdivision development is shown in Figure 1.1.



Figure 1.1 Indicative Subdivision Plan

Source: Siteplus

1.3 Site Context

The subject land is Lot 24 DP 1086823, Crase Place, Grasmere. The site is accessed via Crase Place which is a cul-de-sac. Werombi Road is located on the northern end of the property and the recently 'decommissioned' 'Old Oaks Road' along the eastern boundary.

Proposed Rezoning Crase Place, Grasmere Site Plus Pty Ltd Project No. 14154 December 2014



The site has an area of approximately 5.6ha. It has a gentle fall from east to west with an approximate fall of 5° - 10° and is vacant of any structures. The land is grassed and there is no significant vegetation on the site.

A drainage reserve traverses the property from the cul-de-sac in Crase Place to the adjoining property to the west (Lot 25 DP 1086823). This adjoining property is vegetated along the existing drainage line and feeds two dams located on the site. This adjoining lot essentially acts as a riparian buffer zone, filtering water run-off from adjacent properties.

The West Camden WRP is located to the north east of the subject property. Figure 1.2 shows the proposed site and its context.

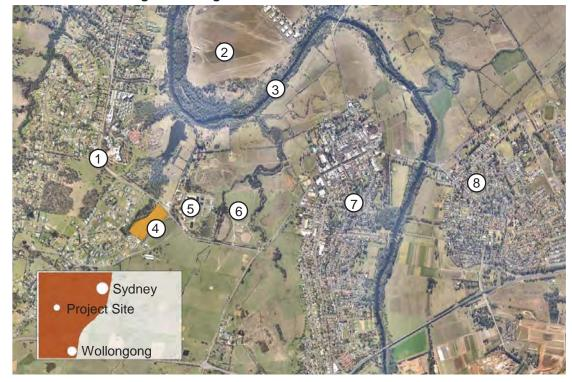


Figure 1.2 Regional Context Overview

Source: www.nearmap.com.au

- 1. Grasmere
- 2. Camden Airport
- 3. Nepean River
- 4. Subject Site
- 5. West Camden Water Recycling Plant
- 6. Camden Bicentennial Equestrian Park
- 7. Camden
- 8. Elderslie



2.0 VISUAL IMPACT ASSESSMENT

The visual impact assessment of the potential future subdivision has been undertaken through observation, evaluation of the existing landscape character, and analysis of the visual impact which could be caused by the proposed rezoning and its potential future development. Visual impacts relate to changes in the views experienced by people observing a landscape.

2.1 Purpose and Methodology

This report determines the visual impacts of the potential future subdivision and the anticipated change in the existing site context and character. It adopts the rationale that when the site is not visible, the visual impact is nil; when a small proportion of people view the site, the visual impact is relatively lower than when a large proportion of people view the site; and where the site is viewed for short periods of time, the visual impact is relatively lower than when the site were viewed for extended periods of time.

The visual impact assessment methodology involves the following stages:

- Desktop study of surveys, aerial photographs, locality maps and literature reviews;
- Review of the proposed rezoning and potential subdivision development within their existing context;
- Identification of key viewpoints;
- Detailed field inspection and site analysis;
- Determination of scenic quality of the site;
- Determination of visual absorption capacity of the site;
- Determination of visual impact rating of the site; and
- Recommendation of mitigation measures.

2.2 Field Investigation

Field investigations have been undertaken to enable Siteplus to develop a detailed understanding of the existing landscape character surrounding the site. Site visits to validate the results of the desktop study of potential viewpoints were conducted during November 2012. The objectives of the visits were:

 Examination of existing landform, elevations and characteristics surrounding the proposed development site.



- Identification of existing locations (viewpoints) from where the proposed development can be seen.
- Gathering of photographs from the key viewpoints to assist in the assessment process.

View locations (viewpoints) from within the locality surrounding the site were assessed. These viewpoints were identified on a map (Refer Figures 2.1). Images illustrating the views of the site are included in this report (Refer Figures 2.2 - 2.13).

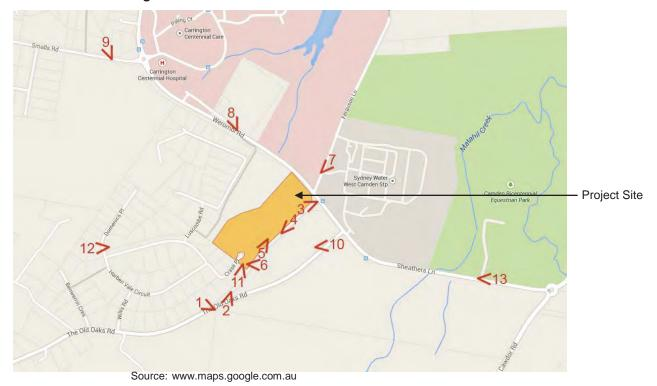


Figure 2.1 View Point Locations

Table 2.1 Viewpoint Location Details

Viewpoint Location Details			
Viewpoint Location	Direction of view		
1 – The Old Oaks Road	East		
2 - The Old Oaks Road	North		
3 - Decommissioned 'The Old Oaks Road' / Werombi Road	North East		
4 - Decommissioned 'The Old Oaks Road'	South West		
5 - Decommissioned 'The Old Oaks Road'	North		
6 - Decommissioned 'The Old Oaks Road'	West		
7 – Ferguson Lane	South West		
8 – Private Road off Werombi Road	South East		
9 – Smalls Road	South East		
10 - The Old Oaks Road	West		
11 – Subject site off Grase Place	North		
12 – Harben Vale Circuit	East		



2.3 Scenic Quality

Descriptions of the scenic quality have been qualified in the following categories:

- High Areas with a diversity of landscape elements or areas with visually prominent features of land form which may include escarpments, ridge lines, visually significant stands of vegetation, geological formations, rivers, beaches, parks, villages, city skylines or streetscape. Views from an elevated position are also usually of high scenic value.
- Moderate Land form or built features which tend to be common throughout the area and are not outstanding in visual quality.
- **Low** Areas with features of minimal diversity or variety.

The site of the potential future subdivision is bound by Large Lot Residential to the North West and Primary Production to the South East.

Residential subdivisions are already surrounding the subject site. The scenic quality that is presented as a consequence of a potential future development can be reasonably considered as being acceptable for its context. This indicates that it has a **moderate scenic quality** rating.

2.4 Visual Absorption Capacity

Visual absorption capacity can be described as an estimation of a landscape's ability to absorb a new development without creating a significant change in visual character and quality. One of the main factors influencing visual absorption capacity is the contrast between existing landscape character and the proposed development. The visual absorption capacity can be qualified in the following categories:

- High Existing landscape and built environment able to absorb development with no or minimal obstruction to significant views or desired character.
- Moderate Existing landscape able to absorb some development with moderate obstruction to significant views and desired character.
- Low Existing landscape unable to absorb development without a high degree of obstruction to significant views and desired landscape character.



The site of the proposed rezoning and potential future subdivision is located in an area which is evidently rural residential. The subject site is only visible from a few viewpoints within its proximate vicinity due to existing landform and vegetation. A R5 Large Lot Residential subdivision would be typical for the area and would not contrast with the existing rural residential character of the area as the surrounding subdivisions are very similar in type and scale. This indicates that the proposed rezoning and potential future subdivision development has a **high visual absorption capacity** rating.

2.5 Visual Impact Rating

The visual impact rating can be determined by comparing the scenic quality of a site with its visual absorption capacity. This cross referencing ensures that the viewer's emotional response to scenic quality is considered with respect to the capacity for change.

The ratings shown in the table below are described as:

- High Developments within this rating are likely to have a significant visual impact upon the scenic quality of the surrounding landscape character.
- Moderate Developments within this rating will have a visual impact upon a limited area at a local scale.
- **Low** Developments within this rating will not have significant visual impact.

Table 2.2 Visual Impact Rating

Visual Impact Rating					
		Scenic Quality			
Visual Absorption Capacity		Low	Moderate	High	
	Low	Moderate	High	High	
	Moderate	Low	Moderate	High	
	High	Low	Low	Moderate	

From the matrix shown above the visual impact rating for the site is **low**. This means that the potential future development would add dwellings to the area but would be consistent and typical of the surrounding rural residential area. There are existing subdivisions in the locality that are very similar in scale. Therefore the proposed development will blend into the surrounding locality and not contrast in character. The subject site is barely visible from surrounding areas due existing landform and vegetation.

In conjunction with the proposed screen plantings and other mitigation measure, as described in this report, the visual impact will not be significant for the area.



2.6 Viewpoint Images

Figure 2.2 – Viewpoint 1

View from Old Oaks Road looking East showing primary production and rural residential land surrounding the site.



Typical landscape character – looking towards east of subject site

Figure 2.3 – Viewpoint 2

View from Old Oaks Road overlooking existing rural residential subdivision. Project site and potential future subdivision hidden behind buildings and vegetation.



Subject Site

Existing rural residential subdivision



Figure 2.3 - Viewpoint 3

View from intersection of decommissioned Old Oaks Road / Werombi Road looking towards West Camden Water Recycling Plant. Plant is hardly visible because of tree / shrub screen planting.




Water Recycling Plant in background

Screen planting along Werombi Road

Figure 2.4 - Viewpoint 4

View along decommissioned Old Oaks Road with the potential future subdivision / subject site to the west. Existing topography doesn't allow for views into the site from this viewpoint.



Subject Site / Potential future subdivision not visible from this viewpoint

Decommissioned Old Oaks Road



Figure 2.5 - Viewpoint 5

View from highpoint along decommissioned Old Oaks Road overlooking sloping land of subject site. View towards existing rural fire station on Werombi Road.



Vegetation along existing drainage line on adjacent property

Subject site sloping towards existing vegetation line on neighbouring property

Figure 2.6 - Viewpoint 6

View from highpoint along decommissioned Old Oaks Road overlooking sloping land of subject site. View towards existing rural residential subdivision development to the south west.



Existing rural residential subdivision in background

Subject site sloping towards existing vegetation line on neighbouring property



Figure 2.7 - Viewpoint 7

View from Ferguson Lane towards subject site. The potential future subdivision would be visible from this viewpoint. Ferguson Lane is a no through road; therefore not many people would see the subdivision from this viewpoint. Screen planting along Werombi Road would ameliorate the view into the site.



Subject site / potential future subdivision

Ferguson Lane

Figure 2.8 - Viewpoint 8

View from a private road off Werombi Road looking towards the subject site. Existing vegetation and landform screen the lower part of the project site. Only glimpses of the elevated parts of the subject site are visible.



Elevated areas of subject site are visible

Werombi Road



Figure 2.9 - Viewpoint 9

View from Smalls Road towards subject site. Existing vegetation and landform don't allow any views into subject site.



Figure 2.10 - Viewpoint 10

View from Old Oaks Road towards subject site. The potential future subdivision site is not visible from this viewpoint due to existing landform.



Figure 2.11 – View overlooking subject site from an elevated position within the site (along site boundary, access from Crase Place). The site is partially visible due to existing landfrom.




Figure 2.12 - View from highpoint within existing rural residential subdivision (Harben Vale Circuit). Elevated area of the subject site is visible. Lower lying parts of the potential future subdivision would be screened by existing dwellings and vegetation.





Figure 2.13 - View from entrance to Camden Bicentennial Equestrian Park towards subject site. Subject site is not visible from this viewpoint due to existing landform.



Subject site behind hill

Entrance to Camden Bicentennial Equestrian Park



3.0 MITIGATION

The visual impact rating has been identified as **low**, nevertheless recommendations for mitigation measures should be considered to ensure the impacts are kept to a minimum. Recommendations include the following:

- The potential future subdivision development should be screened along it's boundary with large trees that are native to the area;
- Recessive colour schemes should be used for dwellings;
- Proposed built forms should show a consistent character with existing residential developments in the area;
- Urban treatments should be reduced where possible (e.g kerbs, gates, brick driveways, manicured turfed verges and properties);
- Native plant species should be used.



4.0 CONCLUSION

The Visual Impact Assessment has:

- Reviewed available documentation (ie aerials, maps and the potential future development site);
- Analysed the potential future development site and its context:
- Assessed existing views in relation to the existing landscape character;
- Assessed the scenic quality of the potential future subdivision development from various viewpoints;
- Assessed the visual absorption capacity of the potential future subdivision development from various views;
- Assessed the visual impact rating of the potential future subdivision development from various views;
- Identified mitigation measures.

The findings of this Visual Impact Assessment report are that the potential future development has a moderate Scenic Quality rating and high Visual Absorption Capacity rating which results in an overall **low** Visual Impact Rating.

This means that the proposed development will be visible from only a number of viewing locations. The most sensitive viewing locations would be views from directly surrounding the site. However, views towards the subject site would generally be similar in appearance to the existing rural residential environment surrounding the project site. The visual impact of the proposal, located in this rural residential area, is consistent in character with its surroundings, and does not reduce the visual amenity of the area. Also, the surrounding developments will neither completely conceal nor expose the potential future subdivision development but have the ability to reduce the visual impact from outside the site boundary. It is considered in conjunction with the proposed mitigation measures the visual impact will be acceptable for the Grasmere area.



5.0 REFERENCES

Grasmere Local Environmental Study – Final Report (planning workshop Australia 2001)

Berrybank Wind Farm Landscape and Visual Impact Assessment Final Report (Urbis 2009)

Preliminary Landscape Visual Character Assessment for the Sisters Wind Farm (WAX design space 2008)

Taringa Substation – Visual Impact Assessment (Urbis 2010)

Visual Impact Assessment for a dredge material management area H for BHPBIO (SKM 2009)

Visual Impact Assessment Cross Street Double Bay (architectus 2009)

Visual Impact Assessment report - Wyong area coal joint venture (Andrews Neil Urban Design Group 2009)

Visual Impact Assessment – proposed bulk liquids storage facility Marstel Teminals, Kooragang Island (HLA Envirosciences Pty Limited 2007)

APPENDIX K Part 2 Land Capability



Air Quality Assessment

10 Crase Place, Grasmere, NSW

Site Plus Pty Ltd
On behalf of Cowbridge Holdings Pty Ltd



15th June 2015

Project No. 3014.216





Air Quality Assessment

10 Crase Place, Grasmere, NSW

Prepared for:

SITE PLUS PTY LTD on behalf of Cowbridge Holdings Pty Ltd

Prepared by:

KMH Environmental Suite 902, Level 9, North Tower 1-5 Railway Street Chatswood NSW 2067

PO Box 5487 West Chatswood NSW 1515

Phone: (02) 9468 9300 Fax: (02) 8008 1600

Document Control Log

Revision No.	Amendment	Date	Prepared By	Checked By	Approved By
0	Draft	27/03/2015	SN	AP	AP
1	Final	30/03/2015	SN	AP	AP
2	Re-issue	15/06/2015	SN	AP	KGH

© KMH Environmental 2015

The information contained in this document produced by KMH Environmental is solely for the use of the Client identified on the cover sheet for the purpose for which it has been prepared and KMH Environmental undertakes no duty to or accepts any responsibility to any third party who may rely upon this document.

All rights reserved. No section or element of this document may be removed from this document, reproduced, electronically stored or transmitted in any form without the written permission of KMH Environmental.

TABLE OF CONTENTS

Glos	sary an	d Abbreviations	iii
Exe	cutive S	ummary	iv
1.	Introd	uction	1
	1.1.	Background	1
	1.2.	Methodology of assessment	4
2.	Locati	ion	5
	2.1.	Terrain	5
3.	Odoui	r Assessment	5
	3.1.	Emission Points	5
4.	Regul	atory Aspects of Odour and Its Assessment	8
	4.1.	The Odour Threshold	8
	4.2.	NSW Best Practice Guidelines and Regulatory Frameworks	8
	4.3.	Putting regulation and guidance into practice	9
5.	Backg	ground Air Quality	10
	5.1.	The NSW EPA Air Quality Monitoring Network	10
	5.2.	Local Sources of Emissions and Pollutants	11
6.	Model	lling Parameters	12
	6.1.	Modelling Parameters	12
	6.2.	Meteorological Data	12
	6.3.	Background Data	12
	6.4.	Emission Sources and Rates	12
7.	Model	lling Assessment Findings	14
8.	Concl	usions	18
Pofe	roncos		10

FIGURES

Figure 2 – Current Land Zoning Map [Source: Camden LEP 2010]	Figure 1 – Location of proposed residential premises [Source: Google Earth, March 2015]	. 1
Figure 4 – Location of Proposed Residential Development [Source: Camden Council 2014]	Figure 2 – Current Land Zoning Map [Source: Camden LEP 2010]	. 2
Figure 5 – Location of final ventilation exhaust discharge stack [Source: GHD – West Camden Biosolids Upgrade and Amplification – AWA Seminar 2013]	Figure 3 – Location of proposed subdivision plan [Source: Sydney Water 2011b]	2
Biosolids Upgrade and Amplification – AWA Seminar 2013]	Figure 4 – Location of Proposed Residential Development [Source: Camden Council 2014]	5
Figure 7 – Camden Airport Weather Station AWS Relative to the Site [Source: Google Earth, March 2015]		
2015]		-
6.0 - including contribution by the new digester		
6.0 – in relation to the proposed development site		
TABLES Table 1 – West Camden WRP Stack Discharge Parameters 6 Table 2 – Impact assessment criteria for complex mixtures of Odorous Air Pollutants (nose-response time average, 99 th percentile [source: Department of Environment and Conservation (NSW), 2005]		
Table 1 – West Camden WRP Stack Discharge Parameters	· · · · · · · · · · · · · · · · · · ·	,
Table 2 – Impact assessment criteria for complex mixtures of Odorous Air Pollutants (nose-response time average, 99 th percentile [source: Department of Environment and Conservation (NSW), 2005]	TABLES	
time average, 99 th percentile [source: Department of Environment and Conservation (NSW), 2005]	Table 1 – West Camden WRP Stack Discharge Parameters	6
Table 4 – NSW EPA POEO Public Register (NSW EPA website last visited 23/03/2015)	time average, 99th percentile [source: Department of Environment and Conservation (NSV	۷),
Table 5 – Modelling parameters	Table 3 – Camden Annual Mean for Climate Data (OEH 2015b)	11
	Table 4 – NSW EPA POEO Public Register (NSW EPA website last visited 23/03/2015)	11
Table 6 – Stack source modelling values	Table 5 – Modelling parameters	12
3	Table 6 – Stack source modelling values	13

APPENDICES

Appendix A - Ausplume Output



Glossary and Abbreviations

AWS Automatic Weather Station

AQI Air Quality Index

BoM Bureau of Meteorology

CO Carbon Monoxide

CO₂ Carbon Dioxide

CH₄ Methane

CH₃SH Methyl Mercaptan

DEC NSW Department of Environment and Conservation

EPA Environment Protection Authority

FAT Feed Averaging Tank

GLC Ground level concentration

ha Hectare

H₂S Hydrogen Sulphide

m³/s Cubic metres per second

LEP Local Environmental Plan

LGA Local Government Area

NEPH Nepholemeter

NO₂ Nitrogen dioxide

O₃ Ozone

OEH NSW Office of Environment and Heritage

OU Odour Unit

OUV/s Odour Unit Volume per second with units (OU.m³/s)

POEO Act NSW Protection of the Environment Operations Act 1997

REF Review of Environmental Factors



Executive Summary

Site Plus Pty Ltd (Site Plus), on behalf of proponent Cowbridge Holdings Pty Ltd, proposes to seek the rezoning of Part Lot 24 DP 1086823, 10 Crase Place, Grasmere, NSW ("the site") from RU1 – Primary Production to R5 – Large Lot Residential. KMH Environmental Pty Ltd (KMH) has been commissioned to prepare an odour impact assessment in relation to these parcels of land. The site is located approximately 300 metres away from Sydney Water Corporation's (Sydney Water) West Camden Water Recycling Plant (WRP).

The purpose of this odour impact assessment is to determine whether, based on the information available, if odorous air emissions from the plant are likely to exceed the current standards for residential properties under normal operating conditions. As a consequence of recent upgrades to the WRP including an additional digester to meet future process demand, there is the potential for residents at properties near the WRP to experience odour nuisance from the WRP.

Sewerage treatment plants have the potential to produce and release a number of odorous compounds, but usually the most common and problematic of these is hydrogen sulphide (H2S) gas. Sydney Water identified Methane (CH4) to be the main gaseous compound with some methyl mercaptan (CH3SH) and H2S responsible for odour emissions from the WRP.

In 2011 Sydney Water prepared an REF for the installation of a new third anaerobic digester. The odour outputs from the plant were modelled using an Ausplume model. That modelling did not include potential odours from the new digester. Sydney Water undertook to re-model the odour emissions after full commissioning of the new digester and stable operation of the plant. At the time of this report, that re-modelling exercise has not been completed by Sydney Water.

KMH has subsequently completed Level 2 Dispersion Modelling for the potential odour emissions from the new digester. The air quality assessment was conducted in accordance with guidelines from New South Wales (NSW) Office of Environment and Heritage (OEH) and NSW DEC air quality assessment and modelling guidelines ("Assessment and management of odour from stationary sources in New South Wales"). The application of these guidelines is required by Camden Council under their Development Control Plans for this area.

KMH's modelling has focussed on odour emissions from the new digester stack using digester design criteria from Sydney Water's odour control unit standard specification with a discharge less than 500 odour units (OU). The outputs of that modelling exercise has been combined with Sydney Water's 2011 modelling to allow an assessment of the odour emissions from the entire plant (including the new digester) to be made.

The atmospheric dispersion modelling of emissions expected from the operational phase of the upgraded WRP taking into account background pollutant data from the local monitoring station at Camden Airport Automatic Weather Station (AWS) approximately 2.7 km north-east from the site indicates that emissions from the WRP are not expected to exceed the relevant air quality guideline criteria.

The results of the Level 2 dispersion modelling exercise indicate that odour emissions from the digester stack, modelled under site-specific meteorological and terrain scenario, at the maximum output design criteria of the odour control unit installed at the WRP, would have ground level concentrations (GLC) at the site below the 2 OU level. The resulting modelled concentrations for odour, lead to the conclusion that normal operations at the WRP should not present air quality issues for the site.

The modelling results also indicate that residential development outside the 300 m buffer zone is not likely to experience any more odour issues from the WRP, than existing properties on Case Place.

It should be noted that this modelling has assumed that the emissions from the stack do not exceed the maximum output design criteria from the odour control unit (500 OU). The modelling undertaken did not consider potential impacts from uncontrolled fugitive emissions or process upsets.



1. Introduction

1.1. Background

A subdivision and rezoning is proposed at Part Lot 24 DP 1086823, 10 Crase Place, Grasmere, NSW ("the site") having an area of approximately 5.6ha as shown outlined in the middle of Figure 1. The site is located at the end of Crase Place, Grasmere in the Camden Local Government Area (LGA). The property is bound by Werombi Road to the north, The Old Oaks Road to the east, existing residential development to the south and an unnamed watercourse to the west. The West Camden Water Recycling Plant (WRP) is located to the north-east of the site.



Figure 1 - Location of proposed residential premises [Source: Google Earth, March 2015]

The proposed rezoning and minimum lot size amendments would result in four (4) additional large residential allotments. The purpose of the Planning Proposal is to rezone part of the eastern side of the site to R5 – Large Lot Residential. The majority of the site is currently zoned RU1 – Primary Production and partially zoned R5 – Large Lot Residential on the south-western side as shown in Figure 2 below.



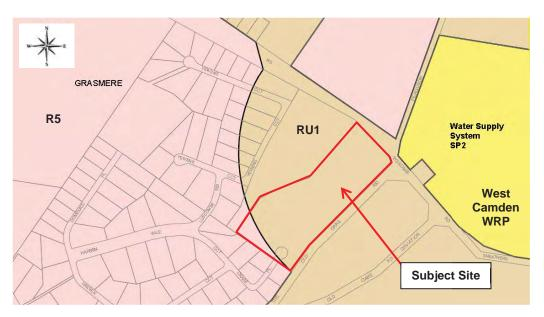


Figure 2 - Current Land Zoning Map [Source: Camden LEP 2010]

Development of the site is currently limited by an odour buffer boundary from West Camden WRP which is owned and operated by Sydney Water Corporation (Sydney Water). Figure 3 shows the odour buffer boundary derived from an iterative process conducted by Sydney Water, represented by a white dotted line. Initially plans had been prepared by Site Plus Pty Ltd (Site Plus) for Sydney Water following the upgrade of the WRP which showed the 'odour boundary' could be adjusted. Sydney Water advised they had no issue with the development of the site if development occurred beyond 300m of the boundary of the WRP. Sydney Water's response essentially amended the odour buffer from 400m to 300m. This enables the indicative development envisaged in Figure 3 from which all investigations have occurred.



Figure 3 – Location of proposed subdivision plan [Source: Sydney Water 2011b]



In order to meet the requirements of the Camden Council for the proposed development, there is a requirement for an air quality report to assess the potential odour emissions emanating from the additional digesters and gas burner at the West Camden WRP. The report is required to assess the level of pollutants on the surrounding area and compare against Air Quality Guidelines issued by the NSW Environment Protection Authority (EPA).

The decision report 'West Camden Water Recycling Plant (WRP): Biosolids Treatment Upgrade and Amplification' Project Review of Environmental Factors (REF), prepared by Sydney Water dated July 2011 highlights a shortcoming in an earlier odour modelling report where the NSW EPA had identified that the odour created from the new digester should have been included in the modelling. Further, the OEH suggested that additional management or monitoring of this impact should have been included in the mitigation strategy. Due to the exclusion of the digester odour from the earlier modelling, Camden Council is concerned that the 2 OU contour line (offensive odour line) as reported in the REF may be larger than what was reported.

KMH Environmental Pty Ltd (KMH) was engaged by Site Plus, on behalf of proponent Cowbridge Holdings Pty Ltd, to undertake an air quality assessment to include the impact of the proposed upgrades at West Camden WRP. This report assesses the air quality impact of the entire WRP, including the new digester, to the surrounding areas and compares the results with air quality guidelines for the purpose of demonstrating that the site will not impact on the proposed nearby residential properties.

The modification to the West Camden WRP comprised a new gas phase anaerobic digester which is similar to the existing two digesters. Sydney Water (2011a, p.42) noted the associated new facilities to include:

- a heat exchanger that would heat sludge prior to it being fed to the acid phase digesters.
- one gas phase anaerobic digester and two acid phase mesophilic digesters. The gas phase digester would be a 13 m diameter concrete tank with a floating roof, the same height as the existing digesters. New mixing and heating equipment (heat exchanger, macerators, sludge circulation pumps and hot water pumps) would be provided for this tank.
- The two acid phase digesters would be smaller concrete tanks and would have their own sludge circulation pumps, macerators, hot water pumps and heaters.
- a standby 500 kW water heater to provide 100% capacity backup for the existing heater.
- a sludge transfer pumping station. This pumping station would transfer sludge between the
 digesters and the feed averaging tank (FAT). The pumping station would be built adjacent to
 the acid phase digesters and would consist of two steel silos with conical bottoms with a total
 height of about 4.5 m in a bunded area of approximately 10.1 m x 4.6 m.
- a waste gas burner and stack. The new waste gas stack would be the same height as the
 existing gas stack, approximately 4 to 5 m. The new waste gas burner would burn the digester
 gas from the acid phase digesters and work as a duty standby for the existing waste gas
 burner.
- a two storey digester control building. The lower floor would house the sludge pumps and the upper floor would house the new heater, hot water pumps, heat exchangers and control room. The new control room would be approximately 11 m x 15 m and would be of concrete and brick construction. The control building would be located between the existing digesters and new gas phase digester. The top level of this building would be lower than the digester roof level.
- associated pipework, electrical and control works.



1.2. Methodology of assessment

KMH's assessment has used the results of the modelling undertaken by Sydney Water in 2011 (odour modelling of the site operations, that did not include the new digester) and extended that modelling to include the potential odour impacts of the new digester. The results of the assessment, is presented as a consolidated odour contour in Figure 8 in Section 7.

Air quality at the site and surrounding area was assessed using the following methodology:

- The identification of likely local sources of emissions (type and concentration);
- Proposed odour management practices associated with operation and maintenance;
- Examination of nearby buildings, local topography and meteorology and how they may affect the dispersion from the emission stack;
- Examination of the background air quality in the vicinity through use of data from the NSW Air Quality Monitoring Network;
- Dispersion Modelling of identified sources of emissions to determine a "source contribution concentration"; and
- Assessment of the resulting concentration against air quality parameters, leading to:
- Conclusions and findings.



2. Location

The location of the proposed residential development is Lot 24 DP 1086823 at 10 Crase Place, Grasmere, NSW as shown by the red outline in Figure 4. The objective of the Planning Proposal is to rezone the south-western lots to R5 – Large Lot Residential.

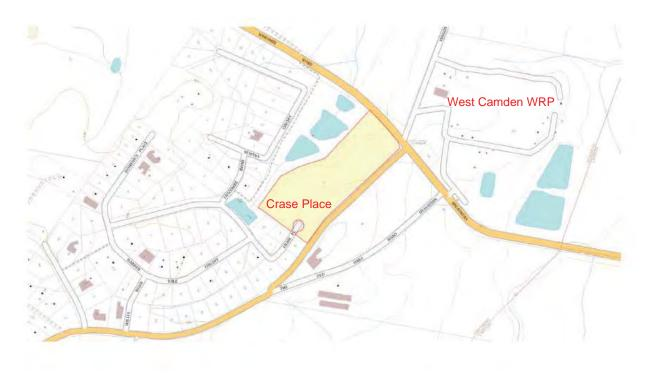


Figure 4 - Location of Proposed Residential Development [Source: Camden Council 2014]

2.1. Terrain

The site is vacant of any structures, faces the north-west and has a gentle fall from east to west with an approximate fall of 12% that gently slopes towards the drainage line and three large water supply dams on the north-western boundary. The surrounding land is characterised by large rural lots on undulating hills. The residential allotments will be located on the land closest to Crase Place on the south-western side of the subject lot (see Figure 3).

3. Odour Assessment

3.1. Emission Points

The odour generated from West Camden WRP has the potential to cause significant nuisance to nearby residences if not treated onsite before discharge. The new waste gas burner will treat emissions from the acid phase digesters and also work as a duty standby for the existing waste gas burner. Therefore, only one final emission duty and standby discharge stack as a point source has been used in the modelling to confirm emissions from WRP (Sydney Water, 2011a p.42). Other emission discharge stack parameters including a conservative stack exit temperature modelled as the mean ambient temperature are shown in Table 1.



3.1.1. Stack Height, Velocity and Location

The new digester stack design is critical to achieving good dispersion and dilution of odours. The height, velocity and location of the digester burner discharge stack are all important factors in reducing the odour impact. Inadequate height of the discharge stack is one of the main reasons for odour nuisance from stack emissions. The height, location and separation distance of the discharge stack reduces the impact of building wake effects on the plume. A velocity discharge of 10-15 m/s will provide moderate dispersion and force the discharging plume out of any building wake.

Appropriate odour mitigation management will reduce the severity of odour emanating from the site. Sydney Water has outlined standard design criteria in *Odour Control Unit Standard Specification BMIS Doc Number ACP0004* (Sydney Water, 2011c, p.8 & p.11). The vent stack is designed to maximise the air velocity out of the top of the stack to obtain maximum dilution with the surrounding air. Discharge velocity at the exit is at least 15 m/s for all equipment and odour control units (OCUs) ensure odour concentration as measured at the exit of the vent stack is below 500 OU.

The new digester and gas burner stack will be the same as the two existing units located nearby (See Figure 5). The stack height will be between 4 and 5 metres (Sydney Water, 2011a, p 70). A conservative height of 4 m has been used for the modelling of emissions as shown in Table 1 and Table 3. The discharge vent stack height shall generally comply with the Sewerage Code of Australia for vent stacks (14m above ground level) unless otherwise agreed by Sydney Water to be acceptable.

The West Camden WRP upgrade is estimated to treat at total of 8,480 tonnes of biosolids (78% moisture content) per annum by the year 2021-2022 based on an average increase of 5% per year (Sydney Water, 2011a, p.64).

Based on the information available, a conservative assumption has been made that the same volume of air is displaced from the stack. The design flowrate will be a minimum of six times the airspace/headspace volume displaced per hour (Sydney Water, 2011c, p.8). Therefore, the displacement flowrate is 0.0022 m³/s based on a density of 1.39 m³/tonne for sewage sludge.

Table 1 – West Camden WRP Stack Discharge Parameters

Stack Modelling Parameters	Discharge Stack
Velocity at exit (m/s)	15
Flow rate at exit (L/s)	2.2
Height (m)	4
Area at exit (m²)	0.0001
Internal diameter at exit (m)	0.014
Temperature at exit (°C)	17



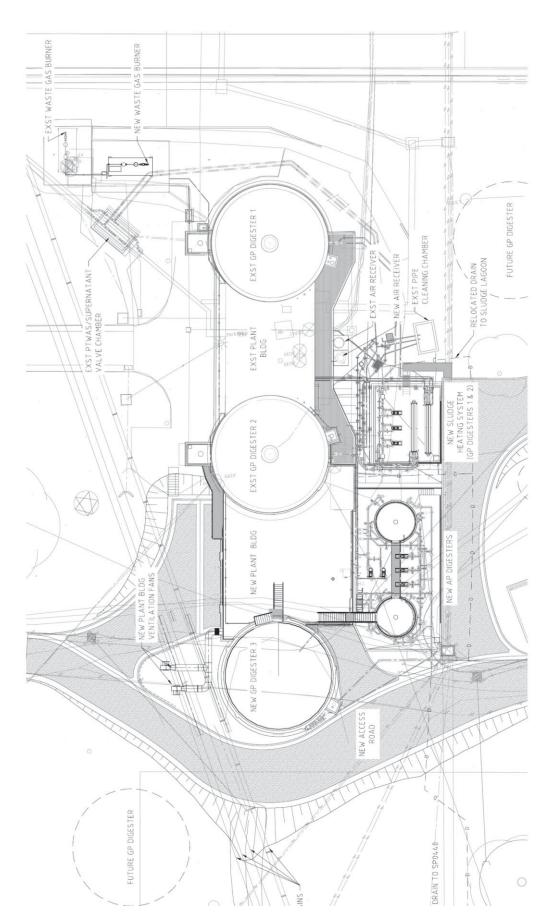


Figure 5 - Location of final ventilation exhaust discharge stack [Source: GHD - West Camden Biosolids Upgrade and Amplification - AWA Seminar 2013]





4. Regulatory Aspects of Odour and Its Assessment

4.1. The Odour Threshold

The odour loading is expected to be 500 Odour Units (OU) at the stack exit based on design criteria of OCUs (Sydney Water, 2011c, p.8). Methane (CH_4), hydrogen sulphide (H_2S) and methyl mercaptan (CH_3SH) are considered to be the principal compounds responsible for odour emissions from the West Camden WRP (Sydney Water, 2011a, p.53).

Odour nuisance is a sensory property that refers to the theoretical minimum concentration that produces an olfactory response or sensation. The point at which an odour is detected is called the 'odour threshold' and is defined as 1 OU.

In practice, the character of a particular odour can be judged by the receiver's reaction to it. DEC (2006a, p.20 & 2006b, p.4) advised the level at which an odour is perceived to be of nuisance can range from 2 OU to 10 OU depending on a combination of a number of factors including: odour quality; odour intensity; odour frequency, timing and duration; population sensitivity; background level; public expectation; source characteristics; and health effects.

4.2. NSW Best Practice Guidelines and Regulatory Frameworks

The regulatory aspects of odour management and assessment are described in the following documents:

- Approved Methods for the Modelling and Assessment of Air Pollutants in New South Wales,
 Department of Environment and Conservation (DEC), August 2005, ISBN 1 74137 488 X
- Technical Framework Assessment and Management of Odour from Stationary Sources in New South Wales, Department of Environment and Conservation (DEC), November 2006a, ISBN 174 137 459 6.
- Technical Notes Assessment and Management of Odour from Stationary Sources in New South Wales, Department of Environment and Conservation (DEC), November 2006b, ISBN 174 137 461 8.

The current odour performance criteria provided in the 'Approved Methods for the Modelling and Assessment of Air Pollutants in New South Wales' by DEC (2005), are based on a sliding scale relating to the population density of an area, as the response to an odour impact can vary significantly over a given population. The criteria assume that within a densely populated area there will be a greater potential for individuals within the community to be 'annoyed' by a given odour event.

Odour impact assessment criteria are summarised below in Table 2.



Table 2 – Impact assessment criteria for complex mixtures of Odorous Air Pollutants (nose-response time average, 99th percentile [source: Department of Environment and Conservation (NSW), 2005]

Population of Affected Community	Impact Assessment Criteria (OU)
Urban (≥2000 people)	2
~500 people	3
~125 people	4
~30 people	5
~10 people	6
Single rural residence (≤2 people)	7

According to the Approved Methods for the Modelling and Assessment of Air Pollutants in New South Wales (DEC, 2005), in order to avoid substantial complaints about odour annoyance among an exposed population, odour concentrations in air should not be allowed to exceed 7 OU for an hour averaging period for a single rural residence and 2 OU for an urban development.

In setting these odour performance goals, DEC considered it to be reasonable that the prescribed odour levels are infringed for no more than one percent of the time. That is, compliance is required for 99 percent of the year (99th percentile).

There are three levels of dispersion modelling assessment that can be performed to determine whether odour is likely to be an issue. Level 1 assessment is the most basic and uses generic modelling data to determine if criteria have been met, while other levels of assessment are more data-intensive, such as Level 2 uses site specific data that includes both meteorological and terrain data and Level 3 incorporates actual measurements taken over a specific timescale. A Level 3 assessment may either be selected by the proponent from the outset or carried out in circumstances, where a DA has failed a Level 2 assessment.

4.3. Putting regulation and guidance into practice

It would seem likely, with respect to the information provided in the documents listed above, that for the proposed site to receive approval for a Development Application, it will need to be shown to planners, through a Level 2 Dispersion Modelling Exercise, that nearby sensitive receptors including residential dwellings are not likely to experience odour above the 2 OU odour threshold for 99% of the time, from the West Camden WRP. The modelling exercise undertaken assumes Sydney Water follow their design criteria and implement good operational and maintenance practice to minimise odour emissions in the surrounding area.





5. Background Air Quality

5.1. The NSW EPA Air Quality Monitoring Network

The New South Wales Environment Protection Authority (NSW EPA) operates a number of air quality monitoring stations around the greater metropolitan Sydney area. There is no monitoring station in Grasmere itself. The nearest monitoring station is located in Camden, approximately 2.7 km north-east from the site. The location of Camden monitoring station is shown in the map below (see Figure 6).



Figure 6 – Air quality monitoring station network [Office of Heritage and Environment website, 2015a]

The following pollutants are measured at Camden monitoring station:

- Ozone (O₃) hourly and rolling 4 hour
- Nitrogen dioxides (NO₂)
- Carbon monoxide (CO) rolling 8 hour
- Particulate matter 10 microns and under (PM₁₀)
- Particulate matter 2.5 microns and under (PM_{2.5})
- Visibility of fine particulate matter, size fraction not defined nepholemeter (NEPH)

Background pollutant data from the local monitoring station at Camden is representative of air pollution at Grasmere. The review indicated that these pollutants are not expected to exceed their relevant air quality guideline criteria in combination of the emissions produced from the operation of West Camden WRP.

The Bureau of Meteorology (BoM) operate a weather monitoring station at Camden Airport AWS (Station No. 68192), which is located approximately 2.7 km north-east of the site (see Figure 7). The average climate and rainfall statistics since 1943 are presented in Table 3. No information was available on evaporation.



Table 3 – Camden Annual Mean for Climate Data (OEH 2015b)

011 . 5 .	Rainfall	Tempera	ature (°C)	Wind (km/h)		
Climate Data	(mm)	Minimum Maxir		9am conditions	3pm conditions	
Mean	764.3	10.2	23.7	7.0	15.9	



Figure 7 - Camden Airport Weather Station AWS Relative to the Site [Source: Google Earth, March 2015]

5.2. Local Sources of Emissions and Pollutants

The EPA POEO Public Register includes West Camden Sewage Treatment System (WRP) on Lot 1 DP 703240 (including the Sewage Treatment Plant at the corner of Sheathers and Ferguson Lanes) listed in the Grasmere area. There is no additional potential point source emission capable of slightly raising odour GLC around the Grasmere area. Table 4 summarises the only site in the Grasmere area.

Table 4 – NSW EPA POEO Public Register (NSW EPA website last visited 23/03/2015)

No.	POEO License Number	Status	Issued Date	Name	Location	Distanc e from Site	Activity Description
1	1675	Issued	25-May-00	Sydney Water Corporation	CORNER OF SHEATHERS AND FERGUSON LANES, GRASMERE, NSW 2570	300m	Sewage treatment processing by small plants >5,000- 10,000ML discharge



6. Modelling Parameters

6.1. Modelling Parameters

For this assessment, dispersion modelling was conducted using Ausplume v6.0 to determine the ground level concentration (GLC) of odour from the new West Camden WRP digester and gas burner stack.

The stack discharge includes process gases from the new digester burner. It was assumed that the equipment is maintained in a proper and efficient condition according to Australian Standards and government regulations. The significant modelling input parameters are summarised in Table 5.

Table 5 - Modelling parameters

Parameter	Configuration / Assigned Value
Terrain effects	Horizontal Plumes
Terrain file	Grasmere – based on 90m resolution gap filled SRTM data (100 m resolution covers 4 km by 4 km)
Meteorological data	Camden Airport Data - MET file
Background concentration	Ignored
Source Type	Stack Source (See Table 6 for parameters)
Possible hours of emission	24
Averaging Time	1 hour
Land use	Rolling rural / residential (surface roughness 0.4 m)
Percentile Rank	100 th percentile

6.2. Meteorological Data

Camden Airport AWS metfile data was used in the dispersion model exercise. This meteorological data is designed to return results expected at Grasmere in accordance with Level 2 assessment requirements.

6.3. Background Data

For the purposes of dispersion modelling it has been assumed that the background concentration of modelled parameters is negligible as outlined in Section 5.

6.4. Emission Sources and Rates

Operation of the West Camden WRP has the potential to impact upon air quality in the surrounding area. Unstable digester operation will cause potential foaming and odour problems. Potential odours emitted by the treatment plant digesters and discharged via a duty standby gas burner stack are typically composed of methane (CH4) and carbon dioxide (CO2) with traces of sulphur (S) based gases such as hydrogen sulphide (H2S) and methyl mercaptan (CH3SH) (Sydney Water, 2011a, p.53).

Project No.3014.216 - Air Quality Assessment – 10 Crase Place, Grasmere Rev 2



Sydney Water (2011a, p.80 and 20011b, p.14 & p.35) has committed to implement the following extra odour mitigation measures:

- Ensure biosolids products continues to meet the Grade 'B' or better stabilisation requirements described in the OEH guidelines for the use and disposal of biosolids products (NSW EPA, 1997);
- Maintain ability to re-use all biosolids;
- Odour monitoring post commissioning phase to include specific digester odour monitoring;
- Odour modelling and reporting of the West Camden site to be undertaken incorporating this new odour monitoring data; and
- Odour monitoring will be undertaken on the WRP sludge system post commissioning to provide a total image of the impact of the process change.

An odour concentration of 1.12 OUV/s has been used for modelling purposes based on information recorded by Sydney Water in the *Odour Control Unit: Standard Specification* (January 2011c) and *Review of Environmental Factors: West Camden WRP – Biosolids Treatment Upgrade and Amplification* (Sydney Water 2011a) to characterise odour strength. There is no specific data available on odour emission rates from West Camden WRP. For the purpose of this Odour Assessment of emissions at the boundary, the odour emission rate of 500 OU at the stack for West Camden WRP is used as the odour concentration for WRP along with the parameters listed in Table 6.

Table 6 - Stack source modelling values

Stack Source	Easting Coordinate (m)	Northing Coordinate (m)	Exit Diameter (m)	Exit Height (m)	Discharge Ventilation (m/s)	Discharge Ventilation (m³/s)	Odour Emission Rate (OUV/s)
OCU Exhaust Vent	285905	6228922	0.014	4	15	0.0022	1.12





7. Modelling Assessment Findings

The potential offsite odour effects from the operations of the West Camden WRP digesters are predicted to be below the air quality guideline criteria. This is due to a number of factors:

- Implementation of Sydney Water's OCUs in accordance with Sydney Water's standard specifications;
- Sydney Water management of operation and maintenance of site equipment in a proper and efficient condition; and
- Configuration of emission points in a location conducive to dispersion (away from residents and the site).

The highest odour emission level from the new digesters, modelled under the site meteorological scenario, at the maximum output design criteria from the stack is 4×10^{-5} OU (odour unit) approximately 900m from the site. The results of the Level 2 dispersion modelling exercise are shown in Appendix A.

The Ausplume modelling reported in 2011 for the REF did not include this odour impact from the new digester. The odour contribution from the new digester combined with the Ausplume modelling impact reported in the REF is unlikely to result in ground level concentrations that would exceed the minimum DEC (2005) impact assessment criteria level of 2 OU for urban development at the site.

The reproduced 2OU contour line (offensive odour line) from Sydney Water is shown below in Figure 8 as the red polyline. This includes the minor impact from the new digester. The addition of the new digester is unlikely to change the 2OU contour line. There is not likely to be any major impact from new digester as they will be a minor contribution to the odour impact from West Camden WRP.

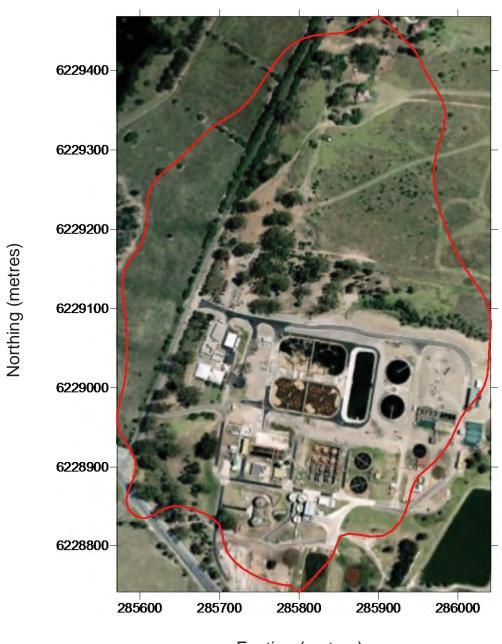
Figure 8 shows the West Camden WRP 2OU contour line from the Ausplume modelling reported in 2011 for the REF that represents the inclusion of the new digester. The dispersion modelling results indicate that the site is not likely to experience odour issues from the West Camden WRP (see Figure 9).

The majority of the wind on site is observed to be from the south and south-west. To consider the impact on the surrounding residential properties, wind rose data from the Bureau of Meteorology site at Camden Airport AWS (BoM, 2014) Air Monitoring Station were considered (located approximately 2.7 km north-east of the site). This is shown in Figure 10. Annual average wind rose plots from 9am winds indicate that the prevailing wind directions are predominantly from the south-western quadrants and to a lesser extent all other directions.





West Camden WRP



Easting (metres)

Figure 8 – Sydney Water's West Camden WRP 2 odour unit contour line modelled using Ausplume 6.0 - including contribution by the new digester

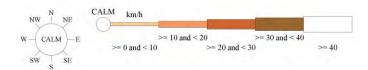




Figure 9 – Sydney Water's West Camden WRP odour impact on the site as modelled using Ausplume 6.0 – in relation to the proposed development site







9 am 12727 Total Observations

Calm 45%

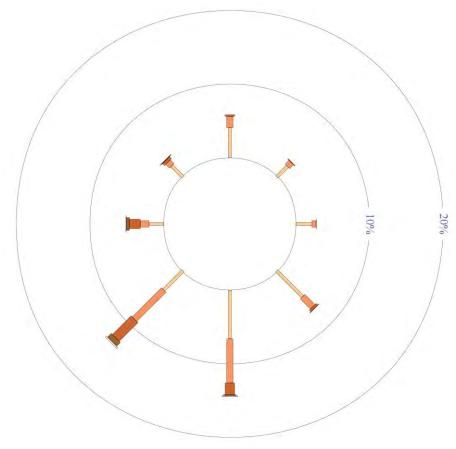


Figure 10 – Rose of Wind direction versus Wind speed in km/h at 9 am (01 Jan 1943 to 30 Sep 2010)

Camden Airport AWS [source: Bureau of Meteorology, 2014]



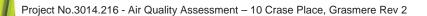
8. Conclusions

The dispersion modelling results related to the Sydney Water West Camden WRP show the maximum air quality impact is significantly less than 2 odour units (OU) outside the 300 separation boundary. This is well below the 2 OU ground level concentrations (GLC) criterion at the proposed residential lots at 10 Crase Place, Grasmere.

Further consideration of the seasonal wind roses, identify the majority of wind will be from the south-west and towards the north-east that may disperse any odour away from the site and proposed residential properties.

The dispersion modelling concentration results for odour lead to the conclusion that operations of the new digester and associated equipment at the West Camden WRP should not present air quality issues including odour nuisance for nearby residents at 10 Crase Place, Grasmere.

In conclusion, an acceptable odour impact beyond 300 m from the West Camden WRP site boundary is likely at the proposed residential development on Crase Place with implementation of Sydney Water's OCUs and management strategies to limit odour discharge to 500 OU.





References

Camden Council (2014) *Draft Planning Proposal Amendment No. 32 Crase Place, Grasmere May 2014*, June 2014 (Version 2).

Camden Local Environmental Plan (LEP) 2015, *Land Zoning Map Sheet LZN_004*. Map Identification Number: 1450_COM_LZN_004_010_20120202.

Bureau of Meteorology (BoM) (2014) Meteorological observations as measured at Automatic Weather Stations (AWS) – Camden Airport.

Department of Environment and Conservation (DEC), August 2005, Approved Methods for the Modelling and Assessment of Air Pollutants in New South Wales.

Department of Environment and Conservation (DEC), November 2006a, Technical Framework - Assessment and Management of Odour from Stationary Sources in New South Wales.

Department of Environment and Conservation (DEC), November 2006b, Technical Notes - Assessment and Management of Odour from Stationary Sources in New South Wales.

Environment Agency (2011) Additional guidance for: H4 Odour Management: How to comply with your environmental permit.

GHD (2013), West Camden Biosolids Treatment Upgrade and Amplification – AWA Seminar 14 August 2013, Presentation.

NEPC (National Environment Protection Council, Canberra (1998) *Ambient Air – National Environment Protection Measure for Ambient Air Quality.*

NSW, Protection of the Environment Operations Act 1997 (POEO Act).

Office of Environment and Heritage (OEH) (2015a). Map of monitoring stations http://www.environment.nsw.gov.au/AQMS/aqi.htm

Office of Environment and Heritage (OEH) (2015b). Annual Average Pollutant Data Search of Air Quality Data. Product IDCJCM0028 Prepared at Thu 19 Mar 2015 01:48:42 AM EST http://www.environment.nsw.gov.au/AQMS/search.htm

Sydney Water (July 2011a), *REF West Camden Water Recycling Plant, Review of Environmental Factors: West Camden Water Recycling Plant: Biosolids Treatment Upgrade and Amplification Project.* Publication number SW336 7/11.

Sydney Water (September 2011b), REF West Camden Water Recycling Plant, Decision Report: West Camden Water Recycling Plant: Biosolids Treatment Upgrade and Amplification Project. Publication number SW 639/11.

Sydney Water (January 2011c), Odour Control Unit – Standard Specification. BMIS Doc Number ACP0004 (Sydney Water, 2011).



Appendix A

AUSPLUME OUTPUT



10 Crase Place Grasmere NSW

Concentration or deposition	Concentration
Emission rate units	OUV/second
Concentration units	Odour_Units
Units conversion factor	1.00E+00
Constant background concentration	0.00E+00
Terrain effects	Horizontal plumes
Smooth stability class changes?	No .
Other stability class adjustments ("urban modes")	None
Ignore building wake effects?	No
Decay coefficient (unless overridden by met. file)	0.000
Anemometer height	10 m
Roughness height at the wind vane site	0.300 m
Averaging time for sigma-theta values	60 min.

DISPERSION CURVES

Horizontal dispersion curves for sources <100m high	Sigma-theta
Vertical dispersion curves for sources <100m high	Pasquill-Gifford
Horizontal dispersion curves for sources >100m high	Briggs Rural
Vertical dispersion curves for sources >100m high	Briggs Rural
Enhance horizontal plume spreads for buoyancy?	Yes
Enhance vertical plume spreads for buoyancy?	Yes
Adjust horizontal P-G formulae for roughness height?	Yes
Adjust vertical P-G formulae for roughness height?	Yes
Roughness height	0.400m
Adjustment for wind directional shear	None

PLUME RISE OPTIONS

Gradual plume rise?	Yes
Stack-tip downwash included?	Yes
Building downwash algorithm:	PRIME method.
Entrainment coeff. for neutral & stable lapse rates	0.60,0.60
Partial penetration of elevated inversions?	No
Disregard temp. gradients in the hourly met. file?	No

and in the absence of boundary-layer potential temperature gradients given by the hourly met. file, a value from the following table (in K/m) is used:

Wind Speed									
Category	Α	В	tabilit C	D	E	F			
1	0.000	0.000	0.000	0.000	0.020	0.035			
2	0.000	0.000	0.000	0.000	0.020	0.035			
4	0.000	0.000		0.000	0.020	0.035			
5	0.000	0.000	0.000	0.000	0.020	0.035			
6	0.000	0.000	0.000	0.000	0.020	0.035			
WIND SPEED CATE Boundaries betw		gories	(in m/s) are:	1.54,	3.09,	5.14,	8.23,	10.80
WIND PROFILE EXPONENTS: "Irwin Urban" values (unless overridden by met. file)									
AVERAGING TIMES									

10 Crase Place Grasmere NSW SOURCE CHARACTERISTICS

STACK SOURCE: FINAL

X(m) Y(m) Ground Elev. Stack Height Diameter Temperature Speed 285905 6228922 Om 4m 0.01m 17C 15.0m/s

No building wake effects.
(Constant) emission rate = 1.12E+00 OUV/second
No gravitational settling or scavenging.

1 _____

1 hour

10 Crase Place Grasmere NSW RECEPTOR LOCATIONS

```
The Cartesian receptor grid has the following x-values (or eastings):
           283368.m 283468.m 283568.m
                                          283668.m
 283268.m
                                                     283768.m
           284068.m
                     284168.m
                                284268.m
                                           284368.m
                                                     284468.m
 283968.m
                                                                284568.m
 284668.m
           284768.m
                      284868.m
                                284968.m
                                           285068.m
                                                     285168.m
                                                                285268.m
                      285568.m
                                285668.m
 285368.m
           285468.m
                                           285768.m
                                                     285868.m
                                                                285968.m
                     286268.m
 286068.m
           286168.m
                                286368.m
                                           286468.m
                                                     286568.m
                                                                286668.m
286768.m 286868.m
                               287068.m
                     286968.m
                                          287168.m
                                                     287268.m
and these y-values (or northings):
6226589.m 6226689.m 6226789.m 6226889.m 6226989.m 6227089.m 6227189.m
6227289.m 6227389.m 6227489.m 6227589.m 6227689.m 6227789.m 6227889.m
6227989.m 6228089.m 6228189.m 6228289.m 6228389.m 6228489.m 6228589.m
6228689.m 6228789.m 6228889.m 6228989.m 6229089.m 6229189.m 6229289.m
6229389.m 6229489.m 6229589.m 6229689.m 6229789.m 6229889.m 6229989.m
6230089.m 6230189.m 6230289.m 6230389.m 6230489.m 6230589.m
```

METEOROLOGICAL DATA : BoM Camden AWS Data BoM Camden Clouds SydneyAP Uair

	r can v	Averaging time	= 1 hour	uses (111 00	our_orric
Rank	Value	Time Recorded hour,date	Co (* de	ordinates notes polar)	
1	4.72E-05	14,03/06/12	(286268,	6229189,	0.0)
2	4.71E-05	11,26/07/12	(286168,	6229189,	0.0)
3	4.70E-05	13,03/06/12	(286268,	6229189,	0.0)
4	4.69E-05	10,16/06/12	(286268,	6228989,	0.0)
5	4.69E-05	10,26/07/12	(286268,	6229189,	0.0)
6	4.67E-05	09,22/05/12	(286168,	6228789,	0.0)
7	4.67E-05	09,12/07/12	(286268,	6229189,	0.0)
8	4.67E-05	09,04/02/12	(286268,	6228789,	0.0)
9	4.65E-05	08,04/10/12	(286168,	6228789,	0.0)
10	4.65E-05	08,04/02/12	(286268,	6228789,	0.0)
11	4.63E-05	08,03/03/12	(286268,	6228689,	0.0)
12	4.63E-05	11,10/07/12	(286168,	6228789,	0.0)
13	4.63E-05	08,28/11/12	(286168,	6228889,	0.0)
14	4.63E-05	08,24/09/12	(286168,	6228889,	0.0)
15	4.62E-05	07.14/10/12	(286168,	6228989,	0.0)
16	4.62E-05	07,28/11/12	(286168,	6228889,	0.0)
17	4.62E-05	09,03/08/12	(286168,	6228989,	0.0)
18	4.62E-05	09,05/09/12	(286168,	6228889,	0.0)
19	4.62E-05	09,30/12/12	(286268,	6228689,	
20	4.62E-05	08,14/02/12	(286168,	6228989,	0.0)
21	4.61E-05	12,10/07/12	(286168,	6228789,	0.0)
22	4.61E-05 4.61E-05	09,10/07/12 08,05/09/12	(286168,	6228789,	0.0)
23 24	4.61E-05	11,02/06/12	(286168, (286168,	6228889, 6228889,	0.0)
25	4.61E-05	09,02/06/12	(286168,	6228889,	0.0)
26	4.60E-05	08,04/11/12	(286168,	6228989,	0.0)
27	4.60E-05	09,02/09/12	(286168,	6228989,	0.0)
28	4.60E-05	10,21/04/12	(286168,	6228789,	0.0)
29 30	4.59E-05 4.59E-05	08,05/04/12 08,23/01/12	(286168,	6228889,	0.0)
31	4.59E-05	11,11/07/12	(286168, (286168,	6228989,	0.0)
32	4.59E-05	09,23/06/12	(286168,	6228889,	0.0)
33	4.58E-05	09,30/04/12	(286168,	6228789,	0.0)
34	4.58E-05	10,10/07/12	(286168,	6228789,	0.0)
35	4.58E-05	07,04/11/12	(286168,	6228989,	0.0)
36	4.58E-05	10,04/02/12	(286268,	6228789,	0.0)
37	4.57E-05	09,05/04/12	(286168,	6228889,	
38	4.57E-05	09.11/03/12	(286168,	6228889,	0.0)
39	4.56E-05	08,30/12/12	(286168,	6228789,	0.0)
40	4.55E-05	09,14/03/12	(286168,	6229089,	0.0)
41	4.54E-05	08,26/09/12	(286168,	6228889,	0.0)
42	4.54E-05	08,07/01/12	(286168,	6229089,	0.0)
43	4.54E-05	10,23/06/12	(286168,	6228889,	0.0)
44	4.54E-05	08,20/09/12	(286168,	6229089,	0.0)
45	4.53E-05	07,23/01/12	(286168,	6228789,	0.0)
46	4.53E-05	09,07/04/12	(286168,	6228789,	
47	4.53E-05	10,01/08/12	(286168,	6228789,	0.0)
48	4.53E-05	12,13/07/12	(286168,	6228989,	
49	4.52E-05	09,03/03/12 08,14/03/12	(286268,	6228689,	0.0)
50 51	4.51E-05 4.50E-05	10,02/06/12	(286168, (286268,		0.0)
52	4.50E-05	13,10/05/12	(286168,	6228989,	0.0)
53	4.49E-05	12,15/06/12	(285868,	6228489,	0.0)
54	4.49E-05	09,15/06/12	(285868,	6228489,	0.0)
55	4.49E-05	07,07/01/12	(286168,	6229089,	0.0)
56	4.48E-05	10,30/04/12	(286168,	6228789,	0.0)
57	4.48E-05	09,29/08/12	(286168,	6228989,	
58 59	4.48E-05 4.48E-05	09,04/08/12 09,14/08/12	(286168,	6228989,	0.0)
60	4.47E-05	11,16/06/12	(286168, (286268,	6228889, 6228989,	0.0)
61	4.47E-05	08,11/03/12	(286168,	6228889,	0.0)
62	4.47E-05	13,15/06/12	(285868,	6228489,	0.0)
63	4.46E-05	13,13/07/12	(286168,	6228989,	0.0)
64	4.46E-05	09,11/10/12	(286268,	6228789,	0.0)
65	4.46E-05	07,10/11/12	(286168,	6229089,	0.0)
66	4.46E-05	09,26/07/12	(286168,	6229089,	0.0)
67	4.46E-05	10,23/05/12	(286168,	6229089,	0.0)
68	4.43E-05	08,22/10/12	(286168,	6229089,	
69	4.43E-05	09,23/05/12	(286168,	6229089,	0.0)
70	4.43E-05	14,03/02/12	(285968,	6228489,	0.0)
71	4.43E-05	11,30/06/12	(286168,	6228889,	
72	4.42E-05	07,16/10/12	(286168,	6228989,	0.0)
73	4.40E-05	11,15/06/12	(285868,	6228489,	0.0)
74	4.40E-05	10,15/06/12	(285868,	6228489,	0.0)
75	4.39E-05	10,09/03/12	(286068,	6228789,	0.0)
76	4.36E-05	09,21/03/12	(286168,	6228689,	0.0)
77	4.32E-05	08,13/03/12	(286168,	6229089,	
78	4.31E-05	13,08/05/12	(286068,	6228689,	0.0)
79	4.31E-05	14,10/07/12	(286068,	6228689,	0.0)
80	4.31E-05	17,26/02/12	(286068,	6228689,	
81	4.30E-05	13,10/07/12	(286068,	6228689,	0.0)
82	4.29E-05	11,11/05/12	(286068,	6228689,	0.0)
83	4.28E-05	12,21/06/12	(286168,	6228789,	0.0)
84	4.28E-05	07,02/02/12	(286168,	6229289,	0.0)
85	4.28E-05	11,04/08/12	(286068,	6228689,	0.0)
86	4.28E-05	09,09/05/12	(286068,	6228689,	0.0)
87	4.26E-05	10,04/08/12	(286068,	6228689,	0.0)
88	4.22E-05	13,08/06/12	(286168,	6229089,	
89	4.21E-05	09,20/09/12	(286068,	6228689,	0.0)
90	4.20E-05	07,26/10/12	(286068,	6229189,	0.0)
91	4.19E-05	14,21/06/12	(286068,	6229189,	
92	4.19E-05	13,21/06/12	(286068,	6229189,	0.0)
93	4.18E-05	07,14/12/12	(286068,	6229189,	
94	4.18E-05	11,24/05/12	(286068,	6229189,	0.0)
95	4.17E-05	08,01/01/12	(286068,	6228689,	0.0)
96	4.17E-05	07,01/01/12	(286068,	6228689,	0.0)
97	4.17E-05	12,19/04/12	(286068,	6228589,	0.0)
98	4.16E-05	07,25/01/12	(286168,	6229089,	0.0)
99	4.16E-05	09,13/03/12	(286168,	6229089,	
100	4.15E-05	16,26/02/12	(286168,	6228489,	0.0)

APPENDIX L

Air Quality Assessment



Air Quality Assessment

10 Crase Place, Grasmere, NSW

Site Plus Pty Ltd
On behalf of Cowbridge Holdings Pty Ltd



15th June 2015

Project No. 3014.216





Air Quality Assessment

10 Crase Place, Grasmere, NSW

Prepared for:

SITE PLUS PTY LTD on behalf of Cowbridge Holdings Pty Ltd

Prepared by:

KMH Environmental Suite 902, Level 9, North Tower 1-5 Railway Street Chatswood NSW 2067

PO Box 5487 West Chatswood NSW 1515

Phone: (02) 9468 9300 Fax: (02) 8008 1600

Document Control Log

Revision No.	Amendment	Date	Prepared By	Checked By	Approved By
0	Draft	27/03/2015	SN	AP	AP
1	Final	30/03/2015	SN	AP	AP
2	Re-issue	15/06/2015	SN	AP	KGH

© KMH Environmental 2015

The information contained in this document produced by KMH Environmental is solely for the use of the Client identified on the cover sheet for the purpose for which it has been prepared and KMH Environmental undertakes no duty to or accepts any responsibility to any third party who may rely upon this document.

All rights reserved. No section or element of this document may be removed from this document, reproduced, electronically stored or transmitted in any form without the written permission of KMH Environmental.

TABLE OF CONTENTS

Glos	sary an	d Abbreviations	iii
Exe	cutive S	ummary	iv
1.	Introd	uction	1
	1.1.	Background	1
	1.2.	Methodology of assessment	4
2.	Locati	ion	5
	2.1.	Terrain	5
3.	Odoui	r Assessment	5
	3.1.	Emission Points	5
4.	Regul	atory Aspects of Odour and Its Assessment	8
	4.1.	The Odour Threshold	8
	4.2.	NSW Best Practice Guidelines and Regulatory Frameworks	8
	4.3.	Putting regulation and guidance into practice	9
5.	Backg	ground Air Quality	10
	5.1.	The NSW EPA Air Quality Monitoring Network	10
	5.2.	Local Sources of Emissions and Pollutants	11
6.	Model	lling Parameters	12
	6.1.	Modelling Parameters	12
	6.2.	Meteorological Data	12
	6.3.	Background Data	12
	6.4.	Emission Sources and Rates	12
7.	Model	lling Assessment Findings	14
8.	Concl	usions	18
Pofe	roncos		10

FIGURES

Figure 2 – Current Land Zoning Map [Source: Camden LEP 2010]	Figure 1 – Location of proposed residential premises [Source: Google Earth, March 2015]	. 1
Figure 4 – Location of Proposed Residential Development [Source: Camden Council 2014]	Figure 2 – Current Land Zoning Map [Source: Camden LEP 2010]	. 2
Figure 5 – Location of final ventilation exhaust discharge stack [Source: GHD – West Camden Biosolids Upgrade and Amplification – AWA Seminar 2013]	Figure 3 – Location of proposed subdivision plan [Source: Sydney Water 2011b]	2
Biosolids Upgrade and Amplification – AWA Seminar 2013]	Figure 4 – Location of Proposed Residential Development [Source: Camden Council 2014]	5
Figure 7 – Camden Airport Weather Station AWS Relative to the Site [Source: Google Earth, March 2015]		
2015]		-
6.0 - including contribution by the new digester		
6.0 – in relation to the proposed development site		
TABLES Table 1 – West Camden WRP Stack Discharge Parameters 6 Table 2 – Impact assessment criteria for complex mixtures of Odorous Air Pollutants (nose-response time average, 99 th percentile [source: Department of Environment and Conservation (NSW), 2005]		
Table 1 – West Camden WRP Stack Discharge Parameters	· · · · · · · · · · · · · · · · · · ·	,
Table 2 – Impact assessment criteria for complex mixtures of Odorous Air Pollutants (nose-response time average, 99 th percentile [source: Department of Environment and Conservation (NSW), 2005]	TABLES	
time average, 99 th percentile [source: Department of Environment and Conservation (NSW), 2005]	Table 1 – West Camden WRP Stack Discharge Parameters	6
Table 4 – NSW EPA POEO Public Register (NSW EPA website last visited 23/03/2015)	time average, 99th percentile [source: Department of Environment and Conservation (NSV	۷),
Table 5 – Modelling parameters	Table 3 – Camden Annual Mean for Climate Data (OEH 2015b)	11
	Table 4 – NSW EPA POEO Public Register (NSW EPA website last visited 23/03/2015)	11
Table 6 – Stack source modelling values	Table 5 – Modelling parameters	12
3	Table 6 – Stack source modelling values	13

APPENDICES

Appendix A - Ausplume Output



Glossary and Abbreviations

AWS Automatic Weather Station

AQI Air Quality Index

BoM Bureau of Meteorology

CO Carbon Monoxide

CO₂ Carbon Dioxide

CH₄ Methane

CH₃SH Methyl Mercaptan

DEC NSW Department of Environment and Conservation

EPA Environment Protection Authority

FAT Feed Averaging Tank

GLC Ground level concentration

ha Hectare

H₂S Hydrogen Sulphide

m³/s Cubic metres per second

LEP Local Environmental Plan

LGA Local Government Area

NEPH Nepholemeter

NO₂ Nitrogen dioxide

O₃ Ozone

OEH NSW Office of Environment and Heritage

OU Odour Unit

OUV/s Odour Unit Volume per second with units (OU.m³/s)

POEO Act NSW Protection of the Environment Operations Act 1997

REF Review of Environmental Factors



Executive Summary

Site Plus Pty Ltd (Site Plus), on behalf of proponent Cowbridge Holdings Pty Ltd, proposes to seek the rezoning of Part Lot 24 DP 1086823, 10 Crase Place, Grasmere, NSW ("the site") from RU1 – Primary Production to R5 – Large Lot Residential. KMH Environmental Pty Ltd (KMH) has been commissioned to prepare an odour impact assessment in relation to these parcels of land. The site is located approximately 300 metres away from Sydney Water Corporation's (Sydney Water) West Camden Water Recycling Plant (WRP).

The purpose of this odour impact assessment is to determine whether, based on the information available, if odorous air emissions from the plant are likely to exceed the current standards for residential properties under normal operating conditions. As a consequence of recent upgrades to the WRP including an additional digester to meet future process demand, there is the potential for residents at properties near the WRP to experience odour nuisance from the WRP.

Sewerage treatment plants have the potential to produce and release a number of odorous compounds, but usually the most common and problematic of these is hydrogen sulphide (H2S) gas. Sydney Water identified Methane (CH4) to be the main gaseous compound with some methyl mercaptan (CH3SH) and H2S responsible for odour emissions from the WRP.

In 2011 Sydney Water prepared an REF for the installation of a new third anaerobic digester. The odour outputs from the plant were modelled using an Ausplume model. That modelling did not include potential odours from the new digester. Sydney Water undertook to re-model the odour emissions after full commissioning of the new digester and stable operation of the plant. At the time of this report, that re-modelling exercise has not been completed by Sydney Water.

KMH has subsequently completed Level 2 Dispersion Modelling for the potential odour emissions from the new digester. The air quality assessment was conducted in accordance with guidelines from New South Wales (NSW) Office of Environment and Heritage (OEH) and NSW DEC air quality assessment and modelling guidelines ("Assessment and management of odour from stationary sources in New South Wales"). The application of these guidelines is required by Camden Council under their Development Control Plans for this area.

KMH's modelling has focussed on odour emissions from the new digester stack using digester design criteria from Sydney Water's odour control unit standard specification with a discharge less than 500 odour units (OU). The outputs of that modelling exercise has been combined with Sydney Water's 2011 modelling to allow an assessment of the odour emissions from the entire plant (including the new digester) to be made.

The atmospheric dispersion modelling of emissions expected from the operational phase of the upgraded WRP taking into account background pollutant data from the local monitoring station at Camden Airport Automatic Weather Station (AWS) approximately 2.7 km north-east from the site indicates that emissions from the WRP are not expected to exceed the relevant air quality guideline criteria.

The results of the Level 2 dispersion modelling exercise indicate that odour emissions from the digester stack, modelled under site-specific meteorological and terrain scenario, at the maximum output design criteria of the odour control unit installed at the WRP, would have ground level concentrations (GLC) at the site below the 2 OU level. The resulting modelled concentrations for odour, lead to the conclusion that normal operations at the WRP should not present air quality issues for the site.

The modelling results also indicate that residential development outside the 300 m buffer zone is not likely to experience any more odour issues from the WRP, than existing properties on Case Place.

It should be noted that this modelling has assumed that the emissions from the stack do not exceed the maximum output design criteria from the odour control unit (500 OU). The modelling undertaken did not consider potential impacts from uncontrolled fugitive emissions or process upsets.



1. Introduction

1.1. Background

A subdivision and rezoning is proposed at Part Lot 24 DP 1086823, 10 Crase Place, Grasmere, NSW ("the site") having an area of approximately 5.6ha as shown outlined in the middle of Figure 1. The site is located at the end of Crase Place, Grasmere in the Camden Local Government Area (LGA). The property is bound by Werombi Road to the north, The Old Oaks Road to the east, existing residential development to the south and an unnamed watercourse to the west. The West Camden Water Recycling Plant (WRP) is located to the north-east of the site.



Figure 1 - Location of proposed residential premises [Source: Google Earth, March 2015]

The proposed rezoning and minimum lot size amendments would result in four (4) additional large residential allotments. The purpose of the Planning Proposal is to rezone part of the eastern side of the site to R5 – Large Lot Residential. The majority of the site is currently zoned RU1 – Primary Production and partially zoned R5 – Large Lot Residential on the south-western side as shown in Figure 2 below.






Figure 2 - Current Land Zoning Map [Source: Camden LEP 2010]

Development of the site is currently limited by an odour buffer boundary from West Camden WRP which is owned and operated by Sydney Water Corporation (Sydney Water). Figure 3 shows the odour buffer boundary derived from an iterative process conducted by Sydney Water, represented by a white dotted line. Initially plans had been prepared by Site Plus Pty Ltd (Site Plus) for Sydney Water following the upgrade of the WRP which showed the 'odour boundary' could be adjusted. Sydney Water advised they had no issue with the development of the site if development occurred beyond 300m of the boundary of the WRP. Sydney Water's response essentially amended the odour buffer from 400m to 300m. This enables the indicative development envisaged in Figure 3 from which all investigations have occurred.



Figure 3 – Location of proposed subdivision plan [Source: Sydney Water 2011b]



In order to meet the requirements of the Camden Council for the proposed development, there is a requirement for an air quality report to assess the potential odour emissions emanating from the additional digesters and gas burner at the West Camden WRP. The report is required to assess the level of pollutants on the surrounding area and compare against Air Quality Guidelines issued by the NSW Environment Protection Authority (EPA).

The decision report 'West Camden Water Recycling Plant (WRP): Biosolids Treatment Upgrade and Amplification' Project Review of Environmental Factors (REF), prepared by Sydney Water dated July 2011 highlights a shortcoming in an earlier odour modelling report where the NSW EPA had identified that the odour created from the new digester should have been included in the modelling. Further, the OEH suggested that additional management or monitoring of this impact should have been included in the mitigation strategy. Due to the exclusion of the digester odour from the earlier modelling, Camden Council is concerned that the 2 OU contour line (offensive odour line) as reported in the REF may be larger than what was reported.

KMH Environmental Pty Ltd (KMH) was engaged by Site Plus, on behalf of proponent Cowbridge Holdings Pty Ltd, to undertake an air quality assessment to include the impact of the proposed upgrades at West Camden WRP. This report assesses the air quality impact of the entire WRP, including the new digester, to the surrounding areas and compares the results with air quality guidelines for the purpose of demonstrating that the site will not impact on the proposed nearby residential properties.

The modification to the West Camden WRP comprised a new gas phase anaerobic digester which is similar to the existing two digesters. Sydney Water (2011a, p.42) noted the associated new facilities to include:

- a heat exchanger that would heat sludge prior to it being fed to the acid phase digesters.
- one gas phase anaerobic digester and two acid phase mesophilic digesters. The gas phase digester would be a 13 m diameter concrete tank with a floating roof, the same height as the existing digesters. New mixing and heating equipment (heat exchanger, macerators, sludge circulation pumps and hot water pumps) would be provided for this tank.
- The two acid phase digesters would be smaller concrete tanks and would have their own sludge circulation pumps, macerators, hot water pumps and heaters.
- a standby 500 kW water heater to provide 100% capacity backup for the existing heater.
- a sludge transfer pumping station. This pumping station would transfer sludge between the
 digesters and the feed averaging tank (FAT). The pumping station would be built adjacent to
 the acid phase digesters and would consist of two steel silos with conical bottoms with a total
 height of about 4.5 m in a bunded area of approximately 10.1 m x 4.6 m.
- a waste gas burner and stack. The new waste gas stack would be the same height as the
 existing gas stack, approximately 4 to 5 m. The new waste gas burner would burn the digester
 gas from the acid phase digesters and work as a duty standby for the existing waste gas
 burner.
- a two storey digester control building. The lower floor would house the sludge pumps and the upper floor would house the new heater, hot water pumps, heat exchangers and control room. The new control room would be approximately 11 m x 15 m and would be of concrete and brick construction. The control building would be located between the existing digesters and new gas phase digester. The top level of this building would be lower than the digester roof level.
- associated pipework, electrical and control works.



1.2. Methodology of assessment

KMH's assessment has used the results of the modelling undertaken by Sydney Water in 2011 (odour modelling of the site operations, that did not include the new digester) and extended that modelling to include the potential odour impacts of the new digester. The results of the assessment, is presented as a consolidated odour contour in Figure 8 in Section 7.

Air quality at the site and surrounding area was assessed using the following methodology:

- The identification of likely local sources of emissions (type and concentration);
- Proposed odour management practices associated with operation and maintenance;
- Examination of nearby buildings, local topography and meteorology and how they may affect the dispersion from the emission stack;
- Examination of the background air quality in the vicinity through use of data from the NSW Air Quality Monitoring Network;
- Dispersion Modelling of identified sources of emissions to determine a "source contribution concentration"; and
- Assessment of the resulting concentration against air quality parameters, leading to:
- Conclusions and findings.



2. Location

The location of the proposed residential development is Lot 24 DP 1086823 at 10 Crase Place, Grasmere, NSW as shown by the red outline in Figure 4. The objective of the Planning Proposal is to rezone the south-western lots to R5 – Large Lot Residential.




Figure 4 - Location of Proposed Residential Development [Source: Camden Council 2014]

2.1. Terrain

The site is vacant of any structures, faces the north-west and has a gentle fall from east to west with an approximate fall of 12% that gently slopes towards the drainage line and three large water supply dams on the north-western boundary. The surrounding land is characterised by large rural lots on undulating hills. The residential allotments will be located on the land closest to Crase Place on the south-western side of the subject lot (see Figure 3).

3. Odour Assessment

3.1. Emission Points

The odour generated from West Camden WRP has the potential to cause significant nuisance to nearby residences if not treated onsite before discharge. The new waste gas burner will treat emissions from the acid phase digesters and also work as a duty standby for the existing waste gas burner. Therefore, only one final emission duty and standby discharge stack as a point source has been used in the modelling to confirm emissions from WRP (Sydney Water, 2011a p.42). Other emission discharge stack parameters including a conservative stack exit temperature modelled as the mean ambient temperature are shown in Table 1.



3.1.1. Stack Height, Velocity and Location

The new digester stack design is critical to achieving good dispersion and dilution of odours. The height, velocity and location of the digester burner discharge stack are all important factors in reducing the odour impact. Inadequate height of the discharge stack is one of the main reasons for odour nuisance from stack emissions. The height, location and separation distance of the discharge stack reduces the impact of building wake effects on the plume. A velocity discharge of 10-15 m/s will provide moderate dispersion and force the discharging plume out of any building wake.

Appropriate odour mitigation management will reduce the severity of odour emanating from the site. Sydney Water has outlined standard design criteria in *Odour Control Unit Standard Specification BMIS Doc Number ACP0004* (Sydney Water, 2011c, p.8 & p.11). The vent stack is designed to maximise the air velocity out of the top of the stack to obtain maximum dilution with the surrounding air. Discharge velocity at the exit is at least 15 m/s for all equipment and odour control units (OCUs) ensure odour concentration as measured at the exit of the vent stack is below 500 OU.

The new digester and gas burner stack will be the same as the two existing units located nearby (See Figure 5). The stack height will be between 4 and 5 metres (Sydney Water, 2011a, p 70). A conservative height of 4 m has been used for the modelling of emissions as shown in Table 1 and Table 3. The discharge vent stack height shall generally comply with the Sewerage Code of Australia for vent stacks (14m above ground level) unless otherwise agreed by Sydney Water to be acceptable.

The West Camden WRP upgrade is estimated to treat at total of 8,480 tonnes of biosolids (78% moisture content) per annum by the year 2021-2022 based on an average increase of 5% per year (Sydney Water, 2011a, p.64).

Based on the information available, a conservative assumption has been made that the same volume of air is displaced from the stack. The design flowrate will be a minimum of six times the airspace/headspace volume displaced per hour (Sydney Water, 2011c, p.8). Therefore, the displacement flowrate is 0.0022 m³/s based on a density of 1.39 m³/tonne for sewage sludge.

Table 1 – West Camden WRP Stack Discharge Parameters

Stack Modelling Parameters	Discharge Stack
Velocity at exit (m/s)	15
Flow rate at exit (L/s)	2.2
Height (m)	4
Area at exit (m²)	0.0001
Internal diameter at exit (m)	0.014
Temperature at exit (°C)	17






Figure 5 - Location of final ventilation exhaust discharge stack [Source: GHD - West Camden Biosolids Upgrade and Amplification - AWA Seminar 2013]





4. Regulatory Aspects of Odour and Its Assessment

4.1. The Odour Threshold

The odour loading is expected to be 500 Odour Units (OU) at the stack exit based on design criteria of OCUs (Sydney Water, 2011c, p.8). Methane (CH_4), hydrogen sulphide (H_2S) and methyl mercaptan (CH_3SH) are considered to be the principal compounds responsible for odour emissions from the West Camden WRP (Sydney Water, 2011a, p.53).

Odour nuisance is a sensory property that refers to the theoretical minimum concentration that produces an olfactory response or sensation. The point at which an odour is detected is called the 'odour threshold' and is defined as 1 OU.

In practice, the character of a particular odour can be judged by the receiver's reaction to it. DEC (2006a, p.20 & 2006b, p.4) advised the level at which an odour is perceived to be of nuisance can range from 2 OU to 10 OU depending on a combination of a number of factors including: odour quality; odour intensity; odour frequency, timing and duration; population sensitivity; background level; public expectation; source characteristics; and health effects.

4.2. NSW Best Practice Guidelines and Regulatory Frameworks

The regulatory aspects of odour management and assessment are described in the following documents:

- Approved Methods for the Modelling and Assessment of Air Pollutants in New South Wales,
 Department of Environment and Conservation (DEC), August 2005, ISBN 1 74137 488 X
- Technical Framework Assessment and Management of Odour from Stationary Sources in New South Wales, Department of Environment and Conservation (DEC), November 2006a, ISBN 174 137 459 6.
- Technical Notes Assessment and Management of Odour from Stationary Sources in New South Wales, Department of Environment and Conservation (DEC), November 2006b, ISBN 174 137 461 8.

The current odour performance criteria provided in the 'Approved Methods for the Modelling and Assessment of Air Pollutants in New South Wales' by DEC (2005), are based on a sliding scale relating to the population density of an area, as the response to an odour impact can vary significantly over a given population. The criteria assume that within a densely populated area there will be a greater potential for individuals within the community to be 'annoyed' by a given odour event.

Odour impact assessment criteria are summarised below in Table 2.



Table 2 – Impact assessment criteria for complex mixtures of Odorous Air Pollutants (nose-response time average, 99th percentile [source: Department of Environment and Conservation (NSW), 2005]

Population of Affected Community	Impact Assessment Criteria (OU)
Urban (≥2000 people)	2
~500 people	3
~125 people	4
~30 people	5
~10 people	6
Single rural residence (≤2 people)	7

According to the Approved Methods for the Modelling and Assessment of Air Pollutants in New South Wales (DEC, 2005), in order to avoid substantial complaints about odour annoyance among an exposed population, odour concentrations in air should not be allowed to exceed 7 OU for an hour averaging period for a single rural residence and 2 OU for an urban development.

In setting these odour performance goals, DEC considered it to be reasonable that the prescribed odour levels are infringed for no more than one percent of the time. That is, compliance is required for 99 percent of the year (99th percentile).

There are three levels of dispersion modelling assessment that can be performed to determine whether odour is likely to be an issue. Level 1 assessment is the most basic and uses generic modelling data to determine if criteria have been met, while other levels of assessment are more data-intensive, such as Level 2 uses site specific data that includes both meteorological and terrain data and Level 3 incorporates actual measurements taken over a specific timescale. A Level 3 assessment may either be selected by the proponent from the outset or carried out in circumstances, where a DA has failed a Level 2 assessment.

4.3. Putting regulation and guidance into practice

It would seem likely, with respect to the information provided in the documents listed above, that for the proposed site to receive approval for a Development Application, it will need to be shown to planners, through a Level 2 Dispersion Modelling Exercise, that nearby sensitive receptors including residential dwellings are not likely to experience odour above the 2 OU odour threshold for 99% of the time, from the West Camden WRP. The modelling exercise undertaken assumes Sydney Water follow their design criteria and implement good operational and maintenance practice to minimise odour emissions in the surrounding area.





5. Background Air Quality

5.1. The NSW EPA Air Quality Monitoring Network

The New South Wales Environment Protection Authority (NSW EPA) operates a number of air quality monitoring stations around the greater metropolitan Sydney area. There is no monitoring station in Grasmere itself. The nearest monitoring station is located in Camden, approximately 2.7 km north-east from the site. The location of Camden monitoring station is shown in the map below (see Figure 6).



Figure 6 – Air quality monitoring station network [Office of Heritage and Environment website, 2015a]

The following pollutants are measured at Camden monitoring station:

- Ozone (O₃) hourly and rolling 4 hour
- Nitrogen dioxides (NO₂)
- Carbon monoxide (CO) rolling 8 hour
- Particulate matter 10 microns and under (PM₁₀)
- Particulate matter 2.5 microns and under (PM_{2.5})
- Visibility of fine particulate matter, size fraction not defined nepholemeter (NEPH)

Background pollutant data from the local monitoring station at Camden is representative of air pollution at Grasmere. The review indicated that these pollutants are not expected to exceed their relevant air quality guideline criteria in combination of the emissions produced from the operation of West Camden WRP.

The Bureau of Meteorology (BoM) operate a weather monitoring station at Camden Airport AWS (Station No. 68192), which is located approximately 2.7 km north-east of the site (see Figure 7). The average climate and rainfall statistics since 1943 are presented in Table 3. No information was available on evaporation.



Table 3 – Camden Annual Mean for Climate Data (OEH 2015b)

011 . 5 .	Rainfall	Tempera	ature (°C)	Wind (km/h)		
Climate Data	(mm)	Minimum Maxir		9am conditions	3pm conditions	
Mean	764.3	10.2	23.7	7.0	15.9	



Figure 7 - Camden Airport Weather Station AWS Relative to the Site [Source: Google Earth, March 2015]

5.2. Local Sources of Emissions and Pollutants

The EPA POEO Public Register includes West Camden Sewage Treatment System (WRP) on Lot 1 DP 703240 (including the Sewage Treatment Plant at the corner of Sheathers and Ferguson Lanes) listed in the Grasmere area. There is no additional potential point source emission capable of slightly raising odour GLC around the Grasmere area. Table 4 summarises the only site in the Grasmere area.

Table 4 – NSW EPA POEO Public Register (NSW EPA website last visited 23/03/2015)

No.	POEO License Number	Status	Issued Date	Name	Location	Distanc e from Site	Activity Description
1	1675	Issued	25-May-00	Sydney Water Corporation	CORNER OF SHEATHERS AND FERGUSON LANES, GRASMERE, NSW 2570	300m	Sewage treatment processing by small plants >5,000- 10,000ML discharge



6. Modelling Parameters

6.1. Modelling Parameters

For this assessment, dispersion modelling was conducted using Ausplume v6.0 to determine the ground level concentration (GLC) of odour from the new West Camden WRP digester and gas burner stack.

The stack discharge includes process gases from the new digester burner. It was assumed that the equipment is maintained in a proper and efficient condition according to Australian Standards and government regulations. The significant modelling input parameters are summarised in Table 5.

Table 5 - Modelling parameters

Parameter	Configuration / Assigned Value
Terrain effects	Horizontal Plumes
Terrain file	Grasmere – based on 90m resolution gap filled SRTM data (100 m resolution covers 4 km by 4 km)
Meteorological data	Camden Airport Data - MET file
Background concentration	Ignored
Source Type	Stack Source (See Table 6 for parameters)
Possible hours of emission	24
Averaging Time	1 hour
Land use	Rolling rural / residential (surface roughness 0.4 m)
Percentile Rank	100 th percentile

6.2. Meteorological Data

Camden Airport AWS metfile data was used in the dispersion model exercise. This meteorological data is designed to return results expected at Grasmere in accordance with Level 2 assessment requirements.

6.3. Background Data

For the purposes of dispersion modelling it has been assumed that the background concentration of modelled parameters is negligible as outlined in Section 5.

6.4. Emission Sources and Rates

Operation of the West Camden WRP has the potential to impact upon air quality in the surrounding area. Unstable digester operation will cause potential foaming and odour problems. Potential odours emitted by the treatment plant digesters and discharged via a duty standby gas burner stack are typically composed of methane (CH4) and carbon dioxide (CO2) with traces of sulphur (S) based gases such as hydrogen sulphide (H2S) and methyl mercaptan (CH3SH) (Sydney Water, 2011a, p.53).

Project No.3014.216 - Air Quality Assessment – 10 Crase Place, Grasmere Rev 2



Sydney Water (2011a, p.80 and 20011b, p.14 & p.35) has committed to implement the following extra odour mitigation measures:

- Ensure biosolids products continues to meet the Grade 'B' or better stabilisation requirements described in the OEH guidelines for the use and disposal of biosolids products (NSW EPA, 1997);
- Maintain ability to re-use all biosolids;
- Odour monitoring post commissioning phase to include specific digester odour monitoring;
- Odour modelling and reporting of the West Camden site to be undertaken incorporating this new odour monitoring data; and
- Odour monitoring will be undertaken on the WRP sludge system post commissioning to provide a total image of the impact of the process change.

An odour concentration of 1.12 OUV/s has been used for modelling purposes based on information recorded by Sydney Water in the *Odour Control Unit: Standard Specification* (January 2011c) and *Review of Environmental Factors: West Camden WRP – Biosolids Treatment Upgrade and Amplification* (Sydney Water 2011a) to characterise odour strength. There is no specific data available on odour emission rates from West Camden WRP. For the purpose of this Odour Assessment of emissions at the boundary, the odour emission rate of 500 OU at the stack for West Camden WRP is used as the odour concentration for WRP along with the parameters listed in Table 6.

Table 6 - Stack source modelling values

Stack Source	Easting Coordinate (m)	Northing Coordinate (m)	Exit Diameter (m)	Exit Height (m)	Discharge Ventilation (m/s)	Discharge Ventilation (m³/s)	Odour Emission Rate (OUV/s)
OCU Exhaust Vent	285905	6228922	0.014	4	15	0.0022	1.12





7. Modelling Assessment Findings

The potential offsite odour effects from the operations of the West Camden WRP digesters are predicted to be below the air quality guideline criteria. This is due to a number of factors:

- Implementation of Sydney Water's OCUs in accordance with Sydney Water's standard specifications;
- Sydney Water management of operation and maintenance of site equipment in a proper and efficient condition; and
- Configuration of emission points in a location conducive to dispersion (away from residents and the site).

The highest odour emission level from the new digesters, modelled under the site meteorological scenario, at the maximum output design criteria from the stack is 4×10^{-5} OU (odour unit) approximately 900m from the site. The results of the Level 2 dispersion modelling exercise are shown in Appendix A.

The Ausplume modelling reported in 2011 for the REF did not include this odour impact from the new digester. The odour contribution from the new digester combined with the Ausplume modelling impact reported in the REF is unlikely to result in ground level concentrations that would exceed the minimum DEC (2005) impact assessment criteria level of 2 OU for urban development at the site.

The reproduced 2OU contour line (offensive odour line) from Sydney Water is shown below in Figure 8 as the red polyline. This includes the minor impact from the new digester. The addition of the new digester is unlikely to change the 2OU contour line. There is not likely to be any major impact from new digester as they will be a minor contribution to the odour impact from West Camden WRP.


Figure 8 shows the West Camden WRP 2OU contour line from the Ausplume modelling reported in 2011 for the REF that represents the inclusion of the new digester. The dispersion modelling results indicate that the site is not likely to experience odour issues from the West Camden WRP (see Figure 9).

The majority of the wind on site is observed to be from the south and south-west. To consider the impact on the surrounding residential properties, wind rose data from the Bureau of Meteorology site at Camden Airport AWS (BoM, 2014) Air Monitoring Station were considered (located approximately 2.7 km north-east of the site). This is shown in Figure 10. Annual average wind rose plots from 9am winds indicate that the prevailing wind directions are predominantly from the south-western quadrants and to a lesser extent all other directions.





West Camden WRP



Easting (metres)

Figure 8 – Sydney Water's West Camden WRP 2 odour unit contour line modelled using Ausplume 6.0 - including contribution by the new digester






Figure 9 – Sydney Water's West Camden WRP odour impact on the site as modelled using Ausplume 6.0 – in relation to the proposed development site







9 am 12727 Total Observations

Calm 45%




Figure 10 – Rose of Wind direction versus Wind speed in km/h at 9 am (01 Jan 1943 to 30 Sep 2010)

Camden Airport AWS [source: Bureau of Meteorology, 2014]




8. Conclusions

The dispersion modelling results related to the Sydney Water West Camden WRP show the maximum air quality impact is significantly less than 2 odour units (OU) outside the 300 separation boundary. This is well below the 2 OU ground level concentrations (GLC) criterion at the proposed residential lots at 10 Crase Place, Grasmere.

Further consideration of the seasonal wind roses, identify the majority of wind will be from the south-west and towards the north-east that may disperse any odour away from the site and proposed residential properties.

The dispersion modelling concentration results for odour lead to the conclusion that operations of the new digester and associated equipment at the West Camden WRP should not present air quality issues including odour nuisance for nearby residents at 10 Crase Place, Grasmere.

In conclusion, an acceptable odour impact beyond 300 m from the West Camden WRP site boundary is likely at the proposed residential development on Crase Place with implementation of Sydney Water's OCUs and management strategies to limit odour discharge to 500 OU.





References

Camden Council (2014) *Draft Planning Proposal Amendment No. 32 Crase Place, Grasmere May 2014*, June 2014 (Version 2).

Camden Local Environmental Plan (LEP) 2015, *Land Zoning Map Sheet LZN_004*. Map Identification Number: 1450_COM_LZN_004_010_20120202.

Bureau of Meteorology (BoM) (2014) Meteorological observations as measured at Automatic Weather Stations (AWS) – Camden Airport.

Department of Environment and Conservation (DEC), August 2005, Approved Methods for the Modelling and Assessment of Air Pollutants in New South Wales.

Department of Environment and Conservation (DEC), November 2006a, Technical Framework - Assessment and Management of Odour from Stationary Sources in New South Wales.

Department of Environment and Conservation (DEC), November 2006b, Technical Notes - Assessment and Management of Odour from Stationary Sources in New South Wales.

Environment Agency (2011) Additional guidance for: H4 Odour Management: How to comply with your environmental permit.

GHD (2013), West Camden Biosolids Treatment Upgrade and Amplification – AWA Seminar 14 August 2013, Presentation.

NEPC (National Environment Protection Council, Canberra (1998) *Ambient Air – National Environment Protection Measure for Ambient Air Quality.*

NSW, Protection of the Environment Operations Act 1997 (POEO Act).

Office of Environment and Heritage (OEH) (2015a). Map of monitoring stations http://www.environment.nsw.gov.au/AQMS/aqi.htm

Office of Environment and Heritage (OEH) (2015b). Annual Average Pollutant Data Search of Air Quality Data. Product IDCJCM0028 Prepared at Thu 19 Mar 2015 01:48:42 AM EST http://www.environment.nsw.gov.au/AQMS/search.htm

Sydney Water (July 2011a), *REF West Camden Water Recycling Plant, Review of Environmental Factors: West Camden Water Recycling Plant: Biosolids Treatment Upgrade and Amplification Project.* Publication number SW336 7/11.

Sydney Water (September 2011b), REF West Camden Water Recycling Plant, Decision Report: West Camden Water Recycling Plant: Biosolids Treatment Upgrade and Amplification Project. Publication number SW 639/11.

Sydney Water (January 2011c), Odour Control Unit – Standard Specification. BMIS Doc Number ACP0004 (Sydney Water, 2011).



Appendix A

AUSPLUME OUTPUT



10 Crase Place Grasmere NSW

Concentration or deposition	Concentration
Emission rate units	OUV/second
Concentration units	Odour_Units
Units conversion factor	1.00E+00
Constant background concentration	0.00E+00
Terrain effects	Horizontal plumes
Smooth stability class changes?	No .
Other stability class adjustments ("urban modes")	None
Ignore building wake effects?	No
Decay coefficient (unless overridden by met. file)	0.000
Anemometer height	10 m
Roughness height at the wind vane site	0.300 m
Averaging time for sigma-theta values	60 min.

DISPERSION CURVES

Horizontal dispersion curves for sources <100m high	Sigma-theta
Vertical dispersion curves for sources <100m high	Pasquill-Gifford
Horizontal dispersion curves for sources >100m high	Briggs Rural
Vertical dispersion curves for sources >100m high	Briggs Rural
Enhance horizontal plume spreads for buoyancy?	Yes
Enhance vertical plume spreads for buoyancy?	Yes
Adjust horizontal P-G formulae for roughness height?	Yes
Adjust vertical P-G formulae for roughness height?	Yes
Roughness height	0.400m
Adjustment for wind directional shear	None

PLUME RISE OPTIONS

Gradual plume rise?	Yes
Stack-tip downwash included?	Yes
Building downwash algorithm:	PRIME method.
Entrainment coeff. for neutral & stable lapse rates	0.60,0.60
Partial penetration of elevated inversions?	No
Disregard temp. gradients in the hourly met. file?	No

and in the absence of boundary-layer potential temperature gradients given by the hourly met. file, a value from the following table (in K/m) is used:

Wind Speed									
Category	Α	В	tabilit C	D	E	F			
1	0.000	0.000	0.000	0.000	0.020	0.035			
2	0.000	0.000	0.000	0.000	0.020	0.035			
4	0.000	0.000		0.000	0.020	0.035			
5	0.000	0.000	0.000	0.000	0.020	0.035			
6	0.000	0.000	0.000	0.000	0.020	0.035			
WIND SPEED CATE Boundaries betw		gories	(in m/s) are:	1.54,	3.09,	5.14,	8.23,	10.80
WIND PROFILE EXPONENTS: "Irwin Urban" values (unless overridden by met. file)									
AVERAGING TIMES									

10 Crase Place Grasmere NSW SOURCE CHARACTERISTICS

STACK SOURCE: FINAL

X(m) Y(m) Ground Elev. Stack Height Diameter Temperature Speed 285905 6228922 Om 4m 0.01m 17C 15.0m/s

No building wake effects.

(Constant) emission rate = 1.12E+00 OUV/second
No gravitational settling or scavenging.

1 hour

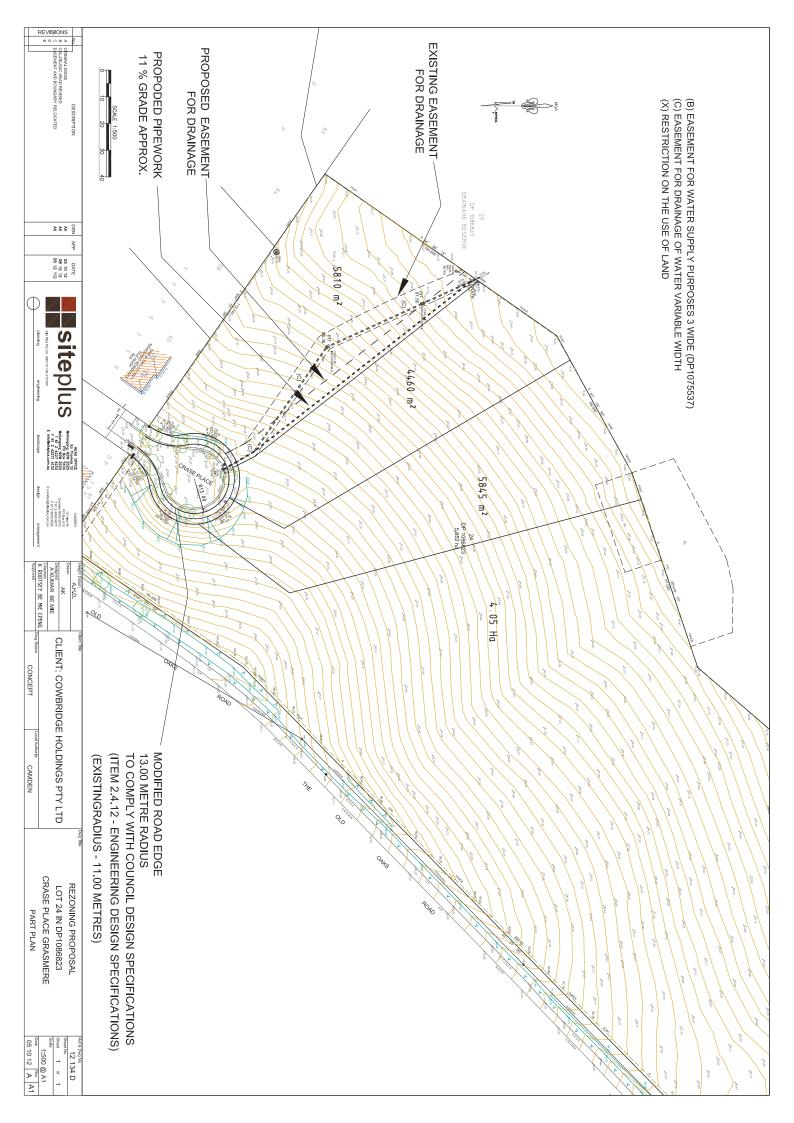
10 Crase Place Grasmere NSW RECEPTOR LOCATIONS

```
The Cartesian receptor grid has the following x-values (or eastings):
           283368.m 283468.m 283568.m
                                          283668.m
 283268.m
                                                     283768.m
           284068.m
                     284168.m
                                284268.m
                                           284368.m
                                                     284468.m
 283968.m
                                                                284568.m
 284668.m
           284768.m
                      284868.m
                                284968.m
                                           285068.m
                                                     285168.m
                                                                285268.m
                      285568.m
                                285668.m
 285368.m
           285468.m
                                           285768.m
                                                     285868.m
                                                                285968.m
                     286268.m
 286068.m
           286168.m
                                286368.m
                                           286468.m
                                                     286568.m
                                                                286668.m
286768.m 286868.m
                               287068.m
                     286968.m
                                          287168.m
                                                     287268.m
and these y-values (or northings):
6226589.m 6226689.m 6226789.m 6226889.m 6226989.m 6227089.m 6227189.m
6227289.m 6227389.m 6227489.m 6227589.m 6227689.m 6227789.m 6227889.m
6227989.m 6228089.m 6228189.m 6228289.m 6228389.m 6228489.m 6228589.m
6228689.m 6228789.m 6228889.m 6228989.m 6229089.m 6229189.m 6229289.m
6229389.m 6229489.m 6229589.m 6229689.m 6229789.m 6229889.m 6229989.m
6230089.m 6230189.m 6230289.m 6230389.m 6230489.m 6230589.m
```

METEOROLOGICAL DATA : BoM Camden AWS Data BoM Camden Clouds SydneyAP Uair

	r can v	Averaging time	= 1 hour	uses (111 00	our_orric
Rank	Value	Time Recorded hour,date	Co (* de	ordinates notes polar)	
1	4.72E-05	14,03/06/12	(286268,	6229189,	0.0)
2	4.71E-05	11,26/07/12	(286168,	6229189,	0.0)
3	4.70E-05	13,03/06/12	(286268,	6229189,	0.0)
4	4.69E-05	10,16/06/12	(286268,	6228989,	0.0)
5	4.69E-05	10,26/07/12	(286268,	6229189,	0.0)
6	4.67E-05	09,22/05/12	(286168,	6228789,	0.0)
7	4.67E-05	09,12/07/12	(286268,	6229189,	0.0)
8	4.67E-05	09,04/02/12	(286268,	6228789,	0.0)
9	4.65E-05	08,04/10/12	(286168,	6228789,	0.0)
10	4.65E-05	08,04/02/12	(286268,	6228789,	0.0)
11	4.63E-05	08,03/03/12	(286268,	6228689,	0.0)
12	4.63E-05	11,10/07/12	(286168,	6228789,	0.0)
13	4.63E-05	08,28/11/12	(286168,	6228889,	0.0)
14	4.63E-05	08,24/09/12	(286168,	6228889,	0.0)
15	4.62E-05	07.14/10/12	(286168,	6228989,	0.0)
16	4.62E-05	07,28/11/12	(286168,	6228889,	0.0)
17	4.62E-05	09,03/08/12	(286168,	6228989,	0.0)
18	4.62E-05	09,05/09/12	(286168,	6228889,	0.0)
19	4.62E-05	09,30/12/12	(286268,	6228689,	
20	4.62E-05	08,14/02/12	(286168,	6228989,	0.0)
21	4.61E-05	12,10/07/12	(286168,	6228789,	0.0)
22	4.61E-05 4.61E-05	09,10/07/12 08,05/09/12	(286168,	6228789,	0.0)
23 24	4.61E-05	11,02/06/12	(286168, (286168,	6228889, 6228889,	0.0)
25	4.61E-05	09,02/06/12	(286168,	6228889,	0.0)
26	4.60E-05	08,04/11/12	(286168,	6228989,	0.0)
27	4.60E-05	09,02/09/12	(286168,	6228989,	0.0)
28	4.60E-05	10,21/04/12	(286168,	6228789,	0.0)
29 30	4.59E-05 4.59E-05	08,05/04/12 08,23/01/12	(286168,	6228889,	0.0)
31	4.59E-05	11,11/07/12	(286168, (286168,	6228989,	0.0)
32	4.59E-05	09,23/06/12	(286168,	6228889,	0.0)
33	4.58E-05	09,30/04/12	(286168,	6228789,	0.0)
34	4.58E-05	10,10/07/12	(286168,	6228789,	0.0)
35	4.58E-05	07,04/11/12	(286168,	6228989,	0.0)
36	4.58E-05	10,04/02/12	(286268,	6228789,	0.0)
37	4.57E-05	09,05/04/12	(286168,	6228889,	
38	4.57E-05	09.11/03/12	(286168,	6228889,	0.0)
39	4.56E-05	08,30/12/12	(286168,	6228789,	0.0)
40	4.55E-05	09,14/03/12	(286168,	6229089,	0.0)
41	4.54E-05	08,26/09/12	(286168,	6228889,	0.0)
42	4.54E-05	08,07/01/12	(286168,	6229089,	0.0)
43	4.54E-05	10,23/06/12	(286168,	6228889,	0.0)
44	4.54E-05	08,20/09/12	(286168,	6229089,	0.0)
45	4.53E-05	07,23/01/12	(286168,	6228789,	0.0)
46	4.53E-05	09,07/04/12	(286168,	6228789,	
47	4.53E-05	10,01/08/12	(286168,	6228789,	0.0)
48	4.53E-05	12,13/07/12	(286168,	6228989,	
49	4.52E-05	09,03/03/12 08,14/03/12	(286268,	6228689,	0.0)
50 51	4.51E-05 4.50E-05	10,02/06/12	(286168, (286268,		0.0)
52	4.50E-05	13,10/05/12	(286168,	6228989,	0.0)
53	4.49E-05	12,15/06/12	(285868,	6228489,	0.0)
54	4.49E-05	09,15/06/12	(285868,	6228489,	0.0)
55	4.49E-05	07,07/01/12	(286168,	6229089,	0.0)
56	4.48E-05	10,30/04/12	(286168,	6228789,	0.0)
57	4.48E-05	09,29/08/12	(286168,	6228989,	
58 59	4.48E-05 4.48E-05	09,04/08/12 09,14/08/12	(286168,	6228989,	0.0)
60	4.47E-05	11,16/06/12	(286168, (286268,	6228889, 6228989,	0.0)
61	4.47E-05	08,11/03/12	(286168,	6228889,	0.0)
62	4.47E-05	13,15/06/12	(285868,	6228489,	0.0)
63	4.46E-05	13,13/07/12	(286168,	6228989,	0.0)
64	4.46E-05	09,11/10/12	(286268,	6228789,	0.0)
65	4.46E-05	07,10/11/12	(286168,	6229089,	0.0)
66	4.46E-05	09,26/07/12	(286168,	6229089,	0.0)
67	4.46E-05	10,23/05/12	(286168,	6229089,	0.0)
68	4.43E-05	08,22/10/12	(286168,	6229089,	
69	4.43E-05	09,23/05/12	(286168,	6229089,	0.0)
70	4.43E-05	14,03/02/12	(285968,	6228489,	0.0)
71	4.43E-05	11,30/06/12	(286168,	6228889,	
72	4.42E-05	07,16/10/12	(286168,	6228989,	0.0)
73	4.40E-05	11,15/06/12	(285868,	6228489,	0.0)
74	4.40E-05	10,15/06/12	(285868,	6228489,	0.0)
75	4.39E-05	10,09/03/12	(286068,	6228789,	0.0)
76	4.36E-05	09,21/03/12	(286168,	6228689,	0.0)
77	4.32E-05	08,13/03/12	(286168,	6229089,	
78	4.31E-05	13,08/05/12	(286068,	6228689,	0.0)
79	4.31E-05	14,10/07/12	(286068,	6228689,	0.0)
80	4.31E-05	17,26/02/12	(286068,	6228689,	
81	4.30E-05	13,10/07/12	(286068,	6228689,	0.0)
82	4.29E-05	11,11/05/12	(286068,	6228689,	0.0)
83	4.28E-05	12,21/06/12	(286168,	6228789,	0.0)
84	4.28E-05	07,02/02/12	(286168,	6229289,	0.0)
85	4.28E-05	11,04/08/12	(286068,	6228689,	0.0)
86	4.28E-05	09,09/05/12	(286068,	6228689,	0.0)
87	4.26E-05	10,04/08/12	(286068,	6228689,	0.0)
88	4.22E-05	13,08/06/12	(286168,	6229089,	
89	4.21E-05	09,20/09/12	(286068,	6228689,	0.0)
90	4.20E-05	07,26/10/12	(286068,	6229189,	0.0)
91	4.19E-05	14,21/06/12	(286068,	6229189,	
92	4.19E-05	13,21/06/12	(286068,	6229189,	0.0)
93	4.18E-05	07,14/12/12	(286068,	6229189,	
94	4.18E-05	11,24/05/12	(286068,	6229189,	0.0)
95	4.17E-05	08,01/01/12	(286068,	6228689,	0.0)
96	4.17E-05	07,01/01/12	(286068,	6228689,	0.0)
97	4.17E-05	12,19/04/12	(286068,	6228589,	0.0)
98	4.16E-05	07,25/01/12	(286168,	6229089,	0.0)
99	4.16E-05	09,13/03/12	(286168,	6229089,	
100	4.15E-05	16,26/02/12	(286168,	6228489,	0.0)

APPENDIX M Drainage Analysis



siteplus

Site Plus Pty Ltd 73 104 315 095

HEAD OFFICE - WOLLONGONG

PO Box 5104 Wollongong NSW 2520 2a Thomas Street Wollongong NSW 2500 T I 61 2 4227 4233 F I 61 2 4227 4133

E I info@siteplus.com.au W I www.siteplus.com.au 12 View Street Camden NSW 2570 T I 61 2 4655 5877 F I 61 2 4655 5024

CAMDEN

Quality Endorsed Company ISO 9001/2000 Lic 0EC22946

E I camden@siteplus.com.au

Our Reference: 14/154 LETT 14/154 ENG

8th December 2014

RE:

REZONING PROPOSAL YEWENS ESTATE LOT 24 IN DP 1086823 CRASE PLACE GRASMERE

This letter is to provide engineering assessment and appraisal for the easement and modification of existing pipework in the easement. The advice is provided to assist in a rezoning proposal which will enable further subdivision of the site to create a total of four lots, three with a a minimum area of 4000m2 and the fourth with a minimum area of 4ha.

The 6m & variable width easement has an awkwardly placed alignment for drainage of stormwater water is to provide stormwater discharge from an existing cul-de-sac (Crase place) to the receiving large drainage reserve and dam. The easement and drainage line is shown in Attached part Plan of the site.

The existing 450mm diameter drainage line is 110 metres approximate with 3-1200x900 pits along the pipeline and a rock lined headwall at the end. Photos of the pits are attached.

To unbend the awkwardly placed alignment for drainage proposal is to extinguish the existing easement and provide new easement in-line with the proposed Boundary line as shown in the attached Plan (Ref 12 134 D).

The proposed straightened pipeline will have maximum of 11.0 percent grade and it is hydraulically possible to achieve acceptable pipe velocity with some additional cost. To carry out this modification works our estimated lump sum cost is between \$35,000.00 to \$50,000.00.

The estimated catchment area into the existing pipework is approximately 1.0 Ha.

The pipeline modification would be subject detailed investigation at DA stage due to other site constraints such as other pipework linking to the existing pipeline.

The existing Cul-de-sac head has radius of 11.0 metre but the Camden Council Engineering Design Specifications require minimum of 13.0 metres- (Item 2.4.12)). Thus may require to modify the head to comply with the Engineering Design Specifications subject to Council comments.

Assuming 500 sqm impervious area per lot, the net increase in stormwater flow from the total site is only 2 to 3 percent (2000 sqm :56,500 sqm total) which is negligible but if required it can be addressed at DA stage.

Ajay Kumar Ajay Kumar BE MIE SITE PLUS PTY LTD







GRATED PIT AT THE END



SEALED PIT 2 OFF



FLOW PATH ALONG



KIP AT THE UPSTREAM



HEAD WALL AT DOWNSTREAM

APPENXIX N

Rural Fire Service Submission Pre Exhibition





The General Manager Camden Council PO Box 183 CAMDEN NSW 2570 Your reference: Our reference: LEP/0021

28 January 2015

ATTENTION: Tanya Uppal

Dear Sir Madam

Planning Instrument for Camden LEP Amendment 32 - Crase Place Grasmere

I refer to your letter dated 17 December 2014 seeking advice for the above Planning instrument in accordance with the Environmental Planning and Assessment Act 1979.

It is noted that the bushfire report has been based on a previous version of the Camden Bushfire Prone Land Map, but has nonetheless considered as a hazard vegetation to the north-west of this site.

Appropriate Asset Protection Zones as recommended in the report will be required to be provided at the time of subdivision.

For any queries regarding this correspondence please contact Peter Eccleston on 1300 NSW RFS.

Your sincerely

Catherine Ryland

Team Leader Development Assessment and Planning

APPENDIX O

Amendment 32 Draft DCP controls as exhibited

Camden DCP 2011 AS EXHIBITED

Part C - Residential Subdivision

C3.2.1 Crase Place, Grasmere

This subsection applies to the land marked in red on Figure C4.1 below:

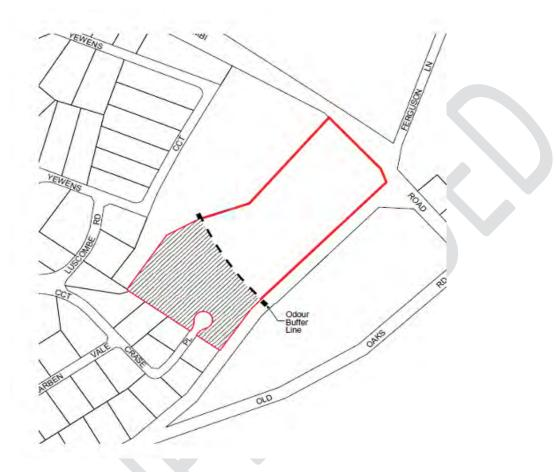


Figure C4.1 - Crase Place, Grasmere

Notes:

- i) A restriction as to user is to be placed on the lot containing the unhatched area as shown on Figure C4.1 to indicate that no dwellings are to be constructed due to odour impact from the West Camden Water Recycling Plant.
- ii) A restriction as to user is to be placed on all lots highlighted in red in Figure C4.1 to indicate that these lots are in close proximity to the West Camden Water Recycling Plant.

Part D – Controls Applying to Specific Land Uses/Activities

D2.3.11 Crase Place, Grasmere

Note: The controls listed below are specific to Crase Place, Grasmere. They must be read in conjunction with the controls in section C3.2.1, D2.1 and D2.2 of this DCP. In the event of any inconsistency, the controls included in this subsection will take precedence.

Objective

 To ensure residential and associated development is designed and located to blend in with the rural residential backdrop, when viewed from the important view corridors including the vehicle entrance to Carrington hospital on the corner of Werombi and Smalls Road.

<u>Controls</u>

- 1) Native screen landscaping, incorporating trees and shrubs, must be planted along development lots to screen development.
- 2) Building materials and colours (of dwellings, outbuildings and hard landscaping) are to be restricted to recessive, mid-dark earth tones to blend in with the rural setting. White, cream, red, terracotta, or contrasting and reflective colours are not acceptable. Uncoloured or light concrete driveways are not acceptable.

APPENDIX P

Pubic Agency Submission



Contact: Janne Grose Phone: 02 8838 7505

14 September 2015

Email: janne.grose@dpi.nsw.gov.au

Our ref: ER23714 / OUT15/25029

File No:

Your Ref: SC1935

The General Manager Camden Council PO Box 183 NORTH CAMDEN NSW 2570

Attention: Tanya Uppal

Dear Ms Uppal

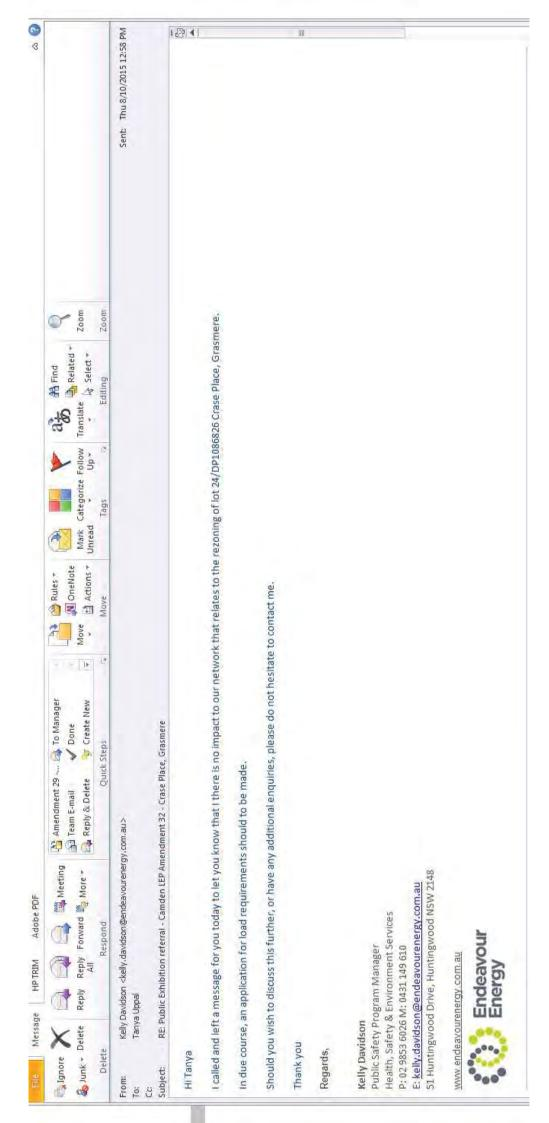
Re: Public exhibition of proposed amendments to Camden LEP 2010 (Amendment 32) and Camden DCP 2011 – Lot 24 DP 1086823 Crase Place, Grasmere

I refer to your letter of 19 August 2015 seeking comments from the DPI Water on the above planning proposal. The DPI Water appreciates the opportunity to review the planning proposal and provides comments in Attachment A.

Yours sincerely

Mitchell Isaacs


Manager Strategic Stakeholder Liaison





10 September 2015

Attention: Tanya Uppal - Strategic Planner
The General Manager
Camden Council
PO Box 183
Camden NSW 2570



RE: Public exhibition of proposed amendments to Camden LEP 2010 (amendment 32) and Camden DCP 2011 – Lot 24 DP1083823, Crase Place, Grasmere

Dear Ms Uppal,

Thank you for your letter notifying Sydney Water of the Planning Proposal for Lot 24 DP 1086823, Crase Place, Grasmere. We have reviewed the proposal and provide the following comments for your consideration.

Sydney Water has adopted a position that we may support development outside of the actual odour impact area, known as the 2OU contour boundary zone. The development site is within 400 metres of the West Camden WRP, however the planned residential dwellings are outside of the 2OU contour boundary zone.

Sydney Water is satisfied with the plans put forward by the proponent in this planning proposal. These dwellings should be built no closer than 300 metres from the WRP. While the proposed development is outside of the 2OU zone, there may be instances of detection of odour emissions at the site, due to the proximity of the plant.

In regard to servicing, the proposed development can be serviced by the existing 300mm water main and 150mm wastewater main in Crase Place.

Sydney Water E-Planning

Sydney Water has an email address for planning authorities to submit statutory or strategic planning documents for review. This email address is urbangrowth@sydneywater.com.au

Further advice and requirements for this proposal are at attachment 1 (overleaf). If you require any further information, please contact Beau Reid of Urban Growth Strategy on 02 8846 4357 or e-mail beau, reid@sydneywater.com.au.

Yours sincerely,

Greg Joblin

A/Manager, Growth Strategy



Attachment 1

Sydney Water Servicing

A Section 73 Compliance Certificate under the Sydney Water Act 1994 must be obtained from Sydney Water.

Make an early application for the certificate, as there may be water and wastewater pipes to be built that can take some time. This can also impact on other services and buildings, driveways or landscape designs.

Applications must be made through an authorised Water Servicing Coordinator. For help either visit www.sydneywater.com.au > Plumbing, building and developing > Developing > Land development or telephone 13 20 92.

Building Plan Approval

You must have your building plans stamped and approved before any construction is commenced. Approval is needed because construction/building works may affect Sydney Water's assets (e.g. Water, sewer and stormwater mains).

For further assistance please telephone 13 20 92 or refer to the Building over or next to assets page on the Sydney Water website (see Plumbing, building and developing then Building over or next to assets).





The General Manager Camden Council PO Box 183 CAMDEN NSW 2570

Your reference: SC1935 Our reference: LEP/0021

15 September 2015

Attention: Tanya Uppal

Dear Sir/Madam,

Public Exhibition of Proposed Amendments to Camden LEP 2010 (Amendment 32) and Camden DCP 2011 - Lot 24 DP 1086823 Crase Place, GRASMERE

Reference is made to Council's correspondence dated 19 August 2015 seeking comments in relation to the above planning proposal which seeks to rezone the above land to allow for a four lot torrens title subdivision.

The New South Wales Rural Fire Service (NSW RFS) has reviewed the proposal and raises no objections subject to a requirement that the future subdivision of the land complies with Planning for Bush Fire Protection 2006. This includes, but is not limited to:

- Provision of Asset Protection Zones (APZs) within the proposed lots in accordance with Table A2.4; D
- Access to be provided in accordance with the design specifications set out in section 4.1.3; and, Yell
- A Services to be provided in accordance with section 4.1.3.

It should also be noted that the proposed zoning of R5 permits a number of development types (i.e. bed and breakfast accommodation, home-based child care and community facilities) that are classified as special fire protection purpose (SFPP) developments. SFPP developments require the issue of a Bush Fire Safety Authority under section 100B of the Rural Fires Act 1997. Council should be advised that the assessment of SFPP developments differs to residential developments and require greater separation distances between development and unmanaged vegetation as identified in Table A2.6 of Planning for Bush Fire Protection 2006. As such, some of the proposed lots may not be suitable for SFPP developments depending on the proposed location of any future structures.

If you have any queries regarding this advice please contact Aaron Howard, Development Assessment and Planning Officer, on 1300 NSW RFS.

Yours sincerely,

Nika Fomin

Manager, Customer Service Centre East

Postal address

NSW Rural Fire Service Records Management Locked Bag 17 GRANVILLE NSW 2141 Street address

NSW Rural Fire Service Glendenning Customer Service Centre 42 Lamb Street **GLENDENNING NSW 2761**

T 1300 NSW RFS F (02) 8741 5433 E csc@rfs.nsw.gov.au www.rfs.nsw.gov.au

ATTACHMENT A

Public exhibition of proposed amendments to Camden LEP 2010 (Amendment 32) and Camden DCP 2011 – Lot 24 DP1086823 Crase Place Grasmere

The Department of Primary Industries, Water (DPI Water) has reviewed the planning proposal and provides the following comments:

Riparian Corridor

The Site Locality Plan in Appendix H of the Planning Proposal shows a second order watercourse is located on land adjacent to the subject site. The creek is located within a drainage reserve (Section 2.1, Planning Proposal). It is noted Camden DCP 2011 (Part B, B1.7) includes riparian corridor controls and that streams in the Camden LGA are mapped on a Stream Classification Map. The planning proposal does not include details on the stream category that has been applied to this watercourse. It is unclear where the top of the bank is located and if any part of the riparian corridor is located on the site.

If part of the riparian corridor is located on the site, it is recommended the draft DCP controls in Appendix N of the Planning Proposal are amended to include reference to Part B of the Camden DCP (General Land use Controls) and the controls in B1.7. Any rehabilitation of the riparian corridor should be undertaken as part of the proposed subdivision in accordance with the *Guidelines for Controlled Activities on Waterfront Land* (Department of Primary Industries, 2012).

Groundwater

Appendix D of the Planning Proposal notes the groundwater may be encountered at depths between 3-5 m but in the lower regions groundwater could be less than 1m from the ground surface (section 3.4, page 5) and the site is located within an area of moderate salinity. Appendix D also notes that inappropriate development practices could mobilise potentially saline groundwater to the surface (see Section 7.2, page 15). It is noted Camden DCP 2011 (Part B, B1.3) includes salinity management controls. It is recommended the draft DCP controls in Appendix N are amended to include reference to Part B of the Camden DCP (General Land use Controls) and the controls in B1.3. It is recommended Control (1) in B1.3 which currently indicates "groundwater recharge is to be minimised".

It is also suggested the following control is included:

 excavation beneath the established groundwater table should not be permitted without a hydrological assessment.

> End Attachment A 14/9/2015

APPENDIX Q

Amendment 32 revised draft DCP

Camden DCP 2011 controls

Part C - Residential Subdivision

C3.2.1 Crase Place, Grasmere

This subsection applies to the land marked in red on Figure C4.1 below:



Figure C4.1 - Crase Place, Grasmere

Notes:

- i) A restriction as to user is to be placed on the lot containing the unhatched area as shown on Figure C4.1 to indicate that no dwellings are to be constructed due to odour impact from the West Camden Water Recycling Plant.
- ii) A restriction as to user is to be placed on all lots highlighted in red in Figure C4.1 to indicate that these lots are in close proximity to the West Camden Water Recycling Plant.

Part D – Controls Applying to Specific Land Uses/Activities

D2.3.11 Crase Place, Grasmere

Note: The controls listed below are specific to Crase Place, Grasmere. They must be read in conjunction with the controls in section C3.2.1, D2.1 and D2.2 of this DCP. In the event of any inconsistency, the controls included in this subsection will take precedence.

Objective

- To ensure residential and associated development is designed and located to blend in with the rural residential backdrop, when viewed from the important view corridors including the vehicle entrance to Carrington hospital on the corner of Werombi and Smalls Road.
- 2) Maintain consistency with existing adjoining development.

Controls

- 1) Native screen landscaping, incorporating trees and shrubs, must be planted along the area marked red in Figure D46A to screen development.
- 2) Building materials and colours (of dwellings, outbuildings and hard landscaping) are to be restricted to recessive, mid-dark earth tones to blend in with the rural setting. White, cream, red, terracotta, or contrasting and reflective colours are not acceptable. Uncoloured or light concrete driveways are not acceptable.
- 3) All structures shall have a front boundary setback of 12m



Figure D46A- Crase Place, Grasmere

APPENDIX R

Landform Cross-Section

Landform cross-section - Crase Place cul-de-sac extending to the east, (Source: Nearmaps, 2015).



Minimum elevation: 93.5m Maximum elevation: 96.8m



APPENDIX S

Landform Cross Section

Landform cross-section - east to west of subject site (Source: Nearmaps, 2015).



Minimum elevation: 82.5m



Maximum elevation: 101m