

### Camden Council Attachments

Ordinary Council Meeting
9 September 2014


Camden Civic Centre
Oxley Street
Camden



### **ORDINARY COUNCIL**

### ATTACHMENTS - ORDINARY COUNCIL

ORD03 Councillor Representatives On Committees 2014/2015			
	Attachment 1:	Councillor Representatives on Committees4	
ORD04	Use Of Land As Road, Leppingt	A Market Garden And Associated Site Works, 13 Hulls on	
	Attachment 1:	Revised Plan DA 638 20139	
ORD06	R2 Low Density	esal - Amendment No. 35. Rezoning Land From Zone Residential Zone To R3 Medium Density Residential Road, Currans Hill	
	Attachment 1:	Attachment 1 Planning Proposal - 359 Narellan Road	
ORD08	Annual Financi	al Statements - Year Ending 30 June 2014	
	Attachment 1:	Councillors Statement - General Purpose Financial Reports	
	Attachment 2.		
	Attachment 2:	Councillors Statement - Special Purpose Financial Reports	
ORD09		•	
ORD09	2013/14 Budget	Reports26	
ORD09 ORD11	2013/14 Budget Attachment 1:	Reports	



## Attachment 1

Councillor Representatives on Committees 2013/2014	Purpose of Committee Meeting Commitments 2013/2014 Representatives	INTERNAL COMMITTEES	Provide advice, support and direction in regard to disability access issues within local community  Meets monthly. Evening meetings.  Cr Dewbery (Primary)	Provides independent oversight and monitoring of At least four times per year.  Council's internal control activities.	Actively involved in increasing community involvement in tree planting and landscaping projects to increase biodiversity, sustain native vegetation and protect and improve the natural landscape across the Camden Local Government Area.	NT Representatives of all emergency organisations meetings.  Primary Chairperson)  Manager Infrastructure (Primary Chairperson)  Manager Infrastructure Services (Deputy Chair/Local Emergency Management Officer)  or nominee (Alternate Local Emergency Management Officer).	COMPANY BOARDS	POOL Act on the Board of Management for Westpool and Six meetings per year General Manager (or nominee) and the General Manager (or nominee)	
Cou	Committee Name		ACCESS ADVISORY GROUP disab	BUSINESS ASSURANCE AND RISK COMMITTEE	Act involved CAMDEN LOCAL GOVERNMENT AREA TREE project veget veget landscallandscallandscallandscallandscallandscallandscallandscallandscallandscallandscallandscallandscallandscallandscallandscallandscallandscallandscallandscallandscallandscallandscallandscallandscallandscallandscallandscallandscallandscallandscallandscallandscallandscallandscallandscallandscallandscallandscallandscallandscallandscallandscallandscallandscallandscallandscallandscallandscallandscallandscallandscallandscallandscallandscallandscallandscallandscallandscallandscallandscallandscallandscallandscallandscallandscallandscallandscallandscallandscallandscallandscallandscallandscallandscallandscallandscallandscallandscallandscallandscallandscallandscallandscallandscallandscallandscallandscallandscallandscallandscallandscallandscallandscallandscallandscallandscallandscallandscallandscallandscallandscallandscallandscallandscallandscallandscallandscallandscallandscallandscallandscallandscallandscallandscallandscallandscallandscallandscallandscallandscallandscallandscallandscallandscallandscallandscallandscallandscallandscallandscallandscallandscallandscallandscallandscallandscallandscallandscallandscallandscallandscallandscallandscallandscallandscallandscallandscallandscallandscallandscallandscallandscallandscallandscallandscallandscallandscallandscallandscallandscallandscallandscallandscallandscallandscallandscallandscallandscallandscallandscallandscallandscallandscallandscallandscallandscallandscallandscallandscallandscallandscallandscallandscallandscallandscallandscallandscallandscallandscallandscallandscallandscallandscallandscallandscallandscallandscallandscallandscallandscallandscallandscallandscallandscallandscallandscallandscallandscallandscallandscallandscallandscallandscallandscallandscallandscallandscallandscallandscallandscallandscallandscallandscallandscallandscallandscallandscallandscallandscallandscallandscallandscallandscallandscallandscallandscallandscallandscallandscallandscallandscallandscallandscallandscallandscallandscallan	LOCAL EMERGENCY MANAGEMENT Repre COMMITTEE prepar		BOARD OF MANAGEMENT FOR WESTPOOL Act on t	_

_
<u>+</u>
$\subseteq$
Φ
E
=
ਹ
ă
ï
+

AUSTRALIA DAY COMMITTEE	The Committee functions as an advisory committee and works to organise a program for Australia Day including a Thanksgiving Service run by the Evangelical Sisters of Mary, Civic Awards, Citizenship Ceremony, entertainment and stalls organised by Camden Council with assistance from Camden Lions Club and the Australia Day Parade organised by Macarthur Lions Club.	The committee meets once a month in October, November, December and January commencing at 5.00pm at Narellan Administration Building.	Cr Fedeli
CAMDEN AIRPORT COMMUNITY CONSULTATIVE GROUP	Enables stakeholders to be consulted and involved in issues relating to the development and operation of Camden Airport.	Meets quarterly. Daytime meetings	Councillor Symkowiak (Primary) Team Leader Land Use & Planning (Primary)
CAMDEN AND NARELLAN CHAMBERS OF COMMERCE	As a member of the Narellan and Camden Chambers of Commerce, Council is entitled to participate in voting at Chamber meetings.	Camden Chamber of Commerce - first Wednesday of every month. Narellan Chamber of Commernce - second Wednesday of every month.	Mayor of the day or their delegate
CAMDEN COUNCIL FLOOD RISK MANAGEMENT COMMITTEE	The committee's role is to guide council in the development and implementation of detailed floodplain risk management plans to produce flood risk management outcomes.	The Committee generally meets quarterly for each catchment (Nepean, Narellan and South Creek) areas, hence there may be up to 12 meetings per year during normal business hours.	Cr Symkowiak (Primary)
CAMDEN CYCLING ADVISORY GROUP	Helps provide direction and support to Council and other agencies in regard to cycling facilities and issues and encourages a greater commitment within the community to the use of sustainable forms of transport. Terms of reference are still to be established.	Group meets quarterly on first Thursday of each month (first Thursday in February, May, August and November).	Cr Fedeli (Primary) Cr Campbell (Primary)
CAMDEN FESTIVAL COMMITTEE	The Committee functions as an advisory committee and works together to provide a two week festival for the community.	Meets once a month in April, May, June and July and then every two weeks from August in the lead up to the start of the festival in September. Meetings start at 5.00pm at the Narellan Administration Building	Cr Warren

## Attachment 1

CAMDEN LOCAL TRAFFIC COMMITTEE	A technical committee meeting with RMS, Police, State Member Representative and other invited guests to consider traffic issues on local road system with the view of maintaining road safety, improve traffic flow and reduce accidents.	Meets monthly. Daytime meetings.	Cr Sidgreaves (Primary) Cr Fischer (Alternate) Cr Fedeli (Alternate)
CAMPBELLTOWN ARTS CENTRE SUB	Assists Campbelltown Arts Centre facilitate cultural programming across Macarthur Region.	Meets three times a year at 6pm Campbelltown Arts Centre	Mayor the day (Primary)
COHESIVE COMMUNITIES ADVISORY GROUP	Develop and comment on strategies, plans and help drive projects regarding issues of community cohesiveness aimed at increasing the social capital of the Camden LGA.	Meets only as required. Evening meetings.	Cr Bligh (Primary) Cr Copeland (Primary)
COMMUNITY SAFETY COMMITTEE	Police Committee to address issues of concern within the community.	Meets bi-monthly. Evening meetings.	Cr Dewbery (Primary) Cr Warren (Alternate)
COMPANION ANIMAL ADVISORY COMMITTEE	To consider matters related to companion animal management, along with the organising events such as Paws in the Park.	Meets at least quarterly.	Cr Dewbery (Primary) Cr Fischer (Primary)
FLOOD MITIGATION AUTHORITY OF NSW	Local Representative appointed to consider Flood Mitigation issues throughout NSW.	Meets quarterly. Daytime meetings in Sydney.	Manager - Recreation and Sustainability Cr Campbell (Primary)
G.R.O.W. COMMITTEE	Allocates State Government funding for community projects.	Meets as required, dependent on projects	Cr Sidgreaves (Primary) Mayor of the Day (Alternate)
HAWKESBURY-NEPEAN LOCAL GOVERNMENT ADVISORY GROUP (SUPERCEDED BY GREATER SYDNEY LOCAL LAND SERVICES LOCAL GOVERNMENT ADVISORY GROUP)	Advisory capacity to implement the Statement of Intent guiding local government in natural resource management within the Hawkesbury Nepean catchment & to determine priority projects.	Daytime meetings.	Cr Campbell (Primary) Manager - Recreation and Sustainability (Alternate)
JOINT REGIONAL PLANNING PANEL FOR SOUTH WEST (JRPP)	To determine development proposals of regional significance.	Meets as required, daytime meetings, and on occasion outside the LGA.	Cr Sidgreaves (Primary) Cr Symkowiak (Primary) Cr Fischer (Alternate) Cr Fedeli (Alternate) Appointed until September 2016.

+	,
2	
9	)
5	
5	5
_	Q
ŧ	
	r

MACARTHUR AREA HEALTH SERVICE PLANNING AND DEVELOPMENT COMMITTEE	Oversees the implementation of the Macarthur Area Health Strategy.	Meets as required.	Cr Fischer (Primary) Cr Fedeli (Alternate) Cr Campbell (Alternate)
MACARTHUR BUSH FIRE MANAGEMENT COMMITTEE	Coordinate Bush Fire Management in Macarthur area.	Meets Quarterly at Bush Fire headquarters, Minto. Dates to be advised. Daytime meetings.	Cr Copeland (Primary)
MACARTHUR LIVERPOOL REGIONAL ADVISORY COMMITTEE	Identify multicultural issues of local concern – government & community reps.	Meets quarterly 6pm at Liverpool, Campbelltown and Camden Councils	Team Leader Community Planning and Development appointed for a period of two years concluding 30 September 2014.
MACARTHUR REGIONAL ORGANISATION OF COUNCILS (MACROC)	Regional Organisation of Councils made up of Camden, Campbelltown and Wolfondilly Councils.	Meets Bi-Monthly. Evening meetings.	Cr Sidgreaves (Primary) Cr Fischer (Primary) Cr Copeland (Primary) Cr Symkowiak (Primary) Cr Dewbery (Alternate) Appointed until September 2016.
METROPOLITIAN PUBLIC LIBRARIES ASSOCIATION NSW (MPLA)	Represent interest of Local Government Libraries in Sydney region to all levels of Government	Daytime meetings.	Cr Campbell (Primary) Manager - Library (Primary)
RURAL FIRE SERVICE MACARTHUR ZONE LIAISON COMMITTEE	Monitor SLA, review budgets and quarterly financial reports.	Meets quarterly. Evening meetings	Cr Sidgreaves (Primary)
SOUTH WEST SYDNEY ACADEMY OF SPORT	NSW Department of Sport and Recreation Advisory Board.	Daytime meetings.	Cr Copeland (Primary) Recreation Planner
SYDNEY GAS COMMUNITY CONSULTATIVE COMMITTEE	Community link to operations of Sydney Gas as required by production lease.	Meets quarterly at Wollondilly and Campbelltown Councils. Daytime meetings.	Cr Symkowiak (Primary)
SYDNEY WATER CORPORATE CUSTOMER COUNCIL	Sydney Water consults regularly with customer Councils. Member of Corporate Customer Council.	Meets in Sydney Head Office 6 times per year 9.00am-1.00pm	No representative elected
	STATUTORY COMMITTEES	S	
BELGENNY FARM TRUST	Representatives on board of management.	Daytime meetings.	Cr Fedeli (Primary)
	COMMUNITY MANAGEMENT COMMITTEES	MITTEES	3—
BICENTENNIAL EQUESTRIAN PARK COMMUNITY MANAGEMENT COMMITTEE	Representatives on board of management.	Second Wednesday of the month. Evening meetings.	Cr Symkowiak (Primary) Cr Dewbery (Primary) Cr Campbell (Alternate)

## Attachment 1

	2046	Shote and another Cliffers beating comes sold M	
Cr Fischer (Primary)	Evening meetings.	Representatives on board of management.	CAMDEN TOWN FARM COMMUNITY MANAGEMENT COMMITTEE
Cr Dewbery (Primary)	Daytime meetings.	To address social and community issues.	CAMDEN SENIOR CITIZENS COMMUNITY MANAGEMENT COMMITTEE
Cr Warren (Primary)	Evening meetings.	Representatives on board of management.	CAMDEN INTERNATIONAL FRIENDSHIP ASSOCIATION COMMUNITY MANAGEMENT COMMITTEE



blebsled phbloboueuf



### **CAMDEN COUNCIL**

### PLANNING PROPOSAL

Amendment to Camden LEP 2010 in relation to No 359 Lot 1 in DP 1019708 Narellan Road, Currans Hill

May 2014

Page 1

Planning Proposal for amendment to Camden LEP 2010 in relation	to 350 valvillar Road, Chrans vill	1		
water of colonial and				
Introduction			2	
Part 1 - Objectives or Intended Outcomes			3	
Part 2 - Explanation of Provisions			4	
Part 3 – Justification			5	
Part 4 – Community Consultation			14	

May 2014

Planning Proposal for amendment to Camden LEP 2010 in relation to 319 Marellan Road, Carring H.

### Introduction

This planning proposal refers to the land identified as No 359 Lot 1 in DP 1019708 Narellan Road, Currans Hill (refer to **Figure 1**). The subject site has a frontage to Narellan Road. The subject site is irregular in shape with a total area of 26576m<sup>2</sup>. The subject site is generally level and contains 23 dwellings approved for a seniors housing development used (Stage 1). Stage 2, which has not commenced, was approved for a further 43 dwellings. However, Council approved this stage for 54 dwellings vide Consent to Development Application 742/2011 on 21 February 2013, making a total of 77 dwellings.



Figure 1 - Location Map

The Site adjoins a number of residential properties in Currans Hill, including the high school that shares the access road from Narellan Road at the traffic control light intersection.

May 2014 Page 2

Planning Proposal for amendment to Camden LEP 2010 in relation to 359 Na ellan Road, Currens Hill

The zoning of the Site under the Camder Local Environmental Plan 2010 (LEP 2010) is R2 – Low Density Residentia

The purpose of this planning proposal is to allow the Site to permit medium density development (multi-unit housing). The above approved development has been designed to comply with Council's Development Control Plan 2011 for such purpose. The Site would need to be rezoned from R2 – Low Density Residential to R3 – Medium Density Residential.

Council expects that it will not need to undertake consultation with a range of State Government agencies.

Council is seeking a Gateway Determination to indicate whether there is support for proceeding with the planning proposal. It is therefore suggested that the Gateway Determination should provide 6 months for Council to finalise the planning proposal and submit to the Department for the plan to be made, on the basis that technical studies will not need to be prepared.

### Part 1 - Objectives or Intended Outcomes

It is intended to allow the Site to be developed for medium density housing essentially in accordance with the above approved plans. As such there is no material difference between the approved development under SEPP (Seniors Housing) and the Site being developed, except the age requirement and other matters of accessibility.

The objective of the proposal is to facilitate value adding to the Site in a way that sensitively interfaces with surrounding residential development. The planning proposal as submitted to Council rezones the land to R3 – Medium Density Residential zone, which provides the following stated objectives:

- To provide for the housing needs of the community within a medium density residential environment.
- To provide a variety of housing types within a medium density residential environment.
- To enable other land uses that provide facilities or services to meet the day to day needs of residents.
- To encourage redevelopment of land for medium density housing in locations close to main activity centres within the Camden local government area.
- To minimise conflict between land uses within the zone and land uses within adjoining zones.

The intended outcomes of the proposal include:

- Allow the land to be developed for medium density housing, instead of seniors housing;
- To provide for the housing of the Camden LGA; and
- Preserve the residential amenity of the immediate area.

May 2014 Page 3

Planning Proposal for amendment to Camden LEP 2010 in relation in 3.59 Natellan Road, Currans Hill

### Part 2 - Explanation of Previsions

The site is currently zoned R2 Low Density Residential' under Camden LEP 2010. An extract of the LEP map as it relates to the subject site is provided in **Figure 2** below.

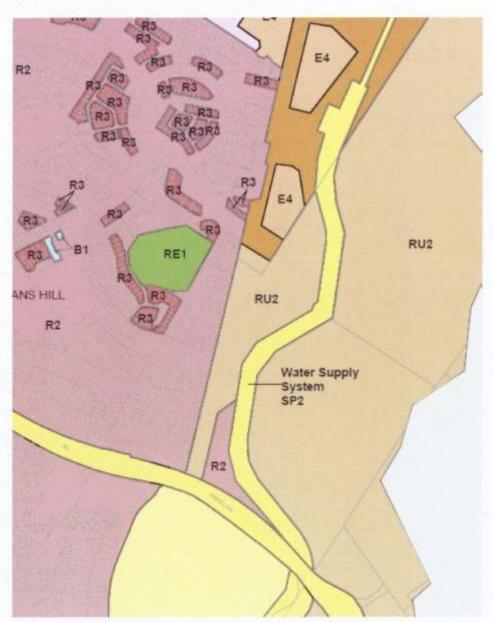


Figure 2 - Current Zoning Map (extract from LZN - 012)

It is proposed to amend Camden LEP 2010 by permitting the Site to be developed for medium density housing.

May 2014

Page 4

Planning Proposal for amendment to Camden LEP 2010 in relation in 359 Marellan Road, Currans Hill

### Part 3 - Justification

The proposed rezoning would ensure that there was additional development potential for the land, other than that permitted by the current zoning for residential purposes, including seniors housing development, particularly given the strategic location of the Site close to transport and other facilities within the immediate area.

The Site is ideally located essentially being on a major transport road being Narellan Road. The proposed landuse is such that there would be minimal impact on other residential properties adjoining the Site.

The following uses are permissible in the R2 zone, apart from those listed in Schedule 1(12):

Bed and breakfast accommodation; Boarding houses; Dual occupancies; Dwelling houses; Group homes; Home industries; Medical centres; Places of public worship; Roads; Seniors housing; Any other development not specified in item 2 or 4

Whilst the following landuses are prohibited.

Agriculture; Air transport facilities; Animal boarding or training establishments; Boat building and repair facilities; Boat sheds; Camping grounds; Caravan parks; Cemeteries; Charter and tourism boating facilities; Correctional centres; Crematoria; Depots; Eco-tourist facilities; Electricity generating works; Entertainment facilities; Exhibition homes; Extractive industries; Forestry; Freight transport facilities; Function centres; Health services facilities; Heavy industrial storage establishments; Home occupations (sex services); Industries; Mortuaries; Places of public worship; Recreation areas; Recreation facilities (indoor); Recreation facilities (major); Recreation facilities (outdoor); Registered clubs; Research stations; Residential accommodation; Retail premises; Rural industries; Sewerage systems; Sex services premises; Storage premises; Tourist and visitor accommodation; Transport depots; Vehicle body repair workshops; Vehicle repair stations; Veterinary hospitals; Warehouse or distribution centres; Waste or resource management facilities; Water recreation structures; Wharf or boating facilities; Wholesale supplies

It is proposed to amend the existing planning controls to facilitate the above land use.

### Section A - Need for the planning proposal

1. Is the planning proposal a result of any strategic study or report?

The proposal is embedded in the numerous strategic sub-regional planning documents, including the Metropolitan Strategy and Draft South West Sydney Strategy. The proposal has not been the result of a specific strategic study or report, except those reports submitted with the development application.

2. Is the planning proposal the best means of achieving the objectives or intended outcomes, or is there a better way?

May 2014 Page 5

Planning Proposal for amendment to Camden LEP 2010 in relation to 359 Nar tilan Road, Currans, if

Yes The planning proposal is the most appropriate method to enable the planning controls to be amended for the site to facilitate the proposed additional landuse. It represents the most logical way of achieving the intended objectives and outcomes, with there being no readily available and better alternative under the prevailing legislation.

### 3. Is there a net community benefit?

Yes. The following **Table 1** addresses the evaluation criteria for conducting a "net community benefit test" within the Draft Centres Policy (2009).

Evaluation Criteria	Y/N	Comment
Will the LEP be compatible with agreed State and regional strategic directions for development in the area (e.g. land release, strategic corridors, development within 800m of a transit node)?	Y	The proposed rezoning is compatible with the Metropolitan Plan 2036 and the Draft South West Subregional Strategy.
Is the LEP located in a global/regional city, strategic centre or corridor nominated within the Metropolitan Strategy or other regional/subregional strategy?	Y	The subject Site is identified within a key strategic corridor being proximate to the Narellan Town Centre that provides a full range of services and facilities at Mount Annan Centre that contains three supermarkets and a number of specialty shops, facilities and services.
Is the LEP likely to create a precedent or create or change the expectations of the landowner or other landowners?	N	The proposed rezoning is unlikely to create a precedent within the locality or change the expectations in respect of the site as it is currently zoned for low-density residential purposes, and approved for a seniors housing development.
Have the cumulative effects of other spot rezoning proposals in the locality been considered? What was the outcome of these considerations?	Y	All other spot rezonings before Council in the Camden Local Government Area generally comply with Council's strategic directions. This proposal also complies with the higher level Government Strategies.
Will the LEP facilitate a permanent employment generating activity or result in a loss of employment lands?	Y	The site when rezoned will facilitate additional and affordable housing close to residential areas and growth areas.
Will the LEP impact upon the supply of residential land and therefore housing supply and affordability?	Y	The proposal will have a positive impact or the residential supply of land.
Is the existing public infrastructure (roads, rail, utilities) capable of servicing the proposed site? Is there good pedestrian and cycling access? Is public transport currently available or is there infrastructure capacity to support future transport?	Y	The existing public infrastructure is adequate to meet the needs of the proposal. The site is serviced and is connected to the sewerage system. It is unlikely that roads will need to be upgraded by this proposal.
Will the proposal result in changes to the car distances travelled by	N	The proposal will result in less trave distances with employment being located

May 2014 Page 6

Planning Proposal for amendment to Camden LEP 2010 in relation to 35 P Na ellan Road, Corruns VI

In been	11	IDDOLIDILE
Evaluation Criteria	Y/N	Comment
customers, employees and suppliers? It so what are the likely impacts in terms of greenhouse gas emissions, operating costs and road safety?	3	within the immediate area of Smeaton Grange and Campbelltown to the east. A bus service also operates along Narellan Road and provides access to employment and high order public transport.
Are there significant Government investments in infrastructure or services in the area where patronage will be affected by the proposal? If so, what is the expected impact?	N	The proposal does not require significant investment in public infrastructure, but it will utilise the existing infrastructure and services.
Will the proposal impact on land that the Government has identified a need to protect (e.g. and with high biodiversity values) or have other environmental impacts? Is the land constrained by environmental factors such as flooding?	Y	The land is not mapped as flood prone or subject to other hazards that would restrict development.
Will the LEP be compatible or complementary with surrounding adjoining land uses? What Is the impact on the amenity in the location and wider community?  Will the public domain improve?	Y	The proposal is compatible with adjoining residential land uses the Currans Hill estate. The site is not an isolated area and is well serviced by existing infrastructure.
Will the proposal increase choice and competition by increasing the number of retail and commercial premises operating in the area?	N	The development will contribute to the improved trade of nearby facilities/centres.
If a stand-alone proposal and not a centre, does the proposal have the potential to develop into a centre in the future?	N/A	N/A
What are the public interest reasons for preparing the draft plan? What are the implications of not proceeding at that time?	Y	The proposal will provide an additional landuse to assist in meeting housing needs in the area, including housing affordability.
Will the public domain improve?	Y	The proposal will achieve the requirements of the LEP.

Overall, the proposal will provide a net community benefit for the following reasons:

- It constitutes a balanced and appropriate use of land and is generally in keeping with the adjoining residential area.
- The proposal will contribute to the identified need for an additional landuse in the immediate area for medium density housing.
- The proposal will not result in any significant adverse environmental impacts.

May 2014

Page 7

Planning Proposal for amendment to Camden LEP 2010 in relation to 359 Marei an Road, Carrans Hill

### Section B - Felationship to Strategic Planning Framework

4. Is the planning proposal consistent with the objectives and actions contained within the applicable regional or sub-regional strategy (including the Sydney Metropolitan Strategy and exhibited draft strategies)?

Yes. There are a number of State Government Strategies and Policies that provide the strategic context for the development of the Precinct. They comprise:

- . The NSW State Plan 2021;
- The Metropolitan Plan for Sydney 2036;
- The Draft South West Subregional Strategy; and
- The Draft Centres Policy 2009.

### The NSW State Plan 2021

The planning proposal is consistent with many of the 32 goals in the five strategies of the Plan; particularly with regard to providing quality transport services, building liveable centres and providing housing.

The Metropolitan Plan for Sydney 2036

The planning proposal contributes to the achievement of a number of the Plan's strategic directions and objectives.

"The Metropolitan Strategy seeks to strategically locate employment, ensure good management of existing land resources, ensure there is sufficient supply of suitable commercial sites and employment lands and efficiently utilising existing infrastructure".

The Metropolitan Strategy City of Cities: A Plan for Sydney's Future was released in 2005 and set the overall strategic vision for the Growth Centres. In December 2010, the NSW Government released Metropolitan Plan for Sydney 2036 - updating the Metropolitan Strategy and integrating it with the \$50.2 billion Metropolitan Transport Plan.

As a 25 year planning strategy, the aims and objectives of City of Cities remain integral to the delivery of new communities in the Growth Centres under the Metropolitan Plan:

- More jobs are expected to be located in the regional cities and specialised centres of Western Sydney, including areas that will have direct access to and from the Growth Centres.
- Major Centres, including Leppington in the South West Growth Centre and Rouse Hill in the North West Growth Centre, will be a focus for shopping, health and tertiary education and some medium and high density housing.

May 2014 Page 8

Planning Proposal for amendment to Camden LEP 2010 in relation to 350 Nati illan Road, Currans Hi

 Improved suburban towns, villages and neighbourhoods will provide healthier environments and access to high quality and suitable housing, jobs, transport choices and open space.

 The Sydney Metropolitan region's transport network will be expanded and improved to provide access to jobs and services. Investment in the rail network and strategic bus corridors will provide faster and direct public transport linking towns, villages and neighbourhoods to areas where jobs are concentrated.

- By concentrating the bulk of new development in the Growth Centres, valued rural and resource lands will be protected. Green areas will be preserved to provide habitat for native animals and recreational opportunities for residents and visitors.
- Subregional planning will incorporate the plans for the Growth Centres in the wider North West and South West subregions. Planning for new jobs and population growth in the Growth Centres will be considered alongside Sydneywide objectives.

Strategic Direction D – Housing Sydney's Population provides the following relevant aims:

- locating at least 70% of new housing within existing urban areas and up to 30% in new release areas
- locating at least 80% of new homes within the walking catchments of existing and planned centres of all sizes with good public transport
- setting new housing targets in Subregional Strategies and Local Environmental Plans
- ensuring local planning controls include more low rise medium density housing in and around smaller local centres
- improving the quality of new housing development and urban renewal by strengthening the Governments role in ensuring good design outcomes

The Planning Proposal is consistent with the above aims of Strategic Direction D.

### Draft Subregional Strategy

Subregional planning is an important aspect of the planning and implementation of the 2005 Metropolitan Strategy, City of Cities: A Plan for Sydney's Future. The metropolitan area is too large and complex to resolve all the planning aims and directions down to a detailed local level through one Metropolitan Strategy.

Subregional planning is an intermediate step in translating the Metropolitan Strategy to a local level, and recognises that some issues extend beyond local government boundaries and require a 'subregional' approach. The draft Subregional Strategies act as a broad framework for the long term development of the area, guiding government investment and linking local and state planning issues.

The aims of the subregional planning are:

 To provide a forum for councils to allocate the local distribution of housing and employment capacity targets based on the principles of the Metropolitan

May 2014 Page 9

Planning Proposal for amendment to Camden LEP 2010 in relation to 35 r Mahillan Road, Currains Hill

Strategy, and to work together on complementary future directions especially in centres crossing LGA boundaries.

 To provide for balanced growth among LGAs to build upon regional strengths and bolster opportunities.

To identify the future role of Strategic Centres and Corridors, as well as Towns, Villages and Neighbourhood Centres in relation to the overall metropolitan structure.

To focus coordinated State agency involvement and asset management with respect to Strategic Centres and corridors including providing a basis for the

prioritisation of investment.

To assist planning for regional facilities, within and between subregions.

The Strategy has several areas of matters for consideration in local planning matters; namely:

- Economy and Employment
- Centres and Corridors
- Housing
- Transport
- Environment, Heritage and Resources
- · Parks, Public Places and culture
- Implementation and Governance

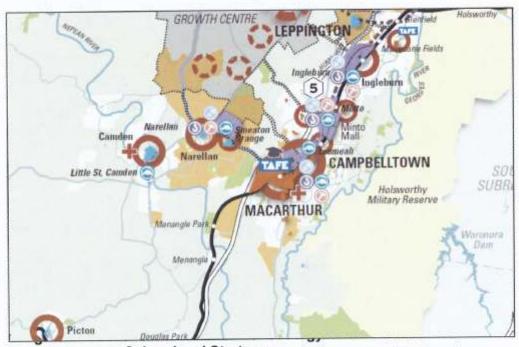


Figure 3 - Context to Subregional Strategy

Draft Centres Policy 2009

The planning proposal responds to the six key principles of the Draft Policy as follows:

May 2014

Page 10

Planning Proposal for amendment to Camden LEP 2010 in relation to 55

to focus retail and commercial activity in the existing Narellan Town Centre facilitating the efficient use of transport and other infrastructure, proximity to labour markets, and to improve the amenity and liveability of the centre:

it seeks to introduce flexibility to enable the centre to grow, and enable the

new centre at Leppington to form;

community demand for floor space has determined the need for additional

retail floor space;

it seeks to promote a planning system that ensures that the supply of available floor space always accommodates the market demand, to help facilitate new entrants into the market and promote competition;

it seeks to promote a planning system that supports a wide range of retail and commercial premises in all centres (Narellan, Leppington, Campbelltown-Macarthur, Camden and the South West Growth Centre), contributing to ensuring a competitive retail and commercial market; and

the development vision proposes a well-designed retail and commercial facility to ensure it contributes to the amenity, accessibility, urban context and

sustainability of the Narellan Town Centre.

### Regional Policies and Strategies

A number of regional policies and strategies have been developed, particularly focussing on the employment and industrial development of the south west sector of Sydney, and the region known as "MACROC" (or Macarthur Regional Organisation of Councils). MACROC comprises Camden, Camden and Wollondilly LGAs (the Outer South Western Sydney accommodating approximately 240,000 people).

In this regard the subject land is located on the fringe of Urban Release Areas and close to employment workforce. Employment opportunities for future residents of these areas are essential to meet the objectives of the above Policies.

### Greater Western Sydney Regional Economic Profile 2006

The Greater Western Sydney Regional Economic Profile provides a comprehensive coverage and analysis of economic and business conditions for Greater Western Sydney, concluding that Greater Western Sydney offers a competitive business environment and is the largest manufacturing region in The proposal is consistent with this document by providing employment opportunities in the aged care sector, including service and maintenance staff.

Is the planning proposal consistent with the local council's Community Strategic Plan or other local strategic plan?

The Camden Strategic Plan portrays a vision of Camden in the year 2040, as adopted at the Council meeting of 14 December 2010. To realise this vision 6 key direction areas are established around which strategies and actions are fashioned.

Page 11

May 2014

Planning Proposal for amendment to Camden LEP 2010 in relation to 358 Nare lan Road, Currans I

The areas of most relevance include

- Actively Managing Camden's Growth.
- Healthy Urban and Natural Environments.
- A Prosperous Economy.
- Effective and Sustainable Transport.
- An Enriched and Connected Community
- Strong Local Leadership

### **Actively Managing Camden's Growth**

The development proposal is consistent with the relevant aspects of the Growing Pains – Key Challenges Objectives. The subject site is located within an established area and by permitting an additional landuse will be consistent with managing growth.

### Healthy Urban and Natural Environments

The proposal will not impact on any nearby natural system.

### A Prosperous Economy

The development proposal is focused upon contributing to a positive urban design outcome.

### Effective and Sustainable Transport

The site provides development that is readily accessible to public transport. A bus service operates along Narellan Road and accesses major centres and transport.

### An Enriched and Connected Community

Customers will have the opportunity to be involved with and linked to facilities and services in the Narellan Town Centre and broader vicinity.

### A Strong Local Leadership

Not applicable to this development planning proposal.

6. Is the planning proposal consistent with applicable state environmental planning policies?

The planning proposal is consistent with applicable state planning policies.

 Is the planning proposal consistent with applicable Ministerial Directions (s.117 directions)?

The planning proposal is consistent with applicable Ministerial Directions.

S.117 Direction	Contents	I lattitud i topoco.	Consistent
3.1 Residential	The objectives of this direction are:	The planning proposal will continue the existing residential zone.	Yes
May 2014			Page 12

Planning Proposal for amendment to Camden LEP 2010 in relation to 35 o encourage a variety and choice of housing types to provide for existing and future housing needs; to make efficient use of existing infrastructure and services and ensure that new housing has appropriate access to infrastructure and services; and c) to minimise the impact of residential development on environment resource lands. Yes proposal provides The objective of this direction is 3.4 increase level of transport usage. to ensure that urban structures, Integrating land land forms, use and locations, development designs, transport subdivision and street layouts achieve the following objectives: a) improving access to housing jobs and services by walking, cycling and public transport; increasing the choice of transport and available dependence reducing cars; travel demand c) reducing including the number of trips generated by development and the distances travelled, especially by car; supporting the efficient and viable operation of public transport services; and e) providing for the efficient movement of freight. The subject site is not known to be Yes The objective of this direction is affected by acid sulfate soils. to avoid significant adverse Acid Sulphate environmental impacts from the Soils use of land that has a probability of containing acid sulfate soils. Yes The objective of this direction is It is not intended include 6.1 provisions in the LEP. to ensure that LEP provisions Approval and the efficient and encourage Referral assessment appropriate Requirements development.

### Section C – Environmental, Social and Economic Impact

8. Is there any likelihood that critical habitat or threatened species, populations or ecological communities, or their habitats, will be adversely affected as a result of the proposal?

No, the site is well removed from ecological corridors.

May 2014

Page 13

Planning Proposal for amendment to Camden LEP 2010 in relation to 351 Nar Illan Road, Currans II

9. Are there any other likely environmental effects as a result of the planning proposal and how are they proposed to be managed?

The site is not affected by any environmental constraints.

10. How has the planning proposal adequately addressed any social and economic affects?

The proposal has positive social and economic contributions and will provide additional diversity in housing choice.

### Section D - State and Commonwealth interests

11. Is there adequate public infrastructure for the planning proposal?

All services are readily available or can be augmented to the site.

12. What are the views of state and Commonwealth public authorities consulted in accordance with the gateway determination?

The relevant State and Commonwealth public authorities would be consulted following the receipt of a favourable Gateway Determination. Council would be responsible for carrying out this consultation in accordance with Section 57 of the EP&A Act, although given the nature of the proposal, it is likely that a limited number of authorities would be consulted.

### Part 4 - Community Consultation

Should a Gateway Determination be received that supports proceeding with the planning proposal, it is recommended that it will be publicly exhibited for a period of 28 days.

It is considered that no consultation is required with public authorities under section 56(2)(d) of the EP&A Act 1979, as amended, given the minor nature of the proposal.

### Camden Council

### General Purpose Financial Statements

for the financial year ended 30 June 2014

Statement by Councillors and Management made pursuant to Section 413(2)(c) of the Local Government Act 1993 (as amended)

The attached General Purpose Financial Statements have been prepared in accordance with:

- The Local Government Act 1993 (as amended) and the Regulations made thereunder,
- The Australian Accounting Standards and professional pronouncements, and
- The Local Government Code of Accounting Practice and Financial Reporting.

To the best of our knowledge and belief, these Financial Statements:

- present fairly the Council's operating result and financial position for the year, and
- accords with Council's accounting and other records.

We are not aware of any matter that would render the Reports false or misleading in any way.

Signed in accordance with a resolution of Council made on 9 September 2014.

Cr Lara Symkowiak MAYOR	Cr Penelope Fischer DEPUTY MAYOR
Ron Moore GENERAL MANAGER	Paul Rofe RESPONSIBLE ACCOUNTING OFFICER

3PF3 ZU14

### Camden Council

### Special Purpose Financial Statements for the financial year ended 30 June 2014

### Statement by Councillors and Management

made pursuant to the Local Government Code of Accounting Practice and Financial Reporting

### The attached Special Purpose Financial Statements have been prepared in accordance with:

- The NSW Government Policy Statement "Application of National Competition Policy to Local Government".
- The Division of Local Government Guidelines "Pricing & Costing for Council Businesses -A Guide to Competitive Neutrality".
- The Local Government Code of Accounting Practice and Financial Reporting.

### To the best of our knowledge and belief, these Financial Statements:

- Present fairly the Operating Result and Financial Position for each of Council's declared Business Activities for the year, and
- Accord with Council's accounting and other records.

We are not aware of any matter that would render these Statements false or misleading in any way.

Signed in accordance with a resolution of Council made on 9 September 2014.

Cr Lara Symkowiak MAYOR	Cr Penelope Fischer DEPUTY MAYOR
Ron Moore GENERAL MANAGER	Paul Rofe RESPONSIBLE ACCOUNTING OFFICER

		Expected Comments Completion	As part of the Organisation Structure Council resolved to establish a Business Assurance and Risk Committee. The Business Assurance and Risk Committee Charter was adopted in June 2014 and it was resolved to fund program expenses and Committee member fees from the 2013/14 Budget.	The purpose of this allocation is for the engagement of specialist advise for specific projects which are at the discretion of the General Manager.	The purpose of this allocation is for specific projects at the discretion of the Director Development & Environment.	Council has commenced a number of reviews contributing to the updating of the Camden Town Centre Strategy.  Funds are required to be revoted to allow for further reports and public consultation.	The purpose of this allocation is for specific projects at the discretion of the Director Works & Services.	The remaining balance of Councillor Ward Funds is \$36,013. Council may elect to revote these funds into the Jun-15 2014/15 budget. If Council does choose to carry forward these funds, the balance available to Councillors in the 2014/15 budget would be \$66,013.		Funds are required to be revoted to 2014/15 to complete the GIS systems review. There have been delays associated with the availability of the consultant now scheduled to start in August 2014.	There have been delays in delivering this project due to Jun-15 associated technical issues with Council's electronic budgeting software.	There have been delays with this project as a result of specifications required by Council's software provider. Funds are required to be revoted for SPYDUS system images.	A contractor has been appointed to assist with Systems Administrator duties during staff vacancies. The balance of funds remaining are required to find for committed costs.
	ı	Total	\$25,909	\$21,759	\$35,201	000'05\$	\$18,664	\$36,013	\$187,546	000'08\$	\$25,000	\$12,200	\$15,000
		Income	0\$	0\$	0\$	0\$	0\$	ος.	\$0	0\$	0\$	0\$	Atťachm
	8	neol	0\$	S\$	0\$	05	8	\$	80	95	05	0\$	Atta
	Funding	Revenue	\$25,909	\$21,759	\$35,201	0\$	\$18,664	\$30,000	\$131,533	\$30,000	0\$	\$12,200	\$15,000
	Source of Funding	Waste	0\$	\$	85	S,	95	S	\$0	95	95	oş	8
		Keserve Cont.	0\$	8	8	\$50,000	0\$	\$6,013	\$56,013	0\$	\$25,000	0\$	0\$
		Grant.	05	\$	0\$	0\$	0\$	0\$	\$0	0\$	0\$	0\$	0\$
		Section 94	0\$	0\$	0\$	0\$	0\$	0\$	\$0	0\$	\$0	0\$	0\$
		Revote	\$25,909	\$21,759	\$35,201	\$50,000	\$18,664	\$36,013	\$187,546	\$30,000	\$25,000	\$12,200	\$15,000
		Proposed	\$25,909	\$21,759	\$35,201	\$50,000	\$18,664	\$36,013	\$187,546	000'08\$	\$25,000	\$12,200	\$15,000
		March	95	85	0\$	05	0\$	S\$	95	95	90	0\$	\$\$
		December	orting Document	s for the 0	S Ordinary	S Council Me	eeting he	eld on 9 Septe	80	er 2014 - F	age 27	oş.	
			\$0	0\$	\$0	\$0	95	\$	95	\$0	\$0	\$0	\$

		capetices comments Completion	The balance of funds remaining in Council's training budgets is required to be revoted. Research is currently underway for a new leadership program to be held in 2014/15.	The balance of funds remaining is required to be revoted Nov-14 with a final review of the documents required prior to the release of the strategy.		Council has been unable to commence the implementation of its community engagement strategy due to staff vacancies. It is recommended these funds are carried forward to 2014/15.	Council has been unable to complete its service level review due to staff vacancies. It is recommended these funds are carried forward to 2014/15.	The Narellan Town Centre Urban design study is underway with a consultant engaged to complete economic modelling and a feasibility study. The study is nearing completion, with public consultation required to be undertaken.	Funds are required to be revoted as Council has engaged a consultant for a 12 week program to complete an Urban Nov-14 Design Audit Review of the LGA. Amendments to Camden's Development Control Plan will follow the review.	The balance of funds remaining are recommended to be Jun-15 revoted to assist with Council's Business Alliance and other significant expenses in 2014/15.		With the implementation of Council's electronic document management system and mobility devices for staff, funds are required to be revoted for the scanning of Jun-15 Development Applications. The balance of funds remaining have been committed with contractors in the process of scanning records currently held both onsite and offsite.	Funds required to develop an online information package and guide for business. It is recomforted to 1014/15.
		TOTAL	\$80,355	\$7,800	\$184,298	\$20,000	\$17,000	\$64,460	\$70,000	\$3,549	\$175,009	\$41,426	\$20,000
	Sept.	Income	0\$	0\$	\$0	0\$	0\$	os	°\$0	0\$	\$0	0\$	Attachm
	902	Loan	0\$	05	\$0	05	05	0\$	05	05	90	0\$	
	Source of Funding	Revenue	\$80,355	\$7,800	\$184,298	\$20,000	\$5,000	\$64,460	\$70,000	\$3,549	\$163,009	\$41,426	\$20,000
	Source of	Mgmt	05	os S	\$0	os	0\$	0\$	05	0\$	80	\$	S,
		Cont.	0\$	05	\$0	0\$	\$12,000	0\$	0\$	0\$	\$12,000	S	8
	1	Cont.	0\$	0\$	\$0	0\$	0\$	0\$	0\$	0\$	\$0	os	\$0
	Continue	94	0\$	oş.	\$0	0\$	0\$	0\$	OŞ.	0\$	\$0	0\$	0\$
Ĭ	Town	Revote	\$80,355	\$7,800	\$184,298	\$20,000	\$17,000	\$64,460	\$70,000	\$3,549	\$175,009	\$41,426	\$20,000
	December	June	\$80,355	\$7,800	\$104,298	oş.	0\$	\$64,460	\$70,000	\$3,549	\$138,009	\$41,426	\$20,000
		March	0\$	0\$	\$80,000	\$20,000	\$17,000	80	05	0\$	\$37,000	0\$	\$
		December 1	orting Doc	g uments for	\$0	Ordinary (	S Council Me	eting held on s	September	ള 2014 - Pa	0\$	<del>g</del> 29	S,
	1		\$0	0\$	\$0	\$0	\$0	0\$	\$0	0\$	\$0	0\$	ŞQ ŞQ

					ľ										
1	Ottorel Appen	pen		Proposed	Total	Saction	Grant	Becarse	Vices of Funding	Funding	900	Other	Total	Expected	Comments
	December	March	ء	June	Revote	96	Court	Cont.	Mgmt	Revenue	loan	Income		Completion	est Barriero.
9,	orting Document	08	05	\$12,224	\$12,224	0\$	0\$	8,	05	\$12,224	O\$	0\$	\$12,224	Jun-15	Council together with the Companion Animals Committee is in the process of creating a Responsible Pet Ownership and Dog Safety Program targeted at children from yr 3-6. The balance of funds remaining are required to be revoted to 2014/15 to allow for the establishment of the program.
9,	s for the Ordinar	05	05	\$10,727	\$10,727	0\$	\$10,727	0\$	05	0\$	O\$	0\$	\$10,727	Jul-15	The balance of funds remaining are required to be revoted to 2014/15 to undertake Woody Weed removal at the Town Farm. There have been delays due to the appointment of suitable contractors. This allocation is funded through the Hawkesbury Nepean CMA Incentives Grant Program.
0		95	\$47,000	\$23,952	\$880,952	\$0	\$11,728	80	\$807,000	\$12,224	90	\$50,000	\$880,952		
93	ouncil Me	95	S	\$1,967	\$1,967	0\$	\$1,967	05	05	0\$	0\$	0\$	\$1,967	Jul-14	Funds required for committed costs against the project. This project is funded by Grant (State Government) Income.
9,	eting held o	93	05	\$23,395	\$23,395	os	0\$	0\$	0\$	\$23,395	05	0\$	\$23,395	0ct-14	Funds are required to be revoted to 2014/15. The work has been scheduled for the October long weekend to minimise disruption to users as the pool will be closed for 2 days whilst construction is in progress.
93	n 9 Septem	95	\$	\$40,000	\$40,000	0\$	\$20,000	\$20,000	0\$	0\$	0\$	0\$	\$40,000	Dec-14	Council accepted a grant from NSW Maritime in February 2014. There have been delays associated with quotations that are currently being finalised. The project will be completed by December 2014.
9,	ber 2014 -	93	\$	\$6,732	\$6,732	0\$	\$6,732	0\$	0\$	0\$	0\$	0\$	\$6,732	Aug-14	Funds are required to be revoted for costs committed against the project. Final work to be completed by August 2014. This is funded by Grant (State Government) income.
92	er.	0\$	80	\$72,094	\$72,094	\$0	\$28,699	\$20,000	80	\$23,395	90	\$0	\$72,094		
9,	ge 31	\$1,429,600	009'	\$2,000,000	\$3,429,600	\$3,429,600	os	0%	0%	0\$	S,	0\$	53,429,600	Dec-14	In 2012, Council entered into a funding agreement for the construction of the Camden Bypass intersection and Spring Farm link road. Council's contribution towards the construction of the intersection is \$4,429,600. Council has recently been advised that this project will not be completed until August 2014, and as such, Council's remaining contribution will not be required until 2014/15.
.9		0355.0	90	φ	cass non	υ\$	6455 000	5	V5	φ	Atta	Attachm	\$455.000	hm.15	Council accepted a grant from the Metropolitan Greenspace Program in December Dir Bridge for the development of the Macarbud Regional Recreation Trail. The works are to be completed by Urban Growth, Campballtown and Camb

F 2013/14 BLIDGET

				-				Source of Eunding	Jumpling					
8	Council Approved	ed	Proposed	Total	Section	Grant	Reserve	Waste	General	dOQ	Other	Total	Expected	Comments
2	December	March	June	Revote	94	Cont.	Cont.	Mgmt	Revenue	Loan	Income		Completion	
0\$	orting Dod	30 \$40,000	0\$	\$40,000	0\$	o\$	\$40,000	0\$	0\$	0\$	0\$	\$40,000	Jun-15	There has been delays associated with the Development Application requirements for this project. Funds will not be required until 2014/15.
0\$	cuments for	0\$ 05	\$56,953	\$56,953	0\$	\$30,021	\$26,932	0\$	0\$	0\$	0\$	\$56,953	Jun-15	Council accepted grant funding in October 2012 under the Floodplain Risk Management Grants Scheme. The balance of funds are required to be revoted to complete the works outlined within the grant funding agreement.
0\$	the Ordinary	05	\$48,621	\$48,621	0\$	0\$	\$35,921	05	\$12,700	05	0\$	\$48,621	Jun-15	The balance of funds remaining are required to be revoted for costs committed as part of the Argyle Street upgrade stage 1 works.
0\$	Council Mee	05 05	\$31,232	\$31,232	0\$	\$10,411	\$20,821	05	0\$	05	0\$	\$31,232	Jun-15	Council accepted grant funding in October 2012 under the Floodplain Risk Management Grants Scheme. The balance of funds are required to be revoted to complete the works outlined within the grant funding agreement.
\$0	eting he	05 05	\$61,299	\$61,299	0\$	0\$	\$61,299	0\$	0\$	0\$	0\$	\$61,299	Jun-15	Funds required to be revoted to complete the design of projects which have been identified but not yet started.
0\$	ld on 9 Sept	05 09	\$10,610	\$10,610	0\$	\$3,537	\$7,073	0\$	0\$	0\$	0\$	\$10,610	Jun-15	Council accepted grant funding in October 2012 under the Floodplain Risk Management Grants Scheme. The balance of funds are required to be revoted to complete the works outlined within the grant funding agreement.
0\$	ember 2014	05	\$17,200	\$17,200	0\$	0\$	\$17,200	0\$	0\$	0\$	0\$	\$17,200	Jun-15	Funds are required to be revoted for planned design works to evaluate the existing drainage infrastructure in the Camden Town Centre. This project has commenced and will be completed during 2014/15.
0\$	- Page 3	0 \$0	\$40,000	\$40,000	0\$	0\$	\$40,000	0%	\$0	0\$	0\$	\$40,000	Jun-15	Designs have been prepared for the entry signage and are to be reviewed by Council. Funds are required to be revoted for sign construction costs.
0\$	33	05 05	866\$	\$998	0\$	0\$	0\$	0\$	866\$	0\$	0\$	\$998	Jun-15	Funds are required to be revoted for committed costs against the projects for child restraint fitting days and resources in 2014/15.
0\$	<del></del>	0\$	\$2,000	\$2,000	0\$	0\$	0\$	O\$	\$2,000	0\$	0\$	\$2,000	Jun-15	2 5 4 9 -
\$0	35	\$0 \$0	\$500	\$500	\$0	\$0	\$0	\$	\$500	Atta	Attachm »	\$500	Jun-15	Council was unable to hold the Camden Play Day in 2013/14. It is recommended these funds are carried

		10			=					-		150
	Comments		The installation of the bicycle racks was delayed in 2013/14 at the Camden Town Farm due to heritage issues. This issue has now been resolved and work programmed for completion in 2014/15.	A contractor has been appointed to assist with Traffic Engineer duties while short staffed for a period up to 3 months starting May 2014. The balance of funds remaining are required to be revoted for the committed costs.	Funds are required to be revoted for costs committed against this project. This project is funded by WaSIP Grant (State Government) income.	Lights are to be installed at the Council Depot and Camden Library. Delays have been experienced with delivery as the materials were required to be custom made overseas.	Council officers are currently determining the scope and requirements to engage a consultant to undertake a design for this intersection. Funds are recommended to be revoted to 2014/15.	Water Savings strategies are to be implemented by Council at Camden Pool, expected to be complete by December 2014. It is recommended that the funds be revoted to 2014/15.	Funds are required to be revoted for costs committed against the project. Consultation is currently being undertaken on design of signs to be installed at Gundungurra Reserve.	The design of Council's biodiversity cards and brochures for preschool has been finalised and is ready to be printed. Funds are required for these committed costs against the project. This project is funded by WaSIP Grant (State Government) Income.	This program runs over the winter months to educate residents about Wood Smoke reduction. Council is currently offering incentives and a report will be finalised by October 2014.	The project lunchbox grant program has included projects such as promotional displays, surveys and blogging
	Expected	Completion	Jun-15	Sep-14	Sep-14	Dec-14	Jun-15	Dec-14	Sep-14	Sep-14	0ct-14	;
	Total		\$3,000	\$31,032	\$4,004	\$32,512	\$10,000	\$11,467	\$3,663	\$13,898	\$27,884	
	Other	Income	\$0	\$0	\$0	\$0	\$0	0\$	\$0	oş.	0\$	Attachm
	doq	Loan	\$0	80	0\$	90	0\$	0\$	0%	os	95	Atta
Funding	General	Revenue	\$3,000	\$31,032	\$0	\$32,512	\$10,000	\$	\$0	oş.	0\$	;
Source of Funding	Waste	Mgmt	80	80	0\$	05	0\$	0\$	0%	os	8	1
	Reserve	Cont.	80	80	0\$	0\$	0\$	\$11,467	0\$	0\$	8	1
	Grant	Cont.	\$0	So.	\$4,004	0\$	0\$	0\$	\$3,663	\$13,898	\$27,884	
	Section	96	\$0	\$0	0\$	0\$	0\$	0\$	0\$	0\$	0\$	;
	Total	Revote	\$3,000	\$31,032	\$4,004	\$32,512	\$10,000	\$11,467	53,663	\$13,898	\$27,884	
	Proposed	June	\$3,000	\$31,032	\$4,004	\$32,512	\$10,000	\$11,467	\$3,663	\$13,898	\$27,884	
		March	05	80	0\$	0\$	0\$	0\$	05	os	OŞ.	:
	Council Approved	December	orting Docu	ments for the 0	S Ordinary Co	suncil Meetin	g held on 9	September	3 2014 - Pag	e 35	- 5%	;
	CO	į	\$0	\$0	0\$	0\$	0\$	0\$	0\$	0\$	0\$	

		$\vdash$			֓֟֟֟֟֟֟֓֓֓֓֓֟֟ <u>֚</u>				Source of Funding	Sunding						
3	Council Approved	roved		Proposed	Total	Section	Grant	Reserve	Waste	General	900	Other	Total	Expected	Comments	
	Decemo	4	March	June	Revote	96	Cont.	Cont.	Mgmt	Revenue	loan	Income		Completion		
9,5	nang Docume	Sarting Documo	\$425,000	\$157,000	\$582,000	0\$	0\$	\$394,500	0%	\$0	0\$	\$187,500	\$582,000	Jun-15	A detailed review of Council's plant requirements has led to delays in placing orders for the replacement of a number of plant items. There is a significant lead time required between order placement and delivery of these vehicles.	
9,	nts for the Ord	nts for the Ore	\$215,000	\$118,500	\$333,500	0\$	0\$	\$243,500	05	\$0	0\$	\$90,000	\$333,500	Jun-15	A detailed review of Council's plant requirements has led to delays in placing orders for the replacement of a number of plant items. There is a significant lead time required between order placement and delivery of these vehicles.	
9,	iniary Couric	S Sinary Counc	80	000'08\$	000'08\$	0\$	0\$	0\$	05	\$80,000	0\$	0\$	\$80,000	Jun-15	Funds are required to be revoted to 2014/15. The purchase of the new truck and trailer was delayed to allow for the appointment of the new Natural Areas team to be employed first.	
9,	n weeting	S Il Mootine	0\$	\$135,000	\$135,000	0\$	0\$	0\$	o\$	\$135,000	0\$	\$0	\$135,000	Jun-15	A detailed review of Council's new plant requirements is underway and has led to the delay in purchasing this additional item of plant.	
9,	i nela on	g hold on	0\$	\$51,000	\$51,000	0\$	0\$	0\$	0\$	\$51,000	0\$	0\$	\$51,000	Jun-15	A detailed review of Council's new plant requirements is underway and has led to the delay in purchasing this additional item of plant.	
9,	a sebrember	Q Soptombor	0\$	\$6,000	\$6,000	0\$	0\$	0\$	05	\$6,000	0\$	0\$	\$6,000	Jun-15	Cobbitty RFS are currently undertaking fundraising for a training facility at the site. Council's contribution towards this project will be required after development approval of the building works. Funds are recommended to be revoted to 2014/15.	
9,	2014 - Pa	2014 P	\$630,000	\$15,240	\$645,240	0\$	0\$	0\$	0\$	\$645,240	95	oş.	\$645,240	Jun-15	There have been delays in the project associated with the design process. These works will be scheduled for completion as part of the 2014/15 works program.	
9,	aye o/	g 27	80	\$15,000	\$15,000	0\$	0\$	\$15,000	05	°\$0	80	\$0	\$15,000	Dec-14	There have been delays as a result of sourcing originally specified structural timbers and quotations. Funds are required to be revoted to allow for the renewal work in 2014/15. This project is funded through the Community infrastructure Renewal Program.	
9,		- 8	05	\$42,180	\$42,180	0\$	0\$	0\$	05	\$42,180	05	0\$	\$42,180	Sep-14	Ongoing building works has been undertaken during 2013/14. The balance of funds remaining is required to be revoted to allow for additional works resulting from the organisational restructure and additional staff requirements.	
9,		8	\$0	\$35,000	\$35,000	\$0	\$0	\$35,000	\$0	\$0	Atta	Attachm	\$35,000	Dec-14	There has been delays with the tir(n) Ro s) (i) advice for the implementation plan of environmental improvements at Council's works depot. It is	,

	Comments		The installation of a Shade Sail is planned together with playground replacement works. This was unable to be completed in 2013/14 as no suitable playgrounds locations were renewed this year. Funds are required to be revoted to 2014/15 when suitable playground locations have been identified.	There have been delays in replacing the failed pump at Harrington Park Lake due to obtaining suitable quotations. Funds are required to be revoted to 2014/15.	There have been delays in the delivery of the goal posts at Jack Nash Reserve, Funds are required to be revoted to 2014/15.	The balance of funds remaining is required to be revoted for committed costs against the project at Cawdor Road. This project is funded by RMS Grant Income.	The balance of funds remaining is required to be revoted for committed costs against the project at Cawdor Road. This project is funded by RMS Grant Income.	There have been delays associated with other works at Richardson Road during 2013/14. Funds are required to be revoted for crossing works in 2014/15. This allocation is funded through the Community Infrastructure Renewal Program.	There have been delays in commencing this project as Council has identified the works are to be completed in conjunction with the roundabout construction at the Macarthur/Merino Intersection. Funds are required to be revoted to 2014/15.	There have been delays associated with the design of the project. Funds are required to be revoted to 2014/15 to allow for the construction of the traffic facilities.	Funds are required to be revoted to 2014/15 as there have been delays due to staff vacancies. This allocation is funded through the Community Infrastructure Renewal Program.		There have been delays in the commencement of drainage works required within the Elderslie release area. The delays are primarily due to the approval of the design plans by the Office of Water. These delays have meant that Council has been unable to proceed to construction tender process. Consecutive awarded in August 2014.
	Expected	Completion	Dec-14	Dec-14	Aug-14	Jul-14	Jul-14	0ct-14	Apr-15	Apr-15	Apr-15		Jun-15
	Total		\$20,000	\$10,000	\$5,400	\$10,442	\$14,637	\$10,033	\$100,000	\$40,000	\$71,871	\$2,255,399	\$1,200,000
	Other	Income	\$0	0\$	0\$	0\$	0\$	0\$	°\$0	\$0	\$0	\$277,500	** ** ** ** ** ** ** ** ** ** ** ** **
	900	Loan	80	05	0\$	0\$	05	0\$	80	80	0\$	80	» Atta
Funding	General	Revenue	\$20,000	\$10,000	\$5,400	0\$	0\$	\$0	°\$0	\$0	\$0	\$994,820	90
Source of Funding	Waste	Mgmt	05	0\$	0\$	0\$	05	0\$	80	%	\$	\$0	05
	Reserve	Cont.	OS	0\$	0\$	0\$	0\$	\$10,033	0%	80	\$71,871	\$818,000	0\$
	Grant	Cont.	os	0\$	0\$	\$10,442	\$14,637	0\$	0\$	0\$	0\$	\$25,079	80
	Section	96	0\$	0\$	0\$	0\$	0\$	0\$	\$100,000	\$40,000	0\$	\$140,000	\$1,200,000
	Total	Revote	\$20,000	\$10,000	\$5,400	\$10,442	\$14,637	\$10,033	\$100,000	\$40,000	\$71,871	\$2,255,399	\$1,200,000
	Proposed	June	\$20,000	\$10,000	\$5,400	\$10,442	\$14,637	\$10,033	\$100,000	\$40,000	\$71,871	\$985,399	0\$
		March	os	0\$	0\$	0\$	0\$	0\$	90	\$0	0\$	\$1,270,000	000'005\$
	Council Approved	December	୍ଥର orting Documen	ts for the	S Ordinar	y Cound	S cil Meetir	ng held on 9 S	eptember 20	<u>ဒ</u> )14 - Pa(	ge 39	\$0	\$700,000
	M		0\$	\$0	\$0	\$0	\$0	0\$	\$0	\$0	0\$	20	0\$

			0	_	4 E	-	_		> %	_
	Comments		The continuation of upgrade works along Springs Road to urban pavement standard cannot proceed until the opening of the Camden Bypass Intersection. The intersection is required to allow for residents to use this traffic route whilst Springs Road is temporarily closed. Construction contract to be awarded November 2014 with works to be completed by May 2015.	The designs for Mount Annan Leisure Centre Stage 2 will be completed upon confirmation of the facility requirements and scope of works. Council has recently undertaken a recreational facilities study which will inform the design process and scope of works.	There are delays in the construction of a new roundabout at the Macarthur Road / Merino Drive intersection at Elderslie. The delays are primarily due to the design process, essential services relocation and the consultation process involving the Bobbie Vale Reserve Masterplan.	Preliminary investigation and design works for the proposed overhead pedestrian bridge have been reprioritised and funding is not required in 2013/14. These investigation and design works will be completed in 2014/15.	There have been delays in delivering this project due to required traffic analysis and preparation of concept designs for the intersection. Funds will not be required until 2014/15, Funds to be carried over into construction phase of project.	Council officers are currently determining the scope and requirements for this new park (including community consultation). Consultant to be engaged in late July 2014. The total funding for this project is \$700,000 and is allocated over the next two financial years.	The formal opening of the newly constructed Little Sandy Bridge was held in April 2014. Additional minor costs have been committed against the project for re-vegetation establishment maintenance and Aboriginal Artwork in consultation with local aboriginal Community Funds required to be revoted to 2014/13 ORB D099	The balance of fundamentalisms are secured to be
_	Expected	Completion	May-15	Jun-15	Jun-15	Jun-15	Dec-14	Jun-15	Nov-14	
	Total		\$1,762,939	\$550,000	\$392,960	\$100,000	\$94,600	\$63,800	\$10,000	
	Other	Income	0\$	0\$	0\$	0\$	0\$	0\$	Attachm	
	900	Loan	0\$	0\$	S,	05	S,	80	Atta	
unding	General	Revenue	0\$	0\$	0\$	0\$	0\$	0\$	\$	
Source of Euroline	Waste	Mgmt	95	0\$	8,	05	oş.	05	8	
	Reserve	Cont.	05	0\$	05	0%	\$	0\$	\$10,000	
	Grant	Cont.	os	0\$	os	0\$	0\$	0\$	0%	
	Section	94	\$1,762,939	\$550,000	\$392,960	\$100,000	\$94,600	\$63,800	0\$	
	Total	Revote	\$1,762,939	\$550,000	\$392,960	\$100,000	\$94,600	\$63,800	\$10,000	
	Proposed	June	\$12,939	0\$	\$72,960	0\$	\$29,600	\$13,800	\$10,000	
		March	\$1,250,000	\$200,000	\$120,000	\$100,000	\$65,000	\$50,000	St.	
	ouncil Approved	December	orting Documents fo	or the Ordinary	Council Meeting h	eld on 9 Septe	9 mber 2014 - Pa	ge 41	8	
		,	0\$	0\$	0\$	0\$	0\$	0\$	0\$	

## Attachment 1

	Comments		The construction of the Narellan Family and Children's Centre was completed with the official opening in January 2014. Additional works for an outdoor play area for Family Day Care is planned with the funds remaining required to be revoted to 2014/15.	There have been delays due to the investigation into sediment build up and determination of scope of works required. Funds are required to be revoted to 2014/15.	The majority of works at Liquidamber Reserve were completed in 2013/14. The balance of funds remaining are required to be revoted to allow for final topdressing of the field scheduled to occur in early Spring.	The balance of funds remaining are required to be revoted for minor maintenance and plumbing committed costs required to finalise the project in August 2014.	The balance of funds remaining is required to be revoted for streetlighting at the Sirius Ct intersection to complete the works. There have been delays due to Endeavour Energy certifying Level 3 designs.	The majority of works for the Elderslie Link Road construction were completed in 2013/14. There have been delays with the opening of the Bypass intersection expected in late August 2014.	The balance of funds remaining are required to be revoted to 2014/15. There have been delays associated with the installation of CT metering and estimates required for installation of floodlighting to the car parks adjacent to the field.	The balance of funds remaining are required to be revoted to 2014/15, Stormwater Drainage improvement works are scheduled for the end of the Netball Season.		
	Expected	Completion	Dec-14	Dec-14	Aug-14 6	Aug-14	Oct-14	Sep-14 6	Aug-14	Dec-14		
	Total		\$30,304	\$17,780	\$19,054	54,600	\$38,554	\$25,000	\$22,775	\$11,000	\$7,415,527	\$16,257,106
	Other	Income	0\$	0\$	0\$	0\$	0\$	0\$	\$0	0\$	\$0	\$327,500
	dog	Loan	\$	0\$	0\$	OS .	\$38,554	0\$	80	0\$	\$38,554	\$38,554
adjos	General	Revenue	\$	0\$	\$0	\$4,600	0\$	0\$	\$0	0\$	\$4,600	\$1,849,502
Source of Funding	Waste	Mgmt	\$	0\$	0\$	OS .	0\$	0\$	80	0\$	20	\$807,000
	Reserve	Cont.	SS.	\$17,780	\$19,054	0\$	0\$	0\$	05	\$11,000	\$2,115,401	\$3,757,727
	Grant	Cont.	0\$	0\$	0\$	0\$	0\$	0\$	o\$	0\$	\$21,111	\$671,362
	Section	96	\$30,304	0\$	0\$	0\$	0\$	\$25,000	\$22,775	0\$	\$5,235,861	\$8,805,461
_	Total	Revote	\$30,304	\$17,780	\$19,054	\$4,600	\$38,554	\$25,000	\$22,775	\$11,000	\$7,415,527	\$16,257,106
	Proposed	June	\$30,304	\$17,780	\$19,054	\$4,600	\$38,554	\$25,000	\$22,775	\$11,000	\$2,580,527	\$6,808,306
		March	0\$	05	0\$	0\$	0\$	05	05	0\$	\$2,685,000	\$6,488,800
	Council Approved	December	orting Docume	nts for the	S Ordinary Co	euncil Meet	ing held on 9	Septembe	r 2014 - Page	43	\$2,150,000	\$2,150,000
	ŏ		0\$	0\$	0\$	0\$	0\$	0\$	0\$	\$0	\$0	00

al structure for the reporting period ended 30 June 2014.

# EXPENDITURE REVOTES CARRIED FORWARD FROM THE 2013/14 BUDGET

Accompanies and descriptions		2011/12			2012/33			2013/14	
SOURCE OF FUNDS	Adopted Reactes	June Revote	Total Revote	Adopted	June Revote	Total Ravote	Adopted	June Revote	Total
Section 94 Contributions	\$1,440,510	\$633,808	\$2,074,318	\$7,009,245	\$835,220	57,844,465	\$6,264,600	\$2,540,861	\$8,805,461
External Grant Funding	\$620,405	\$933,095	\$1,553,500	\$634,902	\$106,433	\$741,335	\$455,000	\$216,362	\$671,362
Internal Reserves	\$412,881	\$756,981	\$1,169,862	5945,325	\$1,378,093	\$2,323,418	\$955,200	\$2,802,527	121,121,22
Waste Management	\$646,793	S	\$646,793	\$47,006	\$38,612	\$85,618	\$807,000	S	\$807,000
General Revenue	\$314,600	\$1,357,883	\$1,672,493	\$627,088	\$774,409	\$1,401,507	\$735,000	\$1,114,502	\$1,849,502
DOP Loan	\$5,000,000	(\$1,653,400)	\$3,346,600	8	5271,367	\$271,367	8	\$38,554	\$38,554
Other Sources	\$188,318	\$434,131	\$622,449	\$157,500	\$822,710	\$980,210	\$232,000	\$95,500	\$327,500
TOTAL - EXPENDITURE REVOTES	\$8,623,507	\$2,462,508	\$11,086,015	\$9,421,076	\$4,226,844	\$13,647,920	\$9,448,800	\$6,808,306	\$16,257,106

	Bernama		Confest talendo	Bounda	Disort	Tours Contro	Chambar	Gannal Ed	Consideration	Minter Conferen	Admin Building
. RESERVE REVOTE ANALYSIS	Cont	GIRD	Reserve	Reserve	Reserve	Reserve	Lovy	Stormwater	Reserve		Reserve
		Pentispud	Descriptions	Uncertified	Ferenceed	Pentitional	Pentricinal	Residence	Residend	Residence	Reseired
vel Review	\$12,000	S	SS	\$12,000	S	S	S	S	S	So	So
in GPT installation	000'00ES	\$	8	8	8.	8.	\$141,357	\$158,643	S	\$	8
Witchell St Roundsbout Design	\$145,200	8	8	\$145,200	8	8	8	8	8	S	\$0
Columbarium & Rose Garden	\$40,000	53.	53.	\$40,000	53.	53.	S	S	S	SS	8
ace, Infrastructure Works	\$394,500	8	St	St	\$394,500	S	S	S	S	80	80
ace, Parlis Maintenance	\$243,500	8	8	8	\$243,500	8	S	8	S	S	\$0
tre Review	250,000	3.	8	8	я	\$50,000	a	я	a	95	8
fi	\$10,88	8	8	\$10,02	8	8	S	8	S	\$	\$0
n Financial Plan Product	\$25,000	8	8	\$25,000	8.	St	S	S	S	8	8
Iver Recreation Feasibility	\$20,000	8	\$20,000	3	31	S	S	S	S	\$0	80
oping Studies	\$54,826	\$	\$	\$29,336	8.	8.	S	\$25,500	S	\$	8
nting Installations	\$35,923	8	95	\$15,921	8	8	S	8	S	\$0	\$0
orks Design Allocation	\$61,299	53.	\$	\$61,299	8.	8.	S	S	S	\$	8
vainage Evaluation	\$17,200	8	8	35	3	S	\$17,200	S	S	\$0	90
V Sign	\$40,000	55	55.	\$40,000	53.	5.	S	S	S	\$0	\$0
own Centre Traffic Studies	55,400	3,	3.	3.	St.	\$5,400	S	a	a	\$0	\$0
rings Plan Initiatives	511,467	8	8	8	8	8	8	8	8	\$11,467	\$0
adnick Reserve	215,000	\$15,000	8	8	8.	3.	S	S	S	\$	0\$
pot Environment Improvements	\$35,000	S	80	\$35,000	S	S	S	S	S	80	80
Plant & Chemical Controllers	\$13,746	\$13,746	\$	8	8.	8.	S	S	S	\$	8
Reserve Redevelopment	534,350	8	9,	\$23,350	St.	St.	S	S	\$11,000	80	\$0
n Road Stabilisation	510,083	53.	8	\$10,083	8.	8.	8	S	S	\$	\$0
newal	571,871	\$71,871	37.	8.	31.	St.	St	S	S	905	05
Iministration Building	\$2,057,567	53.	53.	53.	53.	53.	S	S	S	SS	\$2,057,567
dy Bridge	810,000	53.	53.	\$10,000	8.	8.	S	St	S	St.	8
Valnage Channel Improvements	\$17,780	8	8	8	8	8	\$17,780	8	S	\$	\$0
per Reserve Sportsfield	\$19,064	\$19,054	55	55.	53.	5%	8	S.	S	05	93
Vetball Pavement	\$11,000	\$0	\$0	\$11,000	80	8	S	S	S	\$0	\$0
VTERNAL RESERVE REVOTES	\$3,757,727	\$119,671	\$20,000	\$484,142	\$638,000	\$55,400	\$176,337	\$184,143	\$11,000	\$11,467	\$2,057,567

